AMHERST COUNTY, VIRGINIA

AMHERST COUNTY COMPREHENSIVE PLAN



2007-2027

AMHERST COUNTY COMPREHENSIVE PLAN 2007-2027

ADOPTED BY:

AMHERST COUNTY BOARD OF SUPERVISORS
JUNE 21, 2007

AMHERST COUNTY PLANNING COMMISSION MAY 3, 2007

UPDATED BY:

AMHERST COUNTY BOARD OF SUPERVISORS MAY 21, 2013

AMHERST COUNTY PLANNING COMMISSION MAY 21, 2013

UPDATED BY:

AMHERST COUNTY BOARD OF SUPERVISORS NOVEMBER 21, 2017

AMHERST COUNTY PLANNING COMMISSION NOVEMBER 16, 2017

PREPARED BY: AMHERST COUNTY PLANNING DEPARTMENT

<u>CHAPTER I: INTRODUCTION</u>	5
Purpose	5
Community Involvement	
Authority to Plan	
Planning Horizon	
CHAPTER II: PROCESS	9
Identification of Success Factors	9
Community Participation	
Plan Development and Adoption	
CHAPTER III: DEVELOPMENT AND GROWTH TRENDS	12
Cost of Providing Services	12.
Population	
Population Trends	
Population Density	
Population Age	
Population Projections by Age	
Population Racial Makeup	
Impact on Development	
Employment and Employers	
Unemployment Trends	
Average Income	30
Household Income	30
County Income Comparison	31
Income and Poverty Status	
Household Type	35
Housing – Year Built	
Housing Size and Facilities	38
Housing Occupancy	39
Housing Types	
Housing Value and Cost	44
CHAPTER IV: COMMUNITY FACILITIES	47
Introduction	47
Public Water and Wastewater	
Amherst County's Watershed Protection Program	
Solid Waste Management	
Transportation	61
Public Education	
Public Library Services	
Parks and Recreation	

Amherst County Comprehensive Plan

Law Enforcement	
Public Safety	122
Housing	126
Social Services and Health Care	128
Economic Development	129
Information Technology and Broadband Services	138
Cultural Resources and Community Aesthetics	139
·	
CHAPTER V: ANTICIPATED GROWTH TRENDS	143
Route 29 Bypass Interchange	143
29 Corridor	144
Old Madison Heights	144
River Parks and hiking/biking trails	145
Land and Environmental Protection	
Designated Growth Area	146
CHAPTER VI: LAND USE	147
Introduction	147
Existing Land Use	147
Blue Ridge Parkway	150
Amherst County Natural Heritage Resources	152
Environment	165
Agricultural/Open Space Preservation	166
Future Land Use	175
CHAPTER VII: URBAN DEVELOPMENT AREAS:	
BACK TO THE FUTURE	188
LIST OF TABLES	
Table 1: Virginia and Amherst County Population Growth and Percent Change	
Table 2: Population 1950-2010 Census - Virginia and Amherst County	
Table 3: Amherst County Population Growth and Distribution	
Table 4: 2010 Population Densities by Census Tract	19
Table 5: Amherst County Population Distribution	21
Table 6: Amherst County Population Projections	
Table 7: Amherst County Racial and Hispanic Origin Distribution	23
Table 8: Employment by Sector	25
Table 9: Commuting Patterns	
Table 10: Amherst County Employment	
Table 11: Unemployment Rates	
Table 12: Amherst County 2015 Household Income by Census Tract	30
Table 13: Relative Personal Income to Amherst County	
Table 14: Amherst County Population Living in Poverty	33

Table 15: Amnerst County 2010 Poverty Distribution by Census Tract	33
Table 16: Amherst County Percent Change in Distribution of Households	36
Table 17: 2010 Number of Households per Census Tract by Type	37
Table 18: Amherst County Distribution of Occupied Housing Units	38
Table 19: 2010 Amherst County Occupied Housing Units Lacking Plumbing	
Table 20: 2000 and 2010 Housing Occupancy by Census Tract and County	
Table 21: Distribution of Housing Units by Type	
Table 22: 2010 Amherst County Housing Values by Census Tract	
Table 23: 2010 Amherst County Contract Rent Distribution by Census Tract	
Table 24: Amherst County Residential Building Permits Issued by Unit Type	
Table 25: Miles of Roadway by Functional Class	
Table 26: Five-Year Crash History by Injury Type	
Table 27: Five-Year Crash History by Collision Type	
Table 28: Average Annual Daily Traffic	
Table 29: Awerage Amuai Dany Trantc Table 29: Amherst County Bridge Ratings	
Table 30: Amherst County Dridge Ratings	
Table 31: Transportation Road and Intersection Improvements	
•	
Table 32: Constrained Transportation Improvement Projects	
Table 33: Transportation Vision Plan Projects	
Table 34: Amherst County Natural Heritage Resources	
Table 36: Amherst County Conservation Sites	
Table 36: UDA – Land Use Type	192
FIGURES	
Figure 1: Amherst County Census Tracts and Neighboring Counties	14
Figure 2: Virginia and Amherst County Accumulated Percent Population Grow	
Figure 3: Percent Population Growth from 1990 to 2010	
Figure 4: 2010 Population Densities	
Figure 5: Employment by Sector	
Figure 6: Percent of County Population Living Below Poverty by Census Tract.	
Figure 7: 2010 Percent Vacant Housing Units per Census Tract	
Figure 8: Average Annual Daily Traffic for U.S. 29 Business	
Figure 9: Average Annual Daily Traffic for U.S. 29 Bypass	
Figure 10: Daily Vehicle Miles Traveled	
Figure 11: The Transect	
Figure 12: Land Use Type Illustration.	
rigure 12. Euro ese Type mustration	173
MAPS	
Map 1: Amherst County (Jurisdictional Boundary, Roads, Streams)	8
Map 2: Watersheds	
Map 3: Designated Growth Area – Public Water and Sewer	
Map 4: Existing and Proposed Solid Waste Facilities	
Map 5: Amherst County Statewide Mobility System	
Map 6: 2016 Average Annual Daily Traffic	
Man 6. 7006 Average Annual Daily Traffic	

Amherst County Comprehensive Plan

Map 7: Corridors of Statewide Significance	69
Map 8: 2017 Functional Classification of Roadways	75
Map 9: Amherst County Crash Locations by Rating	76
Map 10: Amherst County 2012-2016 Injury and Fatal Crashes	78
Map 11: Current (2016) and Future (2045) Levels of Service	90
Map 12: Six Year Improvement Plan Projects	95
Map 13: Constrained Transportation Improvement Projects	96
Map 14: Transportation Vision Plan Projects	98
Map 15: Transportation	99
Map 16: Public School and Library Facilities	107
Map 17: Parks and Recreation Facilities	117
Map 18: Police/Fire Facilities	
Map 19: Location of Industrial Parks	130
Map 20: Existing Land Use	149
Map 21: Natural Heritage Conservation Sites	164
Map 22: Future Land Use	180

CHAPTER I - INTRODUCTION

Purpose

This document is the Comprehensive Plan for Amherst County, Virginia. As the master plan for governing the County, it is a guide for critical land use decisions that will determine growth and development within the County. It is also available to the private sector for decision-making and investment. The management objectives of the plan are intended to accomplish a coordinated, adjusted, and harmonious development of the community in accordance with the values and aspirations of Amherst County's citizens. It was prepared and adopted as an update to the County's current comprehensive plan. The 2007 plan was written under the direction and guidance of the Amherst County Planning Commission and a Citizens Advisory Committee appointed by the Board of Supervisors. It is an official public document adopted by the Amherst County Board of Supervisors on June 21, 2007. An update of the plan was adopted by the Amherst County Board of Supervisors on May 21, 2013.

Community Involvement

Community involvement was one of the guiding principles that governed the preparation of this plan. Many citizens contributed to its development. A citizens planning academy, stakeholder interviews, community meetings, solicitation of written citizen comments, a citizen advisory committee, citizen task forces, planning commission work sessions, and public hearings were techniques used to effectively engage Amherst County citizens in the development of this important document.

Authority to Plan

All localities in Virginia are required to adopt comprehensive plans pursuant to Sections 15.2-2223 through 15.2-2232 of the Code of Virginia, 1950. This plan was prepared in accordance with these provisions.

By law, the Amherst County Planning Commission is charged with the responsibility of preparing and recommending a comprehensive plan to the Amherst County Board of Supervisors for adoption and updating this plan approximately every five years. In the preparation of a comprehensive plan, the Commission is required to conduct surveys and studies of the existing conditions and trends of growth, and of the probable future requirements of County citizens. The Board of Supervisors has the legal responsibility to adopt a plan that covers all territory within the unincorporated areas of the County.

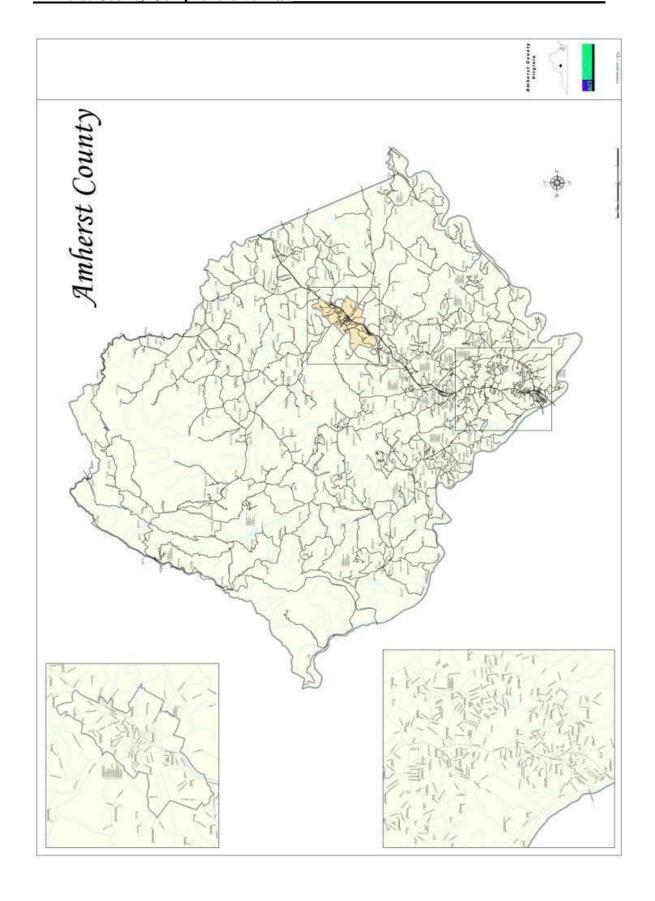
A comprehensive plan, by law, is general in nature. It serves, first and foremost, as a guide to future zoning and economic development priorities. It also must designate the approximate location, character, and extent of public park, school, road, and utility features and may indicate where existing public lands or facilities are proposed to be extended, removed, relocated, vacated, narrowed, abandoned, or changed in use.

A plan, with accompanying maps, charts, and descriptive matter, may include, but need not be limited to:

- The designation of areas for various types of public and private development and use, such as different kinds of residential, business, industrial, agricultural, mineral resources, conservation, recreation, public service, flood plain and drainage, and other areas;
- The designation of a system of transportation facilities such as streets, roads, highways, parkways, railways, bridges, viaducts, waterways, airports, ports, terminals, and other like facilities;
- The designation of a system of community service facilities such as parks, forests, schools, playgrounds, public buildings and institutions, hospitals, community centers, waterworks, sewage disposal or waste disposal areas, and the like;
- The designation of historical areas and areas for urban renewal or other treatment;
- The designation of areas for the implementation of reasonable surface water and ground water protection measures above those required by state law;
- An official map, as well as guidance for the development of a capital improvement program, a subdivision ordinance, a zoning ordinance and zoning district maps, mineral resource district maps, and agricultural and forest district maps, where applicable;
- The location of existing or proposed recycling centers;
- The designation of areas for the implementation of measures to promote the
 construction and maintenance of affordable housing, sufficient to meet the current
 and future needs of residents of all levels of income in the County while
 considering the current and future needs of the planning district within which the
 County is situated; and
- The designation of Urban Development Areas (UDAs) which are sufficient to accommodate projected residential and commercial growth in a locality for a period of at least 10-years but not more than 20-years. Such an area must incorporate Traditional Neighborhood Design (TND) principles, which may encourage and foster: (i) pedestrian-friendly road design, (ii) interconnection of new local streets with existing local streets and roads, (iii) connectivity of road and pedestrian networks, (iv) preservation of natural areas, (v) mixed-use neighborhoods, including mixed housing types, with affordable housing to meet the projected family income distributions of future residential growth, (vi) reduction of front and side yard building setbacks, and (vii) reduction of subdivision street widths and turning radii at subdivision street intersections.

Planning Horizon

Typical planning horizons for comprehensive plans range from approximately 20 to 50 years with 20 years being the most common. This plan contemplates growth and development for the next twenty to twenty-five years. Projections for population contemplate growth up to 2035. By law, this comprehensive plan must be reviewed by the Amherst County Planning Commission at least once every five years. Each review will serve as the basis to evaluate the continued appropriateness of the plan's goals, objectives, and policies.



CHAPTER II - PROCESS

Identification of Success Factors

In the autumn of 2003, a work session was held to "kick-off" the plan update process. At

this work session, the Amherst County Planning Commission, Board of Supervisors, and key County staff began the formal comprehensive plan update process by identifying a number of factors



and conditions key to a successful planning process and a successful plan.

The participants in this work session identified the following factors as being key to a successful plan update process. In summary, they stated there must be:

- Good communication with the citizens;
- Good public participation;
- Good public education on community planning and the planning process;
- Strong leadership;
- Citizen buy-in;
- Clearly defined growth patterns identified;
- A strong consensus on plan policies;
- Clear direction for zoning amendments;
- Well defined goals and objectives; and
- Accountability measures.

In addition, they stated that the plan must be responsive to public needs, provide for flexibility, and be easy to read and understand.

Community Participation

Many techniques were used to ensure that Amherst County citizens were knowledgeable of the plan update initiative and had the opportunity to contribute ideas throughout the process.

A Citizen's Advisory Committee (CAC) was appointed by the County to oversee the plan update process. Comprised of approximately 25 citizens, including representatives of the Planning Commission and Board of Supervisors, the CAC played a vital role in defining community issues; approving meeting formats and agendas; reviewing information; and developing the plan's goals, objectives, and strategies. They also reviewed and offered comments on successive drafts of this plan.

Early in the planning process, approximately 45 County citizens participated in an Amherst County *Citizens Planning Academy*. The academy, held over a six-week period at Sweet Briar College, was an opportunity for participants to learn the tools and

techniques of community planning in Virginia. In addition, the academy allowed participants to discuss local planning issues and participate in exercises that were designed to encourage thought about the County's future.

In August 2004, stakeholder interviews were held with approximately 20 civic and community leaders. Interviewees were asked their general impressions of the County, their opinions on short and long-term community issues, and their views on community strengths and weaknesses. The consultant team used the information gained from these interviews to better understand Amherst County and to design a community meeting format and agenda that was relevant to Amherst County. In general, the interviews identified recurrent themes - common topics discussed by the interviewees. These themes were one source of data used by the staff, the CAC, and the Planning Commission in the development of the plan's goals, objectives, and strategies.

Broader community involvement was obtained through a series of six community-wide workshops held in September 2004. To obtain geographic dispersion, these workshops were held in six of the County's elementary schools. Each workshop began with participants having the opportunity to review and discuss Amherst County demographic information. Participants were asked to offer their ideas on the County's strengths and weaknesses, opportunities the County should pursue, and perspectives on threats to the County's quality of life.

The majority of each workshop was devoted to small group discussions on a broad range of community issues. Participants undertook a community SWOT analysis, identifying County Strengths, Weaknesses, Opportunities, and Threats. Participants also engaged in a Change Analysis exercise, offering their ideas on what aspects of the County should stay the same and which should change. Significant commonality of ideas and opinions emerged from the small group discussions. In addition, many of the comments expressed at the community meetings paralleled those expressed in the stakeholder interviews. The Planning Commission and CAC reviewed a summary of the six workshops and considered the citizens' comments in the development of this plan.

The CAC held a series of work sessions in late 2004, through 2006. These work sessions were open to the public. The CAC used the work sessions to discuss the content and direction of the new plan. Ideas for the plan emerged from many sources, including the demographic analysis, citizen comments, CAC and Planning Commission discussions and Amherst County staff perspectives. During this same time period, seven subject specific task forces were appointed and convened. These task forces¹ comprised of CAC members and other interested Amherst County citizens, developed the goals, objectives, and strategies contained in this plan.

¹ Comprehensive Plan task force committee sections: Transportation, Environment, Land Use, Economic Development, Housing, Community Facilities and Services, Cultural Resources and Community Aesthetics.

Plan Development and Adoption

In early 2006, a rough draft of the plan was made available to the general public, and all citizens who had contributed to the plan's development were contacted and given the opportunity to comment on the plan. All citizen comments on the draft plan were reviewed by the CAC and Planning Commission. The CAC concluded their work sessions in August 2006. The Planning Commission commenced weekly meetings to review and modify the plan in beginning in September. Much of their work was influenced by discussions with county and state officials after the aforesaid officials had an opportunity to review the draft plan.

A Planning Commission public hearing on the plan was held on March 27, 2007 and the Planning Commission recommended approval of the plan to the Board of Supervisors on May 3, 2007. The Board of Supervisors held a public hearing on June 11, 2007 and thereafter adopted this plan.

Per § 15.2-2230 of the Code of Virginia, the Comprehensive Plan must be reviewed and updated every five years. The process to update the plan began in 2012. The Amherst County Planning Department updated the plan based on comments from County departments and the Planning Commission. Census figures in the plan were also updated from the most recent Census. A meeting was held by the Planning Department on March 12, 2013, to update and answer questions from the public concerning the updated plan. The Planning Commission and Board of Supervisors held a joint public hearing and thereafter adopted the updated plan on May 21, 2013.

CHAPTER III – DEVELOPMENT AND GROWTH TRENDS

Cost of Providing Services

Growth in a community is generally perceived as a positive and even necessary occurrence. Growth in employment, income, and tax base are considered to be indicators of a good place to live. From a public service and facility perspective population growth means an increase in demand for schools, roads, law enforcement, recreational opportunities, and the staffing to operate and maintain them all. These services and facilities are largely paid for by taxes generated by real estate values. Communities must balance their demand for services (and consequent costs) with the income (taxes) that are generated primarily by the property tax; therefore it becomes important to understand the relationship that exists, with a given type of land use, between the services needed by that given land use and the taxes generated by it. The question becomes "does the use pay for itself?" For example; on the surface a new subdivision may be considered a positive thing since it is a component of a growing community. Raw unimproved land generates a taxable value of x. The same land with new homes on it generates a taxable value of x plus the added value of all the lots, the roads, the utilities and the houses that were constructed. The taxable value of the original property could be from three to ten times higher after being developed. If, however, the additional taxes do not meet the associated costs required by the new residents, such as the need for more teachers, classrooms, police, fire protection, road maintenance, soccer fields, etc., then the new growth has placed a strain on the public sectors ability to maintain the quality of life in that community.

In 2004, a "Cost of Land Use Study" was performed for Amherst County by Tischler and Associates. The study clearly showed the relationship between land use and provision of public services. Open space/agricultural lands, most business properties, and industrial developments proved to be paying more in taxes than the demand they created for services. Some business properties and most residential developments did not pay their equivalent costs. It should be noted that these results reflected the allocation of capital expenses for schools, which totaled ninety percent of capital expenditures in the study. When the costs of indebtedness for schools were removed from consideration, all classifications of land use generated positive returns. This study is referenced as an associated document and considered part of the plan.

The results of the aforementioned study are repeated in many communities throughout the United States. For example, in a study of the fiscal impacts of major land uses in Culpeper County, Virginia, it was found that "for every dollar of revenue collected from residential land, \$1.25 is spent on county services; for every dollar collected from industrial/commercial land, 19 cents is spent on services; similarly, for every dollar collected from farm/forest/open space, 19 cents is spent on services." According to the study, farm/forest/open space in Amherst County generates revenues of \$1.9 million and expenditures of \$350,000. Even with the deferral for current-use taxation,

farm/forest/open space land provides a net tax benefit to the County.² Studies such as this were considered when developing the future land use map.

In consideration of these anticipated costs, this plan recommends that realistic estimates be made of each new proposed development, in order to evaluate the cost impact of maintaining desired County Levels of Services (LOS) in such areas as public schools, public water and sewer, transportation, fire and rescue, etc. It is recommended that proffers be encouraged to help defray these anticipated costs. County planners should establish the desired LOS to facilitate this process. This plan offers basic LOS factors for schools, public water service, and transportation routes in chapter IV.

The remainder of this chapter contains information and discussions on population, income, housing, employment, the economy, and education. An understanding of a community's demographic characteristics – its past trends, current conditions and future projections – can be a vital component of community planning. An analysis of these data helps a community identify emerging community issues and allows a community to respond proactively to these emerging trends.

-

² Vance and Larson, 1988. *Rural By Design*, Randall Arendt

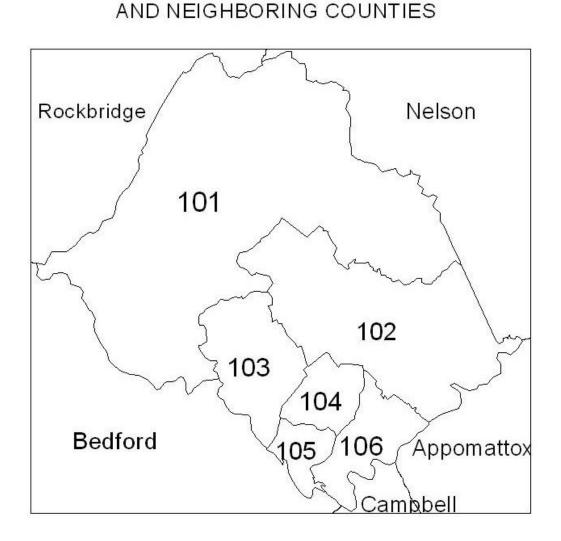
Population

Geographic Definition

For analysis purposes, Amherst County's demographics were evaluated based on six Census tract divisions (see Figure 1). The northern part of the County contains Census tract 101 and a small portion of Census tract 102. The southern part of the County includes Census tracts 102, 103, 104, 105, and 106. In the 2010 Census, tract 104 consisted of Census tracts 104.01 and 104.02 and tract 105 consisted of Census tracts 105.02, 105.03 and 105.04. Census tract 102 contains the town of Amherst. Neighboring communities include Appomattox, Bedford, Campbell, Nelson, and Rockbridge Counties, and the City of Lynchburg.

Figure 1

AMHERST COUNTY CENSUS TRACTS



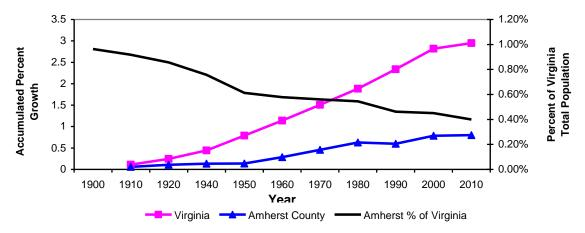
Population Trends

In 1790 the population of Amherst County was 13,703; the state, 691,737. Ninety years later, in 1880, the population of both places had increased to 18,709 and 1,512,565 respectively. That represented a 36.5 percent increase for Amherst and a 118.7 percent increase for the state. Between 1880 and 1950 Amherst increased to 20,332 or by 8.7 percent. The state grew to 3,318,680 or 119.4 percent. The next thirty years represented the most significant continuous period of growth for Amherst. In 1980 the County population had risen by 43.2 percent to 29,122. Statewide the numbers increased by 61.1 percent to 5,346,797. Since 1980 the Census Bureau indicates that Amherst lost a few hundred persons by 1990 but rebounded in the 2000 count to 31,895. The 2010 census put our population at 32,353. Comparatively, the state's 2000 census was 7,078,515 and the latest 2010 census showed that the state's population had grown to 8,001,024. Table 1 and Figure 2 further demonstrate the County's growth relative to the state's growth.

TABLE 1: VIRGINIA AND AMHERST COUNTY POPULATION GROWTH AND PERCENT CHANGE, 1900-2010							
	Virgii	nia	Amherst County				
Census Year	Total Population	Percent Change	Total Population	Percent Change	Percent of Virginia Population		
1900	1,854,184		17,864		0.96%		
1910	2,061,612	11.19%	18,932	5.98%	0.92%		
1920	2,309,187	12.01%	19,771	4.43%	0.86%		
1930	2,421,851	4.88%	19,020	-3.80%	0.79%		
1940	2,677,773	10.57%	20,273	6.59%	0.76%		
1950	3,318,680	23.93%	20,332	0.29%	0.61%		
1960	3,966,949	19.53%	22,953	12.89%	0.58%		
1970	4,651,448	17.26%	26,072	13.59%	0.56%		
1980	5,346,797	14.95%	29,122	11.70%	0.54%		
1990	6,187,358	15.72%	28,578	-1.87%	0.46%		
2000	7,078,515	14.40%	31,894	11.60%	0.45%		
2010	8,001,024	13.00%	32,353	1.40%	0.40%		

Note: These figures are the published decennial census counts and are not adjusted for census count revisions, boundary adjustments, or other changes. Source: U.S. Census, Weldon Cooper Center

FIGURE 2: VIRGINIA AND AMHERST COUNTY ACCUMULATED PERCENT POPULATION GROWTH AND PERCENT OF VIRGINIA POPULATION FROM 1900 TO 2010



To demonstrate roughly how Amherst compares with the parts of the state that are not overly influenced by the Washington, DC, area, the following analysis is provided. After excluding the DC Metro population from state totals (the DC Metro area is defined here as Arlington, Fairfax, Fauquier, King George, Loudoun, Prince William, Spotsylvania and Stafford Counties, plus the cities within their borders*), the County growth becomes comparable to the balance of the state, as shown in Table 2.

TABLE 2: POPULATION 1950-2010 CENSUS								
	VIRGINIA (EXC DC METRO) & AMHERST COUNTY							
(NUM	IBERS IN THOUSA	NDS, PCT CHANGE	FROM PRIOR CEN	NSUS)				
CENSUS	VIRGINIA	PCT CHNG	AMHERST	PCT. CHNG				
YEAR	EXC NO. VA							
1950	2,979.1		20.3					
1960	3,352.6	12.5%	23.0	13.3%				
1970	3,712.6	10.7%	26.1	13.5%				
1980	4,241.1	14.2%	29.1	11.5%				
1990	4,721.0	11.3%	28.6	-1.7%				
2000	4,962.3	5.1%	31.9	11.6%				
2010	5,405.9	8.9%	32.3	1.2%				

Source: Weldon Cooper Center

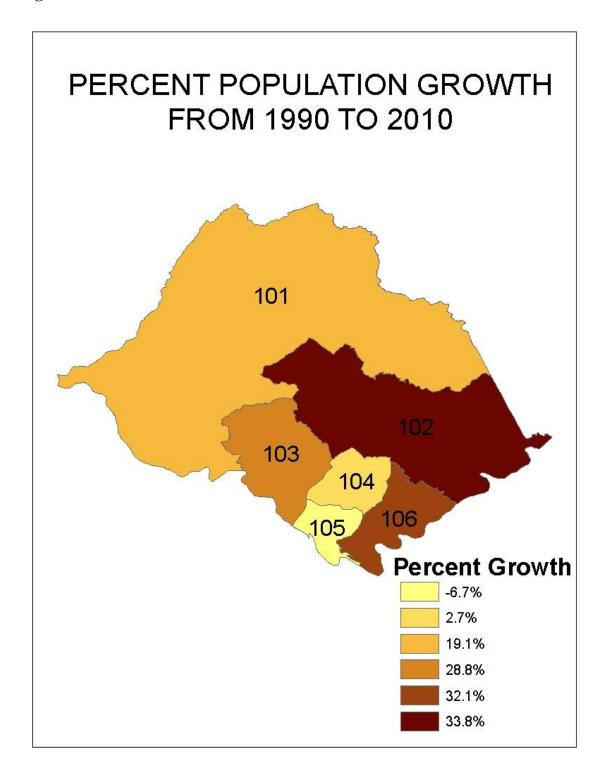
^{*}Prior to the 2010 census, the northern Virginia/DC Metro area was defined as being Arlington, Fairfax, Loudoun and Prince William Counties, plus the cities within their borders.

Generally, areas closer to Lynchburg and the Town of Amherst have experienced the greatest amount of growth between 1990 and 2010. A notable exception is Census tract 105, roughly corresponding to the western part of Madison Heights and extending westward for some distance. However, generally, from 1990 to 2000, the south-eastern portion of the County experienced higher rates of growth than the north (see Table 3 and Figure 3). From 2000 to 2010, the more rural north-central and south-eastern portions of the County experienced higher rates of population growth, altering a historic trend of higher population growth in the immediate Madison Heights area. This trend is made even more evident as, for the first time, Census tract 102 is now more populous than Census tract 105 (which was predicted by the 2007 Comprehensive Plan). Overall, Census tracts 102 and 106 experienced the greatest amount of growth during the twenty year monitoring period.

	TABLE 3: AMHERST COUNTY POPULATION GROWTH AND DISTRIBUTION BY CENSUS TRACT FROM 1990 TO 2010									
	1	1990	2	000	20	010	D			
Census Tract	Population	Percent of Population	Population	Percent of Population	Population	Percent of Population	Percent Growth			
101	4,439	16%	5,064	16%	5,288	16%	19.1%			
102	5,408	19%	7,135	22%	7,238	22%	33.8%			
103	2,699	9%	3,336	10%	3,477	11%	28.8%			
104	6,238	22%	6,287	20%	6,408	20%	2.7%			
105	7,707	27%	7,253	23%	7,184	22%	-6.7%			
106	2,087	7%	2,819	9%	2,758	9%	32.1%			
Total	28,578	100%	31,894	100%	32,353	100%	13.2%			

Note: Census Tract 104 consists of Census Tracts 104.01 and 104.02. Census Tract 105 consists of Census Tracts 105.02, 105.03, and 105.04.

Figure 3



Population Density

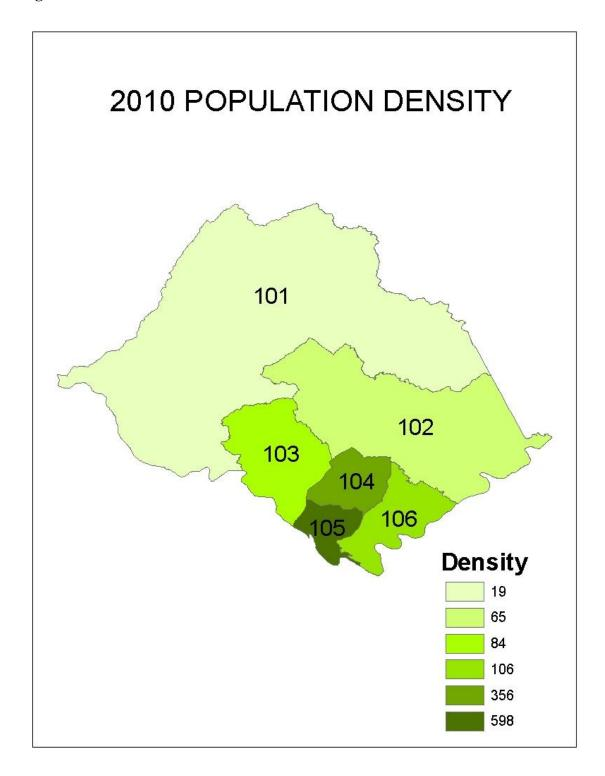
The overall County population density is 68 people per square mile (see Table 4). Population densities are highest in the southern portions of the County (see Figure 4). The northern Census tract 101 has the smallest population and greatest area with a density of 19 people per square mile. The greatest population density is in Census tract 105 with 598 people per square mile followed by Census tract 104 with 356 people per square mile.

Table 4: 2010 POPULATION DENSITIES BY CENSUS TRACT							
		Census Tract					
	101	102	103	104	105	106	County
Total population	5,288	7,238	3,477	6,408	7,184	2,758	32,353
Square Miles	267	111	41	18	12	26	474
Population per Square Mile	19	65	84	356	598	106	68

Note: Census Tract 104 consists of Census Tracts 104.01 and 104.02. Census Tract 105 consists of Census Tracts 105.02, 105.03, and 105.04.

Source: U.S. Bureau of the Census

Figure 4



Population Age

The population of all County age cohorts increased from 1990 to 2010 with the exception of the population age cohort 25 to 44 years old (see Table 5). A slight decline in population occurred for this age group. Overall, Amherst County's population that is younger than 24 years old has increased at a rate much lower than the population above 44 years old. This reflects a general trend toward an older median age. The mean age in Amherst between the last three census counts has increased from 35 to 42.

TABLE 5: AMHERST COUNTY POPULATION DISTRIBUTION AND CHANGE FROM 1990 TO 2010 BY AGE									
Age Cohort	19	990	2	2000		2010			
	Total Population	Percent of Population	Total Population	Percent of Population	Total Population	Percent of Population	Percent Change		
Under 15 years	5,480*	19%	6,123	19%	5,581	17%	1.8%		
15 to 24 years	4,394*	15%	4,478	14%	4,629	15%	5.3%		
25 to 44 years	8,935	31%	8,867	28%	7,262	22%	-18.7%		
45 to 54 years	3,421	12%	4,571	14%	5,081	16%	48.5%		
55 to 64 years	2,819	10%	3,481	11%	4,470	14%	58.5%		
65 to 74 years	2,119	7%	2,566	8%	3,034	9%	43.1%		
75 to 84 years	1,114	4%	1,406	4%	1,702	5%	52.7%		
85 years and over	296	1%	402	1%	594	2%	100.6%		
Total population	28,578	100%	31,894	100%	32,353	100%	13.2%		

^{*} Population estimated from Census group data

Source: U.S. Bureau of the Census; Virginia Employment Commission, Amherst County Community Profile

Population Projections by Age

Virginia Employment Commission estimates that the County's population will increase approximately 3.1 percent every ten years from 2010 to 2040 (see Table 6). This projection indicates that the age cohort 75 years old and above will have the greatest growth (96.2 percent) over the thirty-year period. In 2010, the population within the age cohort 45 to 59 years old was greater than any other age cohort of the County population (22.9 percent). In 2020, the 60 to 74 year old cohort is projected to show the largest percentage increase in population from 2010. Overall, the age cohorts 15 to 29 and 45 to 59 are projected to only increase slightly or decline over the thirty-year period. The projections indicate that if the current growth trends continue, the population of Amherst

County will mostly be growing in the 60 years old and above cohorts in the next thirty years. The implications of long term growth in the under 15 age cohort should be considered relative to our public schools and preschool child care.

	TABLE 6: AMHERST COUNTY POPULATION PROJECTIONS: 2010 TO 2040								
	Age (Years)	Under 15	15 to 29	30 to 44	45 to 59	60 to 74	75 and Above	Total	
2010	Population	5,581	6,238	5,653	7,417	5,168	2,296	32,353	
20	% Pop	17.3%	19.3%	17.5%	22.9%	16.0%	7.1%	100.0%	
	Projections	5,514	6,177	5,537	6,690	6,616	2,817	33,351	
2020	% Pop	16.5%	18.5%	16.6%	20.1%	19.8%	8.4%	100.0%	
2	% Change from 2010	-1.2%	-1.0%	-2.1%	-9.8%	28.0%	22.7%	3.1%	
	Projections	5,633	6,193	6,192	5,723	6,930	3,711	34,382	
2030	% Pop	16.4%	18.0%	18.0%	16.6%	20.2%	10.8%	100.0%	
2	% Change from 2010	0.9%	-0.7%	9.5%	-22.8%	34.1%	61.6%	6.3%	
	Projections	5,873	6,356	6,277	6,476	5,854	4,504	35,340	
2040	% Pop	16.6%	18.0%	17.8%	18.3%	16.6%	12.7%	100.0%	
20	% Change from 2010	5.2%	1.9%	11.0%	-12.7%	13.3%	96.2%	9.2%	

Source: Virginia Employment Commission, Amherst County Community Profile

Population Racial Makeup

Overall, the racial makeup of Amherst County is slowly becoming more diverse and multiracial. The racial distribution of the County has changed from 2000 to 2010 with the white and black percentage of the total population decreasing 1.1 percent and 3.3 percent respectively (see Table 7). As in 2000, the most interesting changes occurred in other race categories. The American Indian, Eskimo, or Aleut population continued to steadily rise, increasing by 14.2 percent during the ten year period. Asians or Pacific Islanders increased by 34.4 percent. The Hispanic population more than doubled and increased by 104.2 percent. The Census Bureau introduced for the first time in 2000 the ability for respondents to choose more than one race. For comparison purposes, multiracial respondents were included only within the other race category. With this in mind, the number of individuals who identified themselves as being within the other race category increased by 56.3 percent.

TABLE 7: AMHERST COUNTY RACIAL AND HISPANIC ORIGIN DISTRIBUTION AND PERCENT CHANGE FROM 2000 AND 2010								
	20	000	20	2010				
RACE	Population	Percent of Population	Population	Percent of Population	Percent Change			
White	24,772	77.7%	24,491	75.7%	-1.1%			
Black	6,311	19.8%	6,104	18.9%	-3.3%			
Hispanic Origin	306	1.0%	625	1.9%	104.2%			
American Indian, Eskimo, or Aleut	259	0.8%	296	0.9%	14.2%			
Asian or Pacific Islander	119	0.4%	160	0.5%	34.4%			
Other race*	433	1.4%	677	2.1%	56.3%			
Total Population	31,894	100.0%	32,353	100.0%	1.4%			

^{*} Other race includes more than one race.

Source: U.S. Bureau of the Census

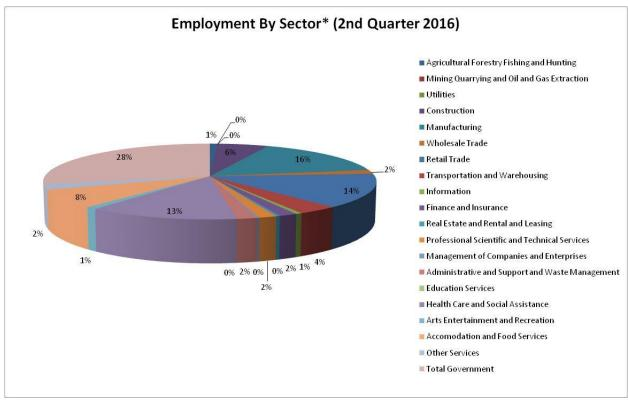
Impact on Development

Population growth or decline in a community generally dictates the amount of new development. All things being equal, there is a minimum threshold of population increase necessary for additional businesses, such as restaurants or doctors, to be successful. Housing is somewhat different, however. The U.S. Census indicates that in 1980 the average number of persons per household in Amherst County was approximately 3. That number decreased by 1990 and continued downward to 2.5 persons per household in the 2000 census and 2.3 in the 2010 census. This reflects a national trend toward smaller family sizes. During that thirty year period, our population increased by approximately 3,220, and the total number of additional housing units increased by approximately 5,300. Even with a recognition that "households" are decreasing in size, it is reasonable to note that the housing stock is increasing at a disproportional rate to our population and other types of development. More housing means more roads, utilities, higher maintenance costs, and environmental disturbances. While there is little a government can do to affect sociological changes, such as the number of persons living in a dwelling, the number of children couples have, etc., it can plan to accommodate these phenomena in a responsible fashion to minimize the tax burden on all County residents.

Employment and Employers

Employment within the County is broken down as shown in Figure 5 and Table 8 by sector. The government sectors employ the largest number of people in Amherst County followed by manufacturing, retail, and health care.

Figure 5



^{*} By Business Establishment

Table 8

Employment By Sector* (2nd Quarter 2016)	Number of Individuals	Percentage
Agricultural Forestry Fishing and Hunting	68	0.8%
Mining Quarrying and Oil and Gas Extraction	0	0.0%
Utilities	0	0.0%
Construction	468	5.5%
Manufacturing	1,292	15.1%
Wholesale Trade	137	1.6%
Retail Trade	1,187	13.9%
Transportation and Warehousing	289	3.4%
Information	43	0.5%
Finance and Insurance	129	1.5%
Real Estate and Rental and Leasing	27	0.3%
Professional Scientific and Technical Services	124	1.5%
Management of Companies and Enterprises	16	0.2%
Administrative and Support and Waste Management	141	1.7%
Education Services	N.D.	N.D.
Health Care and Social Assistance	1,056	12.4%
Arts Entertainment and Recreation	77	0.9%
Accommodation and Food Services	642	7.5%
Other Services	182	2.1%
Total Government	2,334	27.3%
Federal Government	48	0.6%
State Government	968	11.3%
Local Government	1,318	15.4%
Unclassified	N.D.	N.D.
Total:	8,544	100.0%

N.D. = Not Disclosed

Source: VA Economic Development Partnership

^{*} By Business Establishment

Approximately one-third of the people employed in the County reside in the County; the remainder commutes into the County from other locales. There is a net outflow every morning of commuters. The following table from the 2014 census shows commuting patterns:

Table 9: Commuting Patterns									
Live and work in Amherst County	3,541								
Total In-Commuters	6,110								
Total Out-Commuters	10,296								

In-Commuters From:

Lynchburg, Campbell Co., Bedford Co., Appomattox Co., & Nelson Co.

Out-Commuters To:

Lynchburg, Campbell Co., Nelson Co., Bedford Co., & Albemarle Co.

Source: U.S. Census Bureau, OnTheMap Application and LEHD Origin-Destination Employment Statistics

Table 10 shows total employment of County residents where they work:

	r	Гаble 10: Amhe	erst County E	Employment fr	om 1990 to 201	10	
Year	Labor Force	Labor Force Growth	Employed	Employment Growth	Unemployed	Unemployment Rate	
1990	14,416		13,676		740	5.1%	
1991	14,827	2.85%	13,928	1.84%	899	6.1%	
1992	14,846	0.13%	13,888	-0.29%	958	6.5%	
1993	14,724	-0.82%	14,080	1.38%	644	4.4%	
1994	14,912	1.28%	14,251	1.21%	661	4.4%	
1995	14,904	-0.05%	14,356	0.74%	548	3.7%	
1996	14,607	-1.99%	14,026	-2.30%	581	4.0%	
1997	14,254	-2.42%	13,797	-1.63%	457	3.2%	
1998	14,337	0.58%	14,011	1.55%	326	2.3%	
1999	14,688	2.45%	14,431	3.00%	257	1.7%	
2000	15,411	4.92%	15,082	4.51%	329	2.1%	
2001	15,178	-1.51%	14,623	-3.04%	555	3.7%	
2002	15,200	0.14%	14,365	-1.76%	835	5.5%	
2003	15,152	-0.32%	14,397	0.22%	755	5.0%	
2004	15,033	-0.79%	14,336	-0.42%	697	4.6%	
2005	15,320	1.91%	14,685	2.43%	635	4.1%	
2006	15,529	1.36%	15,023	2.30%	506	3.3%	
2007	15,528	-0.01%	14,988	-0.23%	540	3.5%	
2008	16,024	3.19%	15,364	2.51%	660	4.1%	
2009	15,627	-2.48%	14,417	-6.16%	1,210	7.7%	
2010	16,352	4.64%	15,030	4.25%	1,322	8.1%	
2011	16,181	-1.05%	15,003	-0.18%	1,178	7.3%	
2012	16,075	-0.66%	15,001	-0.01%	1,074	6.7%	
2013	15,806	-1.67%	14,841	-1.07%	965	6.1%	
2014	15,688	-0.75%	14,838	-0.02%	850	5.4%	
2015	15,544	-0.92%	14,803	-0.24%	741	4.8%	

LAUS Unit and Bureau of Labor Statistics

Unemployment Trends

As shown in Table 10, beginning in the early 1990s, unemployment rates dropped steadily in the County from 6.3 percent in 1992 to a low of 1.8 percent in 1999. The recession that began in late 2000 pushed unemployment rates upward for two years, peaking at 5.4 percent in 2002. From 2002 until 2006, unemployment rates decreased prior to the late-2000s financial crisis (which is informally referred to as the "Great Recession") which caused unemployment rates to spike upward, reaching a peak of 8.1 percent in 2010. From 2011 through 2015, unemployment rates have decreased each year in the recovery from the "Great Recession 2007-2009". It is also worth noting that the labor force has decreased each year since 2010. From 1990 to the present, unemployment rates in the County have closely tracked unemployment rates in the Lynchburg MSA, which comprises the counties of Amherst, Appomattox, Campbell, and Bedford plus the Town of Bedford and the City of Lynchburg. During the 1990s County and regional unemployment rates were lower than the rate for the state as a whole. Since the recession of the early 2000s, however, County and regional unemployment rates have been higher than that of the state average.

	TABLE 11: UNEMPLOYMENT RATES											
L	YNCHBÜR	G MSA, AND AMHEI	RST COUNTY									
Year	Virginia	Lynchburg MSA	Amherst County									
1990	4.3	5.2	5.1									
1991	5.9	6.1	6.1									
1992	6.3	6.5	6.5									
1993	5.2	4.6	4.4									
1994	4.9	4.2	4.4									
1995	4.5	3.8	3.7									
1996	4.4	3.9	4									
1997	3.8	3.8	3.2									
1998	2.9	2.6	2.3									
1999	2.8	2.1	1.7									
2000	2.3	2.2	2.1									
2001	3.2	3.9	3.7									
2002	4.2	5.4	5.5									
2003	4.1	4.9	5									
2004	3.8	4.5	4.6									
2005	3.6	4.1	4.1									
2006	3.1	3.3	3.3									
2007	3.0	3.4	3.5									
2008	4.0	4.1	4.1									
2009	6.8	7.4	7.7									
2010	7.1	7.8	8.1									
2011	6.6	7.3	7.3									
2012	6.0	6.7	6.7									
2013	5.7	6.2	6.1									
2014	5.2	5.6	5.4									
2015	4.4	4.9	4.8									

Average Income

Median household income in the 2015 American Community Survey for the County was \$47,558, which trailed the state level average (which was \$65,015). Per capita income was \$23,469, below the state level average of \$34,152.

Household Income

Average household income within Amherst County varies by geographic area, with the western portions of the County having higher household incomes than the east. The trend is especially pronounced in the southern region of the County. Census tract 103 has the highest median household income, \$64,493, and the highest per capita income, \$32,256, in the County (see Table 12). In addition to having the highest density and single householders above the age of 64, Census tract 105 has the lowest median household income, \$34,860. Census tract 106 has the lowest per capita income in the County at \$19,573.

CENS	TABLE 12: AMHERST COUNTY 2015 HOUSEHOLD INCOME BY CENSUS TRACT AND COUNTY WITH PERCENT DISTRIBUTION PER GEOGRAPHIC REGION														
Geographic Region		101	102		103		104		105		106		County		
Households	2	,012	2,	,632	1	,383	2	2,638		2,705		1,090		12,502	
Household Income	НН	% Dist.	НН	% Dist.	НН	% Dist.	НН	% Dist.	НН	% Dist.	НН	% Dist.	НН	% Dist.	
Less than \$10,000	211	10.5%	253	9.6%	43	3.0%	161	6.1%	173	6.4%	127	11.7%	968	7.7%	
\$10,000 - \$14,999	89	4.4%	78	3.0%	16	1.1%	229	8.7%	176	6.5%	49	4.5%	637	5.1%	
\$15,000 - \$24,999	189	9.4%	172	6.5%	204	14.3%	403	15.3%	435	16.1%	148	13.6%	1,551	12.4%	
\$25,000 - \$34,999	164	8.2%	342	13.0%	138	9.7%	320	12.1%	567	21.0%	130	11.9%	1,661	13.3%	
\$35,000 - \$49,999	252	12.5%	443	16.8%	134	9.4%	334	12.7%	386	14.3%	137	12.6%	1,686	13.5%	
\$50,000 - \$74,999	411	20.4%	506	19.2%	291	20.4%	534	20.2%	431	15.9%	290	26.6%	2,463	19.7%	
\$75,000 - \$99,999	323	16.1%	329	12.5%	251	17.6%	350	13.3%	294	10.9%	108	9.9%	1,655	13.2%	
\$100,000 - \$149,999	311	15.5%	417	15.8%	253	17.8%	235	8.9%	196	7.2%	84	7.7%	1,496	12.0%	
\$150,000 - \$199,999	50	2.5%	81	3.1%	32	2.2%	45	1.7%	15	0.6%	17	1.6%	240	1.9%	

\$200,000 – more	12	0.6%	11	0.4%	63	4.4%	27	1.0%	32	1.2%	0	0.0%	145	1.2%
Median household income	\$5	6,250	\$5	1,000	\$64,493		\$43,098*		\$34,860*		\$45,833		\$47	,558
Per capita income	\$2	4,930	\$2	2,507	\$3	32,256	\$20	0,723*	\$21	,649*	\$1	9,573	\$23	,469

^{*}Averaged over inclusive Census Tracts

Note: Census Tract 104 consists of Census Tracts 104.01 and 104.02. Census Tract 105 consists of Census Tracts 105.02, 105.03, and 105.04. The figures given for "Census Tracts 104 and 105" represent an average of their respective smaller geographic Census Tracts.

Source: U.S. Bureau of the Census; 2011-2015 American Community Survey 5-Year Estimates

County Income Comparison

Personal income in Amherst County from 1970 to 2000 was not growing at the same rate as its neighbors. Neighbors to the west experienced the most growth. Bedford County had the largest percent personal income growth from 1970 to 2000, which was more than twice as large as Amherst's percent growth (see Table 13). Bedford's relative³ income was nearly three times greater than Amherst's relative income in 2000. Campbell County and Rockbridge County grew at a smaller rate than Amherst did, but because these counties started with personal incomes that were greater than Amherst's was in 1970, they maintained a greater relative personal income in 2000. Neighbors to the east experienced higher rates of growth from 1970 to 2000, but maintained a lower relative personal income, which was approximately half of Amherst's personal income in 2000. Similar to the distribution of wealth in Amherst County Census tracts, the wealthier population is in the southwest while the less wealthy population is in the east.

_

³ Relative income refers to one's earnings in relation to average income.

TABLE 13: RELATIVE PERSONAL INCOME TO AMHERST COUNTY, 1970 PERSONAL INCOME, \$69,367,000, AND PERSONAL INCOME PERCENT GROWTH FROM 1970 FOR NEIGHBORING COUNTIES AND COMBINED AREAS: 1970-2000

Vacan	Amh	erst	Appomattox		Bedford, Bedford City		Campbell, Lynchburg		Nelson		Rockbridge, Buena Vista, Lexington	
r ear			Percent Relative I Growth Income C		Relative Income	Percent Growth	Relative Income	Percent Growth	Relative Percent Growth		Relative Income	Percent Growth
1970	1.00		0.43		1.46		4.98		0.41		1.25	
1975	1.68	68%	0.70	64%	2.46	68%	7.90	59%	0.64	55%	1.81	45%
1980	2.74	174%	1.26	197%	5.19	255%	14.11	183%	1.37	234%	3.24	159%
1985	4.12	312%	1.89	344%	8.34	471%	20.96	321%	2.00	386%	4.64	271%
1990	5.62	462%	2.57	505%	12.96	786%	28.79	479%	2.59	530%	6.66	433%
1995	6.80	580%	3.06	620%	17.81	1118%	34.37	591%	3.29	700%	8.09	548%
2000	8.63	763%	4.04	849%	25.70	1658%	40.55	715%	4.45	982%	10.73	760%

Source: Bureau of Economic Analysis. Regional Accounts Data. CA1-3: Personal Income 1997-2001. Weldon Cooper Center for Public Service

Income and Poverty Status

Poverty in Amherst County is growing quicker than the population with an increase of 3.7 percent. The population between the ages of 18 and 64 years old experienced the greatest amount of increase in poverty from 2000 to 2010 (see Table 14), which comprised 14.2 percent of the total amount of individuals classified as living in poverty. 14.2 percent of the population between 18 and 64 years old were living in poverty in 2010 compared to just 8 percent in 2000. People under 18 years old experienced a decline in poverty in 2010. The relative percentage of the population 65 years old and older living below the poverty level slightly increased from 11 percent to 12.5 percent.

Census tract 102 has the greatest percent of the County's population living below poverty within all age groups (see Table 15 and Figure 7). The majority of people living below poverty in Census tract 102 are the population under 18 years old and above 64 years old. Census tract 106 has the greatest percent of population below the poverty level between 18 and 64 years old in 2010 (64.3 percent). Census tract 102 has the greatest percent of population below the poverty level. Census tracts 103 and 106 contain the lowest percent of the County population below poverty.

TABLE 14: AMHERST COUNTY POPULATION LIVING IN POVERTY AND PERCENT CHANGE FROM 2000 TO 2010											
	Total Po	Population Below Poverty Level									
			2000)	2010)	The law Classic				
	2000	2010	Population	% of Pop	Population	% of Pop	Total % Change of Individuals Living in Poverty				
Total Population	31,894	32,353	3,238	10%	4,433	13.7%	3.7%				
Under 18 years old	7,476	6,689	1,090	15%	897	13.4%	-1.6%				
18 to 64 years old	20,044	18,650	1,654	8%	2,649	14.2%	6.2%				
65 years old and above	4,374	7,014	494	11%	877	12.5%	1.5%				

Source: U.S. Bureau of the Census; 2008 to 2010 American Community Survey 3-Year Estimates

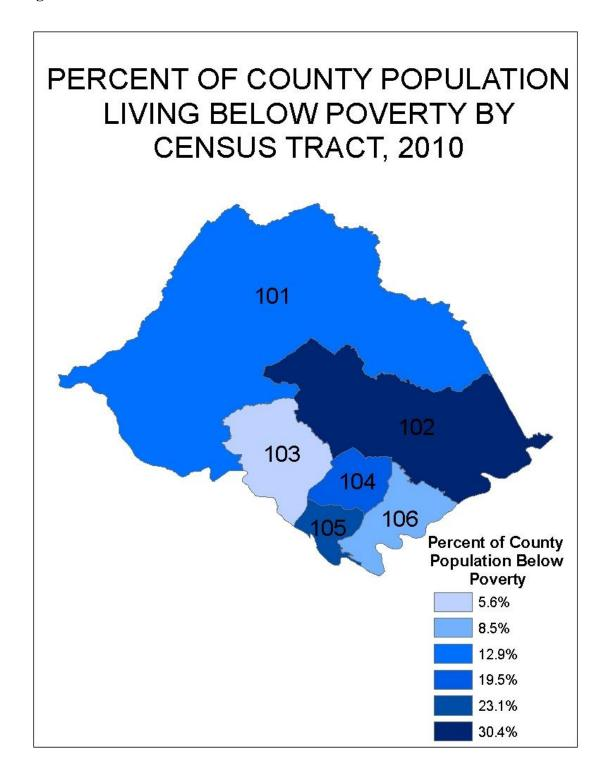
Г	TABLE 15: AMHERST COUNTY 2010 POVERTY DISTRIBUTION BY CENSUS TRACT AND COUNTY*															
			Population Below Poverty													
		Tota	al Popula	ition	Un	der 18 year	s old	18	to 64 years	s old	65 years old and above					
Census Total Tract Population	Total Population	Pop Below Poverty	% of Total Pop	% of County Pop Below Poverty	Pop Under 18 years	% of Total Pop Below Poverty	% of County Pop Below Poverty	Pop 18 to 64 years	% of Total Pop Below Poverty	% of County Pop Below Poverty	Pop 65 years and over	% of Total Pop Below Poverty	% of County Pop Below Poverty			
101	5,288	515	9.7%	12.9%	171	33.2%	4.3%	231	44.9%	5.8%	113	21.9%	2.8%			
102	7,238	1,218	16.8%	30.4%	226	18.5%	5.6%	739	60.6%	18.4%	253	20.7%	6.3%			
103	3,477	225	6.5%	5.6%	125	55.5%	3.1%	85	37.7%	2.1%	15	6.6%	0.3%			
104	6,408	782	12.2%	19.5%	249	31.8%	6.2%	468	59.8%	11.7%	65	8.3%	1.6%			
105	7,184	925	12.9%	23.1%	126	13.6%	3.1%	586	63.3%	14.6%	213	23.0%	5.3%			
106	2,758	339	12.3%	8.5%	56	16.5%	1.3%	218	64.3%	5.4%	65	19.2%	1.6%			
County	32,353	4,004*	8.1%*	100%	953	23.8%	23.8%	2,327	58.1%	58.1%	724	18.1%	18.1%			

^{*} Population data is derived from population data estimates created from the 2006 to 2010 American Community Survey 5-Year Estimates and should not be construed as exact poverty data numbers.

Note: Census Tract 104 consists of Census Tracts 104.01 and 104.02. Census Tract 105 consists of Census Tract 105.02, 105.03, and 105.04.

Source: U.S. Bureau of the Census; 2006 to 2010 American Community Survey 5-Year Estimates

Figure 6



Household Type

While the population increased by 1.4 percent, the number of households increased by 5 percent from 2000 to 2010 due largely to the increase of non-family households, most of whom live alone (see Table 16). The majority of households in Amherst County consist of families, specifically married-couple families, although from 2000 to 2010, traditional married couple families experience a negative growth trend of negative 5 percent. Non-family household types increased the most significantly. Single male and female-headed family households increased by 1 percent each, and maintained the same relative percent of the population. Non-family householders living alone increased by 1 percent, and householders 65 years old and above experienced the largest percentage growth at 21 percent. As the 65 years old and above population increases, this trend in non-family household growth will continue.

Census tract 103 had the highest percentage of family households and married-couple family households in 2010 (see Table 17). Census tracts 101 and 106 also contain a large percentage of family households. Population growth in Census tracts 101, 103 and 106 are most likely due to family household growth. Census tracts 104 and 105 have the highest percentage of non-family households. Similar to the County as a whole, 27 percent and 30 percent of householders living alone are over age 64 in Census tracts 104 and 105, respectively.

TABLE 16: AMHERST COUNTY PERCENT CHANGE IN DISTRIBUTION OF HOUSEHOLDS BY HOUSEHOLD TYPE FROM 2000 TO 2010

HOUSEHOLDS	20	000	201		
HOUSEHOLDS BY TYPE	Population	Percent of Total Households	Population	Percent of Total Households	Percent Change
Family households* (families)	8,715	N/A*	8,793	N/A*	1%
Married-couple families	6,833	57%	6,499	52%	-5%
Other family, male householder	502	4%	606	5%	1%
Other family, female householder	1,380	12%	1,688	13%	1%
Non-family households*	3,213	N/A*	3,767	N/A*	17%
Householder living alone	2,866	24%	3,193	25%	1%
Householder 65 years and over	1,189	10%	3,839	31%	21%
Total households	11,928	100%	12,560	100%	5%

 $[\]mbox{\sc *``N/A''}$ represents the two main categories (Family Households and Non-Family Households) from which the subcategory types are derived.

 $Source: U.S.\ Bureau\ of\ the\ Census;\ Profile\ of\ General\ Population\ and\ Housing\ Characteristics:\ 2010$

		TABI	LE 17: 2010	NUMBER	OF HOUSI	EHOLDS (HH) I	PER CEN	ISUS TRA	CT BY TYI	PE	
			Family HH (families)	Married- couple families	Other family, male HHR*	Other family, female HHR	Non- family HH	HHR living alone	HHR 65 years and over	Total HH	Persons per HH
		НН	1,538	1,215	109	214	567	487	693	2,105	2.50
	101	% of HH	73%	58%	5%	10%	27%	23%	33%	100%	
		НН	1,729	1,333	109	287	833	705	850	2,848	2.41
	102	% of HH	61%	47%	4%	10%	29%	25%	30%	100%	
		НН	1,067	887	42	138	319	274	435	1,386	2.51
Census Tracts	103	% of HH	77%	64%	3%	10%	23%	20%	31%	100%	
ensus		НН	1,833	1,269	153	411	800	686	725	2,633	2.43
	104	% of HH	70%	48%	6%	16%	30%	26%	27%	100%	
		НН	1,848	1,252	140	456	945	784	840	2,793	2.41
	105	% of HH	66%	45%	5%	16%	34%	28%	30%	100%	
		НН	778	543	53	182	303	257	296	1,081	2.55
	106	% of HH	72%	50%	5%	17%	28%	24%	27%	100%	

^{*}HHR = Householder

Note: Census Tract 104 consists of Census Tracts 104.01 and 104.02. Census Tract 105 consists of Census Tract 105.02, 105.03, and 105.04. For 1990: Census Tract 105 consists of Census Tracts 105.01 and 105.02.

Source: U.S. Bureau of the Census; Profile of General Population and Housing Characteristics: 2010

Housing - Year Built

The majority of occupied housing units in Amherst County were built after 1969 (see Table 18.) For Census tracts 101, 102, and 103, the greatest percentage of occupied housing were built after 1980. Census tract 105 has the greatest percentage of occupied housing built prior to 1959. Census tracts 101 and 102 have the highest number of occupied houses built before 1940. Census tracts 104-and 106 have the lowest number of occupied housing built before 1940.

TABI	TABLE 18: AMHERST COUNTY DISTRIBUTION OF OCCUPIED HOUSING UNITS BY CENSUS TRACT AND YEAR BUILT, 2015										
Census Tract	1939 or earlier	1940 to 1959	1960 to 1969	1970 to 1979	1980 to 1989	1990 to 1999	2000 to 2009	2010 to 2013	Total Housing Units		
101	420	207	198	383	495	477	387	70	2,637		
101	15.9%	7.9%	7.5%	14.5%	18.8%	18.1%	14.7%	2.7%	100%		
102	355	219	316	526	349	641	514	0	2,920		
102	12.2%	7.5%	10.8%	18.0%	12.0%	22.0%	17.6%	0.0%	100%		
102	154	44	162	244	239	329	256	18	1,546		
103	10.0%	2.9%	10.5%	15.8%	15.5%	21.3%	23.0%	1.2%	100%		
104	138	385	564	735	280	285	406	16	2,809		
104	4.9%	13.7%	20.1%	26.2%	10.0%	10.1%	14.5%	0.6%	100%		
105	296	814	382	505	401	332	240	15	2,985		
105	9.9%	27.3%	12.8%	16.9%	13.4%	11.1%	8.0%	0.5%	100%		
106	30	145	157	298	137	238	116	40	1,109		
100	2.6%	12.5%	13.5%	25.7%	11.8%	20.5%	10.0%	3.4%	100%		
Country	1,393	1,814	1,779	2,691	1,901	2,302	2,019	159	14,058		
County	9.9%	12.9%	12.7%	19.1%	13.5%	16.4%	14.4%	1.1%	100%		

Source: U.S. Bureau of the Census; 2011-2015 American Community Survey 5-Year Estimates: Selected Households Characteristics

Housing Size and Facilities

Overall, the County has a variety of housing unit size and they average approximately six rooms per unit. As previous population trends and year built statistics indicate growth in Census tracts 101, 102, and 103, new and larger housing units are being built to accommodate this growth. Census tract 103 has the largest percentage of housing units with six rooms, eight rooms, and nine or more rooms. Census tracts 101 and 102 have greater percentage of housing units with more than six rooms. Census tract 104 had the largest number of one room housing units.

Few occupied units in the County lack plumbing facilities, kitchen facilities, or telephone service (see Table 19), and anecdotally the total number has continued to decrease in recent years. Relative to the County, Census tracts 102, 105, and 106 lack a greater percentage of plumbing facilities, kitchen facilities, or telephone service. Housing units in the other Census tracts do not lack plumbing or kitchen facilities.

TABLE 19: 2015 AMHERST COUNTY OCCUPIED HOUSING UNITS LACKING									
PLUMBING FACILITIES, KITCHEN FACILITIES, OR TELEPHONE SERVICE									
	101	102	103	104	105	106	County		
Lacking complete plumbing facilities	0	12	0	0	14	22	48		
	0.0%	0.5%	0.0%	0.00%	0.5%	2.0%	0.4%		
Lacking complete kitchen facilities	0	12	0	0	4	22	38		
	0.0%	0.5%	0.0%	0.00%	0.1%	2.0%	0.3%		
No telephone service	13	69	32	34	82	22	252		
No telephone service	0.6%	2.6%	2.2%	1.3%	3.0%	2.0%	2.0%		

Note: Census Tract 104 consists of Census Tracts 104.01 and 104.02. Census Tract 105 consists of Census Tract 105.02, 105.03, and 105.04.

Source: U.S. Bureau of the Census; 2011 to 2015 American Community Survey 5-Year Estimates: Selected Housing Characteristics

Housing Occupancy

The majority of housing units in the County are owner-occupied. Occupied housing and the number of housing units increased by roughly the same percent (6 to 7 percent) while vacancy rates increased more dramatically (16 percent) from 2000 to 2010 (see Table 20). Between 2000 and 2010, the largest percentage growth in housing units occurred in Census Tracts 101 and 103, while the largest percentage growth of renter occupied units occurred in Census tract 104. Consistent with population trends between 2000 and 2010, Census tract 106 had the smallest percent of housing unit growth and Census tracts 104 and 105 contained the greatest percentage of renter occupied housing units. Census tract 101 has the greatest vacancy rate with 20 percent of housing units being classified as vacant housing. Figure 8 depicts the vacancy rates through the County's Census tracts.

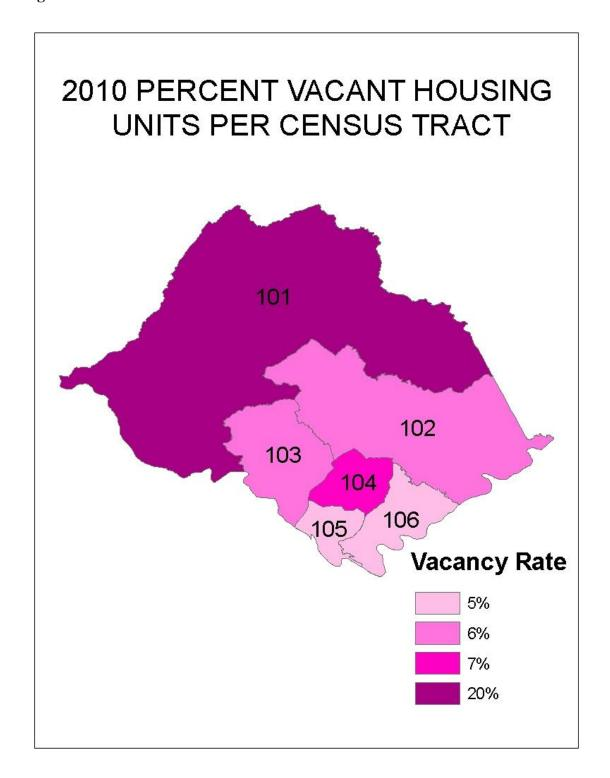
Amherst County Comprehensive Plan

TABLE 20: 2000 and 2010 Housing Occupancy by Census Tract and County										
	Census Tract	Housing Units	Occupi	ied	Vac	ant	Owner o	occupied	Renter occupied	
	101	2,404	1,990	83%	414	17%	1,678	84%	312	16%
	102	2,610	2,411	92%	199	8%	1,820	75%	591	25%
	103	1,320	1,239	94%	81	6%	1,105	89%	134	11%
2000	104	2,628	2,507	95%	121	5%	1,935	77%	572	23%
	105	2,888	2,727	94%	161	6%	1,909	70%	818	30%
	106	1,108	1,067	96%	41	4%	878	82%	189	18%
	County	12,958	11,941	92%	1,017	8%	9,325	78%	2,616	22%
	101	2,681	2,145	80%	536	20%	1,790	84%	355	16%
	102	2,848	2,675	94%	173	6%	1,947	73%	728	27%
	103	1,466	1,383	94%	83	6%	1,263	91%	120	9%
2010	104	2,786	2,603	93%	183	7%	1,836	71%	767	29%
	105	2,994	2,844	95%	150	5%	1,880	66%	964	34%
	106	1,109	1,056	95%	53	5%	860	81%	196	19%
	County	13,884	12,706	92%	1,178	8%	9,576	75%	3,130	25%
0	101	11%	8%		29	%	7	%	1-	4%
to 201	102	9%	11%		-13	%	7	%	2:	3%
1 2000	103	11%	12%		29	6	14	1%	-1	0%
e from	104	6%	4%		51	%	-5	%	34%	
Chang	105	4%	4%		-7%		-1%		18%	
Percent Change from 2000 to 2010	106	0%	-1%		29%		-2%		4%	
Pe	County	7%	6%		16	%	3	%	20	0%

Note: Census Tract 104 consists of Census Tracts 104.01 and 104.02. Census Tract 105 consists of Census Tract 105.02, 105.03, and 105.04.

Source: U.S. Bureau of the Census; 2006 to 2010 American Community Survey 5-Year Estimates: Selected Housing Characteristics

Figure 7



Housing Types

For purposes of discussion, the terms "single-family," "multi-family," "mobile home," and "other" will be used to describe housing types. In Table 21, "Multi-family homes" are considered to be structures containing three or more units in accordance with the definition of a "multi-family dwelling" in the County's Zoning & Subdivision Ordinance and the category "Other" units include single family attached and duplex units. From 2000 to the present there has been very little change in the housing type ratio throughout the County. Single-family dwellings account for 76 percent of all housing, multi-family constitutes 7 percent, and mobile homes pick up the remaining 13 – 14 percent. Census tract 103 (the Elon area) has the highest proportion of single-family dwellings and the lowest proportion of mobile homes. Conversely census tract 101 has the highest proportion of mobile homes, and low proportions of multi-family, and single-family structures. The entire area is zoned A-1 Agriculture where, currently, mobile homes are a "by-right" use and multi-family dwellings are not permitted. Table 21 compares 2000 and 2010 census data on housing type by census tract.

Using data collected by the University of Virginia Weldon Cooper Center and local permit data, the housing type trend can be followed through the end of 2011. According to the Building Department's Yearly Building Permit's by Year Report, from 2006 through 2011, permits were issued for 375 single-family dwellings, 28 multi-family dwellings, and 156 manufactured home dwellings. It is not known how many dwellings were completed or how many were replacement homes. What can be inferred, however, is that manufactured homes continue to be a viable part of the Amherst County housing industry. Manufactured homes represent a "double-edged sword" for many communities. On one hand, they represent a reasonable, affordable home for lower-income households. On the other hand, they have a relatively low assessed value which results in low real estate taxes which increases the gap between taxes collected and services provided. This point was discussed previously in "Cost of Providing Services."

County

TA	ABLE 21: DISTRI	BUTION O	F HOUSIN		S BY TYPI COUNTY	E FROM 200	00 TO 2010	BY CEN	ISUS TRA	ACT AND
	Census Tract	Single-l	Family	Multi-	Multi-Family*		Manufactured Home		ner*	Total
	101	1,835	76%	12	<1%	523	22%	34	1%	2,404
	102	2,056	79%	311	12%	243	9%	0	0%	2,610
	103	1,203	90%	49	4%	85	6%	0	0%	1,337
2000	104	2,017	78%	148	6%	413	16%	0	0%	2,578
	105	2,224	76%	411	14%	275	9%	13	<1%	2,923
	106	924	84%	30	3%	152	14%	0	0%	1,106
	County	10,259	79%	961	7%	1,691	13%	47	>1%	12,958
	101	2,131	79%	0	0%	526	20%	24	1%	2,681
	102	2,006	70%	314	11%	344	12%	184	7%	2,848
	103	1,421	97%	0	0%	18	1%	27	2%	1,466
2010	104	1,941	70%	213	8%	459	16%	173	6%	2,786
	105	2,167	72%	397	13%	259	9%	171	6%	2,994
	106	871	79%	0	0%	180	16%	58	5%	1,109
	County	10,537	76%	924	7%	1,786	13%	637	4%	13,884
10	101	169	%			19	%			12%
to 20	102	-29	%			42	%			9%
, 2000	103	189	%			-79	9%			10%
Percent Change from 2000 to 2010	104	-49	%			11	%			8%
Chang	105	-39	%			-6	%			2%
rcent (106	-69	%			18	%			<1%
Pe	County	3%	6			69	~			7%

^{*&}quot;Multi-family units" are defined as being structures containing three or more units in accordance with the definition of a "multi-family dwelling" in the County's Zoning & Subdivision Ordinance. "Other" units include single-family attached and duplex units. In this categorization of units, the "Percentage Change from 2000 to 2010" is not given for these two categories because the current category criteria may be different from the unknown criteria used in previous Comprehensive Plan.

Note: Census Tract 104 consists of Census Tracts 104.01 and 104.02. Census Tract 105 consists of Census Tract 105.02, 105.03, and 105.04.

Source: U.S. Bureau of the Census; 2006 to 2010 American Community Survey 5-Year Estimates: Selected Housing Characteristics

Housing Value and Cost

The majority of housing units in the County have a value between \$100,000 and \$200,000 with a median value of \$150,100 (see Table 22). Census tract 103 has the highest median value of \$183,400. Census tract 105 has the lowest median value of \$107,700.

The median contract rent value for the County is \$679 per month (see Table 23). The highest contract rent values are in Census tracts 103 and 106 and the cheapest are in Census tracts 101 and 102. Census tracts 103 and 106 also have the lowest numbers of renters in the County. Census tracts 104 and 105 have the highest number of rental units, with monthly rent between \$1,000 and \$1,499.

TABLE 2	22: 2015 AM	IHERST CO	OUNTY HO	USING VAL	UES BY CE	NSUS TRAC	СТ
Value	101	102	103	104	105	106	County
	117	45	70	168	149	106	655
Less than \$50,000	7.0%	2.3%	5.3%	8.5%	8.5%	12.7%	6.9%
\$50,000 to	392	266	122	336	487	194	1,797
\$99,999	23.5%	13.3%	9.3%	17.0%	27.8%	23.2%	18.8%
\$100,000 to	303	462	159	623	523	238	2,308
\$149,999	18.1%	23.1%	12.1%	31.6%	29.9%	28.5%	24.2%
\$150,000 to	243	442	428	569	360	70	2,112
\$199,999	14.5%	22.1%	32.7%	28.9%	20.6%	8.4%	22.2%
\$200,000 to	414	384	286	223	181	108	1,596
\$299,999	24.8%	19.2%	21.8%	11.3%	10.3%	12.9%	16.7%
\$300,000 to	150	338	174	22	27	87	798
\$499,999	9.0%	16.9%	13.3%	1.1%	1.5%	10.4%	8.4%
\$500,000 to	40	60	60	5	24	32	221
\$999,999	2.4%	3.0%	4.6%	0.3%	1.4%	3.8%	2.3%
\$1,000,000 or more	12	0	10	25	0	0	47
	0.7%	0.0%	0.8%	1.3%	0.0%	0.0%	0.5%
Median	\$155,800	\$169,100	\$183,400	\$139,300*	\$107,700*	\$124,100	\$150,100

^{*} Averaged over inclusive Census Tracts

Note: Census Tract 104 consists of Census Tracts 104.01 and 104.02. Census Tract 105 consists of Census Tract 105.02, 105.03, and 105.04.

Source: U.S. Bureau of the Census; 2011 to 2015 American Community Survey 5-Year Estimates: Selected Housing Characteristics

TABLE 23: 2015	TABLE 23: 2015 AMHERST COUNTY CONTRACT RENT DISTRIBUTION BY CENSUS TRACT									
	101	102	103	104	105	106	County			
L 4h \$500	60	87	0	93	142	10	392			
Less than \$500	19.2%	16.8%	0.0%	14.8%	15.8%	5.0%	14.8%			
Φ500 (Φ000	240	401	74	444	653	165	1,977			
\$500 to \$999	76.7%	77.4%	79.6%	70.5%	72.6%	82.1%	74.5%			
Φ1 000 · Φ1 400	13	16	13	93	104	26	265			
\$1,000 to \$1,499	4.2%	3.1%	14.0%	14.8%	11.6%	12.9%	10.0%			
¢1.500 (¢1.000	0	0	6	0	0	0	6			
\$1,500 to \$1,999	0.0%	0.0%	6.5%	0.0%	0.0%	0.0%	0.2%			
Φ 2 000 · Φ 2 400	0	14	0	0	0	0	14			
\$2,000 to \$2,499	0.0%	2.7%	0.0%	0.0%	0.0%	0.0%	0.5%			
Φ2.500	0	0	0	0	0	0	0			
\$2,500 or more	0.0%	0.0%	0.0%	0.0%	0.0%	0.0%	0.0%			
Total	313	518	93	630	899	201	2,624			
Median	\$647	\$631	\$852	\$729*	\$659*	\$861	\$679			

^{*} Averaged over inclusive Census Tracts

Note: Census Tract 104 consists of Census Tracts 104.01 and 104.02. Census Tract 105 consists of Census Tract 105.02, 105.03, and 105.04.

Source: U.S. Bureau of the Census; 2011 to 2015 American Community Survey 5-Year Estimates: Selected Housing Characteristics

Approximately 90 percent of non-manufactured housing (mobile homes) building permits issued since 1990 were used to build single-family housing units and 10 percent were for multifamily (see Table 24). The number of building permits issued for single-family housing dropped precipitously after 1999, and gradually increased through the end of 2007, before spiraling downward during 2008 to present which can be associated with the "Great Recession." Local permit information for 2011 shows 64 issued. Multi-family units continue to represent a minor portion of housing. It is anticipated that, assuming the economy will gradually improve, with the growing number of retirees, this trend may change, making town homes and patio homes a more popular option with the construction community. 2011 figures show that 4 multi-family structures were constructed. The cost of single family units more than doubled from 1990 through 2006, increasing from \$84,000 to \$170,552. However, from 2006 to the present, values decreased by an average of \$35,000 per single-family unit.

TABLE 2	TABLE 24: AMHERST COUNTY RESIDENTIAL BUILDING PERMITS ISSUED BY UNIT										
	1		PE, 1990 TO 2								
	Sin	gle Family U	nits	Mu	lti-Family U	nits					
Year	Number of Units	Average Cost per Unit	% of Total	Number of Units	Average Cost per Unit	% of Total					
1990	135	\$84,087	81%	32	\$24,545	19%					
1991	167	\$61,579	83%	34	\$23,253	17%					
1992	163	\$71,604	96%	6	\$0	4%					
1993	195	\$72,404	87%	30	\$0	13%					
1994	173	\$73,569	84%	32	\$45,313	16%					
1995	191	\$72,350	97%	6	\$30,500	3%					
1996	202	\$76,731	94%	12	\$33,833	6%					
1997	179	\$77,727	89%	23	\$34,152	11%					
1998	217	\$83,237	97%	6	\$44,500	3%					
1999	166	\$98,923	89%	21	\$52,857	11%					
2000	93	\$101,605	88%	13	\$29,385	12%					
2001	109	\$113,286	86%	18	\$57,056	14%					
2002	118	\$131,244	100%	0	\$0	0%					
2003	107	\$129,674	88%	14	\$46,143	12%					
2004	117	\$170,388	89%	14	\$39,142	11%					
2005	124	\$144,264	100%	0	\$0	0%					
2006	142	\$170,552	58%	6	N/A	N/A					
2007	147	\$146,636	95%	11	\$62,273	5%					
2008	115	\$171,532	93%	9	\$65,556	7%					
2009	109	\$130,640	96%	4	\$61,000	4%					
2010	100	\$107,534	100%	0	\$0	0%					
2011	60	\$122,284	94%	4	\$68,750	6%					

^{*}The category "Multi-family units" consists of townhouses, apartments, duplex, quadplex, and multi-family structures as found in the Yearly Building Permits by Year Report.

Source: Amherst County Building Official's Office Yearly Building Permits by Year

CHAPTER IV: COMMUNITY FACILITIES

Introduction

This chapter presents a brief discussion of Amherst County's community facilities and services. General community facility goals, objectives, and strategies are presented, followed by descriptive summaries of specific service areas and facilities. Goals, objectives, and strategies are provided for the areas of parks and recreation, education, library, public safety, water and waste water facilities, emergency services, solid waste management, and broadband technology.

Several key community facility concepts are presented in this chapter. First, adequately funding community facilities is a key to providing effective services. Second, the location and timing of planned community facilities has a major impact on land use patterns. Third, the private sector can contribute a fair share of funding towards the capital construction of community facilities in several ways.

The goals, objectives, and strategies contained in this chapter are not laws. Planned community services and facilities are a function of the Board of Supervisors' and Amherst County School Board's annual decisions pertaining to capital and operating expenditures. County ordinances and policies, such as the zoning and subdivision ordinance, the building code, erosion and sediment control ordinances, and economic development efforts are legal mechanisms by which land development is controlled.

However, decisions made in general accordance with this Comprehensive Plan hold great legal weight in Virginia. Making decisions that conform to a comprehensive plan demonstrates to the citizens of a community that elected and appointed officials have thought about the future of their community and are willing to plan for a desirable future.

Finally, a comprehensive plan is not a static document. In addition to periodic five year reviews, a plan may be formally amended at any time to address unanticipated community conditions or new or emerging community objectives.

GENERAL COMMUNITY FACILITIES AND SERVICES GOALS, OBJECTIVES, AND STRATEGIES

Goal #1

Develop (or maintain) the programs, facilities, and services necessary to satisfy the needs and demands of Amherst County residents, employees, and visitors.

Objective #1

Maintain high quality service and facility standards in Amherst County.

Strategies:

Incorporate the recommendations of various plans for specific areas of community facilities and services (e.g., Parks and Recreation, Public Education, Emergency Services, Public Libraries, Law Enforcement/Jails/Judicial Systems, Solid Waste, Waste and Wastewater Utilities, Broadband Internet Access/County Information Technology) into the five year Capital Improvements Program.

Consider funding for Capital Improvement Plan and non-capital projects referenced in the Comprehensive Plan each year during the budget process.

Objective #2

Use community facilities and services as a growth management tool.

Strategies:

Plan community facilities and services for designated growth areas to maximize efficiencies and cost-effectiveness.

Amherst County has established boundaries where public water and sewer will and will not be extended over the next twenty years. Require all major subdivision developments to use public water and sewer if they are developed within 1000 feet of existing water and sewer lines and within the designated growth boundary.

Develop strategies to ensure that the long-term return to the locality of new residential developments is related to their "fair share" of the cost to provide community facilities and services needed by such development.

Accommodate future facility expansion demands through renovation of existing or the construction of new facilities that are capable of containing other County departments and agencies (i.e., multi-use buildings). Design these facilities to be efficient and promote the pride of the community.

The remaining community facility goals, objectives, and strategies are presented within the specific community facility or service area of concern.

PUBLIC WATER AND WASTEWATER

The Amherst County Service Authority (ACSA) is a public water and wastewater utility, governed by a Board made up of the same individuals who serve on the Amherst County Board of Supervisors. While ACSA has the legal authority to extend utilities throughout the County, services are concentrated in the medium density/commercial/industrial portions of southern Amherst County. ACSA's centralized water distribution system consists of approximately 165 miles of lines, from the James River in the south to Union Hill Road, and interconnection with the Town of Amherst, in the north. Water lines also extend from the Galts Mill Rd. /Brightwells Mill Rd. area in the east to the village center of Elon in the west. ACSA's centralized sanitary sewer system consists of approximately 36 miles of lines from the James River in the south to South Coolwell Road in the north. Sewer service is currently concentrated in the Williams Run drainage basin and this portion of the South Amherst Highway corridor.

ACSA's 3.0 MGD triple water source withdrawal permit includes the following sources: Harris Creek (primary), Graham Creek Reservoir (secondary), and James River (tertiary) When the Mill Creek Reservoir was constructed, Amherst County invested additional local funds in expanding the project to include public water supply storage. This reservoir currently serves as an emergency back-up supply for the Town of Amherst and as a designated future water supply for ACSA. ACSA's Henry L. Lanum, Jr. Water Filtration Plant currently produces an annual average of 1.1 million gallons daily (MGD) of treated water, including summer use periods, and has a design capacity of 2.0 MGD. This would enable service to ten thousand accounts. There are currently 6,830 total connections to the water system, using an average of 165 gallons per day per connection.

ACSA is a regional partner in the Lynchburg Regional Wastewater Treatment Facility. There are currently 1,159 total connections to the sewer system. Current wastewater flows to the regional plant average 0.30 MGD, while ACSA owns 2.5 MGD of the treatment facility's capacity, to support future County growth.

ACSA FACILITY PLAN:

ACSA most recently updated its Facility Plan on March 6, 2012. This is a fifty-year utility planning document, projecting community water and wastewater needs, and how they should be met over that period. Following the analysis and evaluation of several alternative plan approaches to fulfilling these needs, the ACSA Board found it appropriate to continue to provide utility service through only centralized water distribution and wastewater collection systems. Such centralized systems are generally the most reliable, more cost effective, and better community planning tools than isolated community wells or prefabricated "package" wastewater treatment facilities.

Under this Facility Plan, ACSA-owned capacity at the regional wastewater treatment plant is sufficient to meet the current demand projections of the fifty-year planning period. As a result, the Plan's wastewater emphasis is on collection system expansion.

Such expansions would occur over several decades throughout the drainage basins on either side of South Amherst Highway, south of South Coolwell Road.

The ACSA Board has determined that the most appropriate public water supply plan alternative is to first expand the Lanum Water Filtration Plant to its maximum site capacity of 4.0 MGD. The 4.0 MGD sources would include construction of a permanent James River intake and distribution system modifications. This work is estimated to likely be necessary between 2020 and 2025. That equates to service for approximately twenty thousand customer accounts. Community water demand beyond that point would be met through water line interconnection with the City of Lynchburg or construction of other new sources. Under this approach, Mill Creek Reservoir will serve as an emergency back-up supply for the Town of Amherst for the foreseeable future. Use of this reservoir as an ACSA source remains one of the ACSA's alternate plans. As currently planned, development of the Mill Creek Reservoir source will most likely take place well beyond the fifty-year planning period of ACSA's 2012 Facility Plan.

Extension of public water and wastewater service should be used as a growth management tool. As such, public wastewater service would only be extended into areas where more intensive development, with higher densities, is desired (see "Designated Water and Sewer Growth Areas" map, pg. ??). This would include industrial, commercial, and selected medium density residential areas. Public water would be made available throughout industrial, commercial and medium density areas. In rare instances, public water service may be determined to be appropriate for very small portions of the rural low-density residential areas, when bordered by more intensive land uses. In order to implement this goal fully, the zoning and subdivision ordinance might be crafted to provide for higher densities within service areas, or to provide density bonuses for development that pays for extensions of water and sewer mains in new areas.

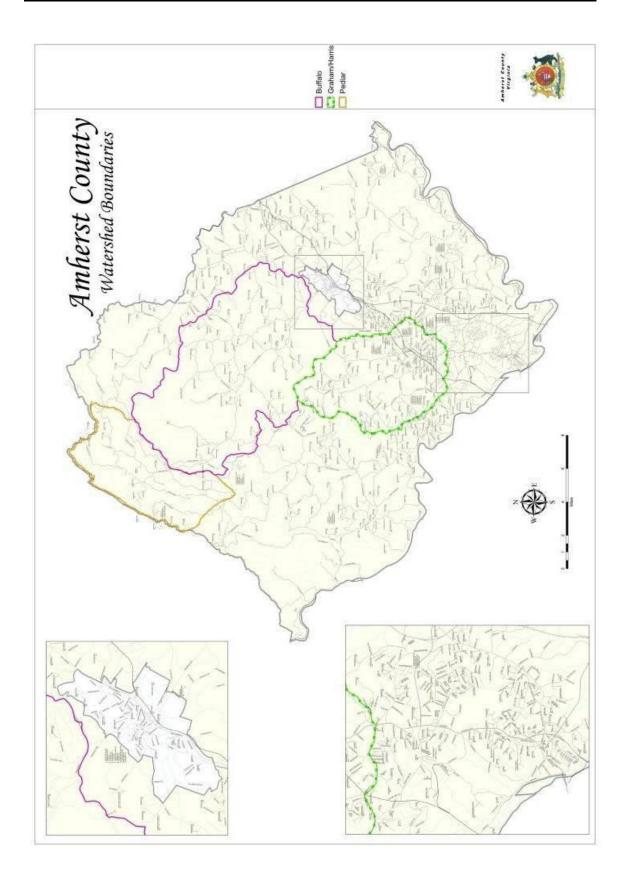
Because the presence of public water and wastewater services stimulates higher densities and more intensive land uses, neither water nor wastewater service would be extended beyond the boundaries of the designated growth areas. To this end Amherst County's 2007 Comprehensive Plan established the County's first Designated Growth Areas to further reinforce existing zoning regulations.

Amherst County's Watershed Protection Program

Amherst County, the Amherst County Service Authority (ACSA), the Town of Amherst, the Robert E. Lee Soil and Water Conservation District, and local colleges work in partnership with the Virginia Department of Conservation and Recreation to preserve and enhance water quality within the watersheds of the County's public drinking water sources. The program consists of enhanced land use controls, an ongoing program of watershed land use surveys by Soil and Water District personnel and college interns, and a best management practice (BMP) promotional program. The 75 percent BMP "cost share" funds available through the Department of Conservation and Recreation's Chesapeake Bay Initiative are leveraged with 25 percent local grants from ACSA, providing BMPs at no cost to the agricultural landowner. While this program could be

Amherst County Comprehensive Plan

further strengthened through adoption of additional land use controls consistent with the Chesapeake Bay Program, it has twice received national recognition from Region III of EPA.



PUBLIC WATER AND WASTEWATER GOALS, OBJECTIVES, AND STRATEGIES

Goal #1

Continue to provide water and wastewater utilities in a manner that supports the County's growth management, land use, environmental, and economic development goals and objectives.

Objective #1

Use the planned presence, or absence, of public water and wastewater services as a growth management tool.

Strategies:

Extend centralized public water service throughout the Designated Water Service Growth Area, as opportunities arise.

Restrict the extension of public water service beyond the boundaries of the Designated Water Service Growth Area.

Extend public wastewater service only into the Designated Sewer Service Growth Area, which is the portion of the Designated Water Service Growth Area where more intensive growth is desired.

Objective # 2

Provide adequate and reliable water distribution and wastewater collection systems in geographic areas identified for growth.

Strategies:

Utilize existing and emerging technologies to better serve the customers of the utility system.

Maintain water and wastewater revenues at levels which support the operation, maintenance, and capital improvement needs of the utility system, using minimal annual increases of water and sewer rates and fees, rather than periodic large increases.

Maintain utility system fees at levels to off-set the cost to provide water and wastewater service to new development.

Use availability fees to fund system capacity improvements and to fund debt service for long-term infrastructure improvements.

Continue to require 100% reserve drain fields for new development and promote responsibilities of property owners in areas without public sewer. Coordinate Board of Supervisors activities to promote community economic growth and

development with the provision of the ACSA public water and wastewater services necessary to support those efforts.

Continue to use ACSA revenues to match County Board of Supervisors' annual contributions from the General Fund for extensions of public sanitary sewers into previously developed areas of southern Amherst County that have been identified by the Virginia Department of Health (VDH) as being at high risk of private wastewater septic system failure due to age, soil conditions, lot size, or topography.

Objective #3

Continue to participate with other local governments in regional water and wastewater utility planning and participate with those projects that meet future needs.

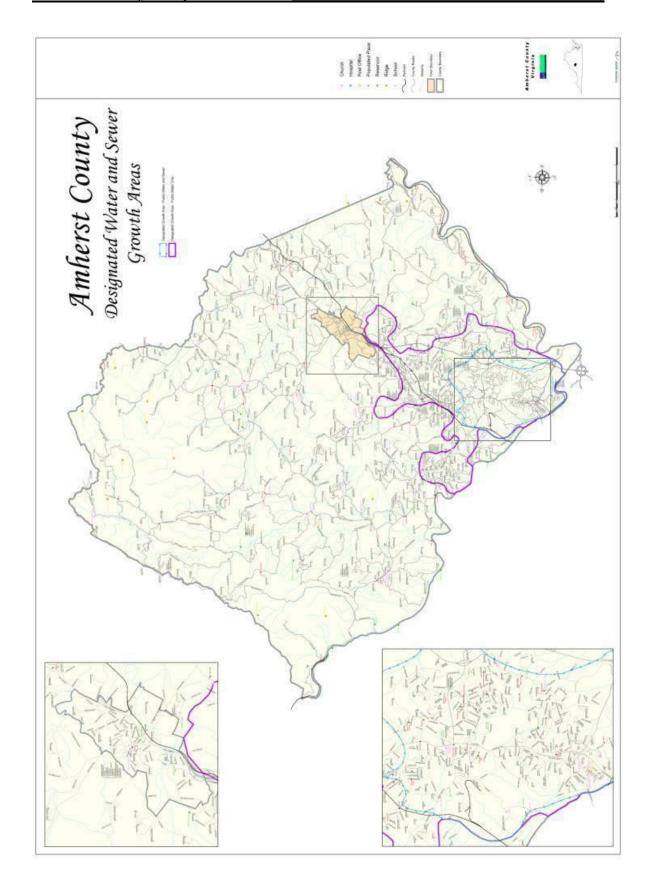
Strategies:

Develop mutually beneficial joint ventures with the Town of Amherst and the City of Lynchburg to interconnect existing and future water and wastewater utilities within the designated growth areas, in ways determined to be desirable and cost effective.

Continue regular meetings of the Directors/Administrators of the Region 2000 water/wastewater utility organizations, to discuss shared services (regional wastewater treatment plant and wholesale water), the rapidly changing regulatory environment, and other matters of mutual concern.

Participate with the Region 2000 Local Government Council and other jurisdictions in the development of a regional water supply plan for Central Virginia.

Implement the County Water and Wastewater Facility Plan.



SOLID WASTE MANAGEMENT

The Amherst County Public Works Department handles all non-hazardous solid waste generated in the County. The facilities consist of a Subtitle D landfill, four green-box rural trash container sites, four recycling drop-off centers, four manned convenience centers with recycling containers, and a closed landfill in post-closure care.







Convenience center located off Coolwell Road

The active landfill consists of approximately 275 acres, which are divided into four sections. Section one houses the current fill area with a footprint of thirty-eight acres (including buffer areas) that has been permitted for four trenches by the Virginia Department of Environmental Quality. At the current rate of receiving 84 tons of waste per day, section one has 23 years of service remaining. Sections two and four are potential fill areas and section three, due to shallow bedrock, can be used as a borrow site.

Solid-waste management is an essential service for residents and businesses in the County. These services are delivered through a public/private partnership as outlined in

the Solid Waste management Plan for Amherst County and the Town of Amherst. The plan was adopted by the Amherst County Board of Supervisors on May 4, 2004, and by the Town of Amherst Council on June 9, 2004. It is the plan of record for the most recent submittal to the Virginia Department of Environmental Quality.

The County encourages recycling by providing containers throughout the County of plastics #1 and #2, cardboard, mixed paper, aluminum cans, steel food cans, newspaper,



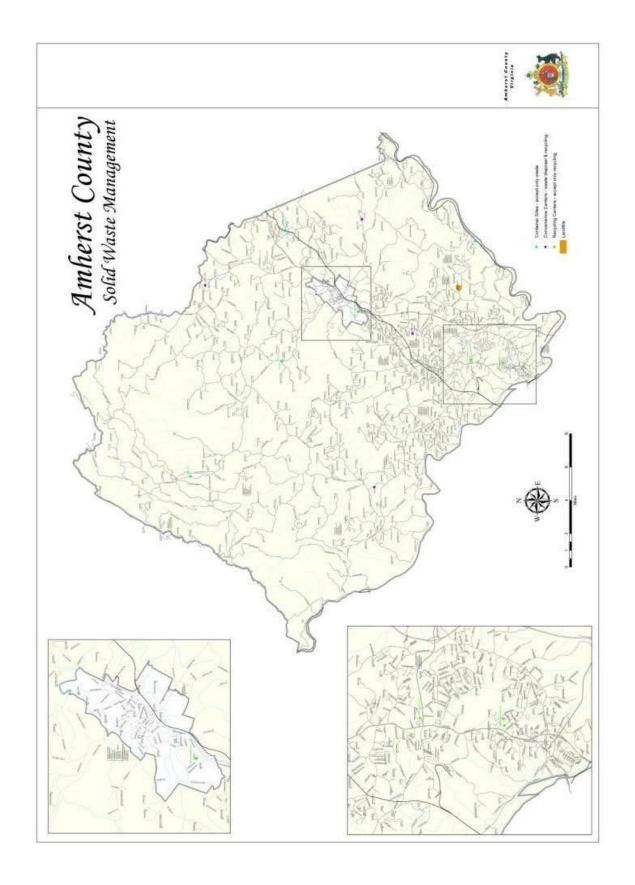
Amherst County Landfill, 2006

and the three colors of glass. At the landfill, residents and businesses can recycle scrap metal, yard waste, and tires. Through partnership with the City of Lynchburg, County residents can now participate in a household hazardous waste program.

Amherst County Comprehensive Plan_

The green-box system of rural waste collection is being phased out and replaced with manned convenience centers. These centers are staffed and provide a means for residential household waste disposal and waste segregation such as: scrap metal, appliances and yard waste and is also furnished with recycling centers, making this a more efficient and environmentally sound way of handling residential waste.

An immediate concern this plan wishes to address is littering and trash accumulation. The County should take necessary measures to discourage both of these practices. Requisite ordinances and enforcement staff may be needed to keep Amherst County litter and trash free.



SOLID WASTE MANAGEMENT GOALS, OBJECTIVES, AND STRATEGIES

Goal #1

Maintain the focus on the County's long-term solid waste management needs.

Objective #1

Maintain enough landfill capacity to handle growth in the County.

Strategies:

Continue to monitor the landfill's capacity and proceed with design and construction at the appropriate time.

Explore other cost sharing or saving opportunities.

Identify alternative future solid waste and collection options.

Goal #2

Reduce County's waste stream.

Objective #1

Continue to implement and explore opportunities to expand recycling programs and increase efforts in waste reduction, sustainable building, and resource conservation.

Strategies:

Encourage residential and business participation in waste reduction programs.

Continue to provide recycling and waste segregation at all convenience centers as site conditions permit.

Promote reuse through waste exchange program, new drop-off opportunities, and second hand outlets.

Encourage "green Procurement" (using recycled materials).

Continue promoting household hazardous substances program with scheduled period for turning in hazardous material.

Consider adding hazardous waste collection capability to the County landfill.

Explore composting on a larger scale and incentives to reduce the amount of organic material disposed.

Provide educational and technical assistance to help businesses and residents reduce waste.

Develop partnerships with other agencies and environmental organizations to maximize the impacts of waste reduction and conservation message.

Consider developing a staffed recycling center in Madison Heights.

Goal #3

Facilitate a clean, safe, and beautiful community.

Objective #1

Work with citizens, businesses, and other agencies to improve litter prevention, beautification, and community improvements.

Strategies:

Monitor the effectiveness and applicability of the existing solid waste and litter ordinances and identify recommendations for improving its effectiveness.

Expand community partnerships to help citizens keep their neighborhoods clean and safe.

Implement the Assign-A-Highway Program.

Expand volunteer outreach, especially to youth.

Encourage Amherst County to participate in the adopt-a-spot program.

Objective #2

Decrease the number of inoperative motor vehicles and junk.

Strategies:

Educate the public to better understand the inoperative motor vehicle ordinance and program.

Strengthen the inoperable motor vehicle ordinance by contracting with a company to remove inoperative vehicles from properties that are in violation of the ordinance.

Participate in the State of Virginia Department of Motor Vehicle reimbursement program.

Enforce the removal of inoperative motor vehicles that are in violation of the Amherst County ordinance.

TRANSPORTATION

Introduction

§15.2-2223 of the Code of Virginia requires the planning commission of every locality to prepare a comprehensive plan for consideration by the governing body and for the governing body of every locality to adopt a comprehensive plan. Localities must review their comprehensive plan and associated transportation plan at least every five years, pursuant to §15.2-2230 of the Code, to determine whether it needs to be updated.

The comprehensive plan must include a specific section dedicated to transportation planning or reference a separate document that serves as the community's transportation plan (§15.2-2223).⁴ The comprehensive plan, therefore, provides policy guidance and criteria for making both land use and transportation decisions and recommendations. This section of Amherst County's comprehensive plan is intended to meet the letter and spirit of Chapter 527 of the 2006 Acts of Assembly.

Linking Transportation to Land Use Patterns and Plans

The efficiency and safety of the County's transportation system is highly dependent upon County land use patterns – existing and proposed. Future County transportation plans should be developed with a full understanding of, and respect for, the County's growth objectives as expressed in this plan. Future land use decisions should be made with consideration of the impact of the land use on the County's transportation system. Linking transportation and land use decisions is a critical component of a community planning program.

Central Virginia Metropolitan Planning Organization


A portion of Amherst County stretching from Madison Heights to the Town of Amherst is included within the boundaries served by the Central Virginia Metropolitan Planning Organization (CVMPO) (the federally-designated transportation planning agency for the Lynchburg urbanized area). The primary activities of the CVMPO are developing and updating the Central Virginia Long Range Transportation Plan, developing and updating the Central Virginia Transportation Improvement Program, and developing and executing the annual Central Virginia Unified Planning Work Program.

⁴ Chapter 527 of the 2006 Acts of Assembly added § 15.2-2222.1 to the *Code of Virginia*. The amendment establishes procedures by which localities submit proposals that will affect the state-controlled transportation network to the VDOT for review and comment. The chapter also directs VDOT to promulgate regulations to carry out the provisions of the statute.

Development of Amherst County's Transportation Network

The James River facilitated the settlement of Amherst County in the eighteenth century and linked it to eastern markets. In 1832 the James River and Kanawha Company was incorporated to construct a more advanced canal for most of the length of the river above Richmond with the ultimate purpose of linking to the Kanawha (New) River and the Ohio River basin. The canal entered Amherst County at its eastern tip and crossed the river to the Campbell County side near Joshua Falls. That allowed direct service to Lynchburg on the south side and avoided the bluffs at Madison Heights. The course then continued upstream from Lynchburg through Bedford County before crossing back to the Amherst side near Rope Ferry/Snowden. The company constructed a number of massive stone locks in the County as well as aqueducts to carry the canal across creeks.

Nearby Lynchburg was a rail hub by the midnineteenth century; the Virginia and Tennessee Railroad constructed its eastern terminus in the city in 1850 and by the end of 1852 had trains running as far west as Salem. Whereas Amherst County indirectly benefited from the Virginia and Tennessee and another antebellum line that



Lynch's Ferry Road in Old Madison Heights before and after state aid improvements ca. 1907 (photo credit: Virginia Transportation Research Council)

connected to Lynchburg, the Southside Railroad, the County was directly served by the Orange and Alexandria Railroad, which was completed through the County in 1860 to link Charlottesville and Lynchburg. The Orange and Alexandria eventually became part of the Southern Railway and is today a link in the Norfolk Southern system.

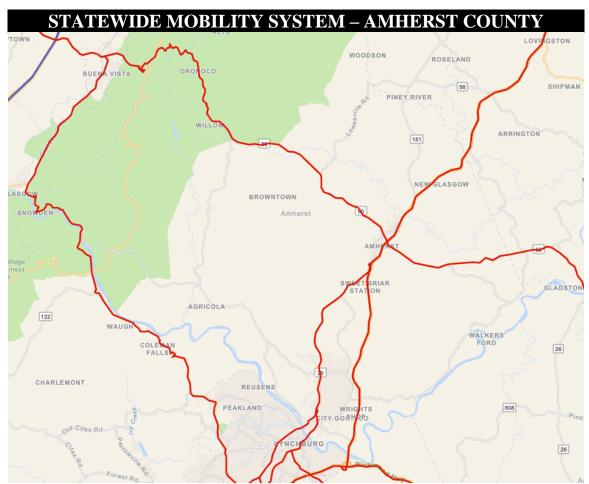
Roads were an important component of local transportation networks and they improved in quality with the creation of turnpike companies in the antebellum period. Amherst County was a leader in the better roads campaigns of the early twentieth century. By 1910-11, at the dawn of the Automobile Age, it had funded the construction of twenty-two miles of macadamized roads. A nationally significant highway construction project to affect the county was the building of the Blue Ridge Parkway in the 1930s and connected the Shenandoah and Great Smoky Mountains national parks.⁵

_

⁵ Excerpted from "Amherst County Historic Resources Survey Report" by HistoryTech and Landmark Preservation Associates, 2010.

Transportation Network Inventory & Existing Conditions

The Statewide Mobility System (SMS) is a highway system of statewide significance that represents the base system for planning improvements to highways and other models. The SMS is comprised of routes from the National Highway System (NHS), the Strategic Highway Network (STRAHNET and STRAHNET connectors), intermodal connectors, hurricane evacuation routes, multilane primaries that provide regional connectivity and other primaries that serve as vital links between jurisdictions. The SMS identifies highway facilities that are essential to the movement of people and goods, ensuring that all regions in Virginia are reasonably accessible by a single highway system. The SMS is a major component of Virginia's statewide transportation planning efforts, including the State Highway Plan and Vtrans2040.



The Statewide Mobility System (STRAHNET and NHS Routes) provided by VDOT: http://vdot.maps.arcgis.com/home/item.html?id=6476b4ca05bf45d68dbc8e6b021eaf25

Amherst County is served by two arterial highways: U.S. Routes 29 and 60. U.S. Route 29 is a multi-lane highway passing from Baltimore, Maryland, through Amherst County and southward to Lynchburg, Danville and on to Pensacola, Florida. Just south of the James River, Route 29 intersects with U.S. Route 460, a major east-west highway. Route 29 intersects with Interstate 64 approximately 50 miles to the north of Amherst County. The U.S. Route 29 bypass travels along the eastern edge of the communities of Madison Heights, Monroe, Sweet Briar, and the Town of Amherst.

U.S. Route 60, a two-lane roadway through the County, is an east-west highway stretching from the Atlantic Ocean at Virginia Beach to the Pacific Ocean at Los Angeles. Route 60 provides both a direct route of travel from Amherst to the state capital in Richmond to the east as well as to westward to Interstate 81, a north-south interstate that passes through the Shenandoah Valley. U.S. 60 intersects with the Blue Ridge Parkway at the crest of the Blue Ridge Mountains in the western portion of the County.

U. S. Route 29 is a part of the National Highway System (NHS) as designated by the Congress of the United States. This designation stresses the importance of NHS highways to the economic and defensive well-being of the nation. Interstate highways are now classified as a sub-group of NHS highways.

The **U.S. Route 29 Bypass** (also known as the Madison Heights Bypass or Monacan Parkway) in Amherst County was completed in 2005. Extending from the James River on the south to the Southern corporate limits of the Town of Amherst, this new four-lane divided



The U.S. 29 Bypass and Monacan Bridge looking northward to Amherst County (photo credit: D. Allen Covey, VDOT)

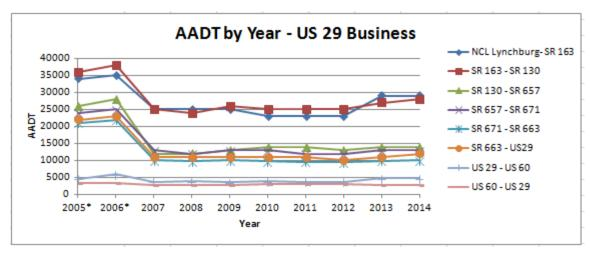
highway provides quick and easy access to the central portions of Amherst County and points north along Route 29. Users of this new highway are able to avoid the commercial development and periodic traffic congestion in southern Amherst County along Route 29, specifically in the Madison Heights area of the County.

Figures 8 and 9 show changes in daily traffic volumes along the U.S. 29 corridor in the southern half of Amherst County due to the construction of the bypass. Traffic volumes along U.S. 29 Business decreased by approximately 42% following the construction of the bypass, but have since increased by 12% from 2011-2014. The core of the bypassed business highway (from Route 163/S. Amherst Highway to Cedar Gate Road), which includes the majority of the commercial development in the area, has enjoyed a slight rebound in traffic volume over the past five years, while volumes along the limited access portion of 29 Business (Route 163 to the James River) and the more rural sections including Monroe and Faulconerville have remained stable. The increase along the commercialized segment of the corridor is likely due to local business traffic returning to

the area because of eased congestion. Other than the construction of the bypass in October of 2005, the only other significant outside force that might affect traffic along this corridor was the "Great Recession," which spanned from December of 2007 to June of 2009 but the traffic volume data does not indicate any ill effects due to this event.

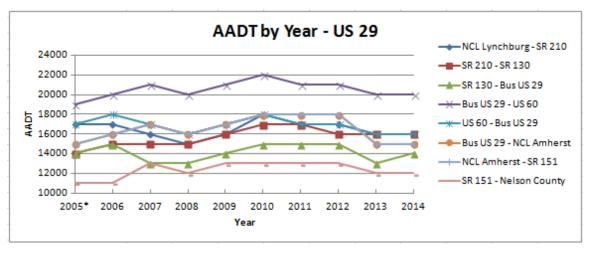
While traffic volume increased slightly (by 8%) following the completion of the 29 Bypass in 2005, the section of 29 Business affected by the bypass is making a comeback, with traffic volumes somewhat increasing since the initial reduction due to the bypass. Traffic volumes on the 29 Bypass have since decreased (by 9%) from 2011 to 2014. Overall, vehicular traffic along the U.S. 29 corridor (including both roadways) in southern Amherst County has remained fairly constant in recent years.

The new Route 29 provides opportunities for economic development, particularly at the new interchanges with Route 210 and Route 130 and at its northern terminus south of the Town of Amherst. The future land use map contained in Chapter VI of this plan designates the Route 210 and 130 interchanges as suitable locations for commercial development. Specific land uses identified as part of this planning process include hotel, restaurant, and other service uses.



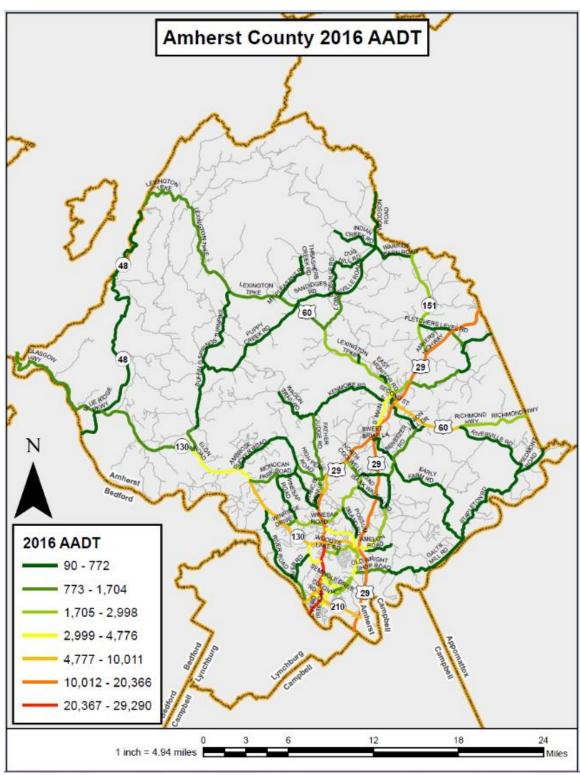
^{*}Bypass opened completely in 2005, 2006 data questionable

Figure 8: Table showing Average Annual Daily Traffic (AADT) for U.S. 29 Business (as currently designated, from the County Line [CL] at the James River northward to its junction with the 29 Bypass AND/OR Amherst Town limits) between 2005 and 2014. Source: VDOT Average Annual Daily Traffic by Jurisdiction, www.vdot.virginia.gov.



*Bypass opened completely in 2005

Figure 9: Table showing Average Annual Daily Traffic (AADT) for U.S. 29 Bypass (from the James River northward to its junction with Patrick Henry Highway at the Nelson County Line). Source: VDOT Average Annual Daily Traffic by Jurisdiction, www.vdot.virginia.gov.



AADT provided by VDOT: http://vdot.maps.arcgis.com/home/item.html?id=cd4d084cccc84cea9e77a08e3de20fa2 AADT database: http://www.virginiadot.org/info/2016_traffic_data_by_jurisdiction.asp

Virginia Primary Route 130 connects Madison Heights in Amherst County with Natural Bridge in Rockbridge County, and passes through the communities of Winesap, Elon, Agricola, and Naola. This roadway serves as the primary access corridor for residents and businesses in the southwestern quadrant of the County, and intersects with the Blue Ridge Parkway near the Otter Creek Campground. Between Snowden and the Rockbridge County line, the highway also carries the designation of U.S. 501. Route 130, also known as Elon Road, is one of the region's few official Virginia Scenic Byways (although Route 622 is classified as a Scenic Road). Route 130 also serves a substantial amount of tractor trailer traffic between U.S. Route 29 and I-81.

Other Virginia Primary routes in Amherst County include **Route 151** (Patrick Henry Highway), which runs through the community of Clifford, **Route 163** (Amherst Highway), which skirts Old Town Madison Heights and connects with Lynchburg's Fifth Street at the James River, and Virginia Primary **Route 210**, a limited-access extension of Colony Road that connects to the U.S. 29 Bypass.

The Blue Ridge Parkway is a National Parkway and All-American Road which traverses the Blue Ridge Mountains for 469 miles between Great Smoky Mountains National Park and Shenandoah National Park. The federally-maintained roadway snakes in and out of Amherst and Rockbridge Counties after it crosses the James River at Snowden and before it enters Nelson County to the north.

All of the other Amherst County roadways except for those mentioned above are state secondary roads, frontage roads, or privately-maintained streets.

The table at the end of this section lists all of the road segments in Amherst County that are classed as "collector" and "arterial" roadways. 2011 traffic counts (Annual Average Daily Traffic or "AADT") have been provided for each segment. For the segments that are designated as U.S. Highways and Virginia Primary Routes, traffic counts for 2005 have been included as well as the percent of change (if any) between 2005 and 2011.

Corridors of Statewide Significance

(From Office of Intermodal Planning and Investment, 2035 VTrans)

Genesis and Definition

What are now referred to as the "Corridors of Statewide Significance" were originally introduced as part of the VTrans2025 effort as Multimodal Investment Networks (MINs). These MINs were to be a focus of statewide investment. Eleven MINs were identified throughout the Commonwealth of Virginia and were defined as multimodal networks. It was envisioned that high priority multimodal projects within these corridors would be given increased consideration over single-mode solutions in modal plans.



VTrans 2025 introduced 11 transportation networks identified as "Corridors of Statewide Significance" (CoSS), including the U.S. 29 or "Seminole Corridor" (shown in blue) through Amherst County. Other nearby corridors include U.S. 460 "Heartland Corridor" (orange) and the I-81 "Crescent Corridor" (yellow).

The Corridors of Statewide Significance (CoSS) are broadly drawn and include other modal facilities, such as highways (e.g., I-81, I-95, U.S. 460, etc.), rail lines, transit services, port facilities, and airports. Parallel roadway facilities are also included in addition to the main Interstate or U.S. Highway (e.g., U.S. 11 along the I-81 corridor and U.S. 1 and U.S. 301 along the I-95 corridor).

House Bill 2019, adopted in 2009, requires that the long-range transportation plan sets forth an assessment of needs for all Corridors of Statewide Significance and that all modes of travel are considered. In the designation of the Corridors of Statewide Significance, the Commonwealth Transportation Board was not to be constrained by local, district, regional, or modal plans. The official definition of a CoSS was defined as thus:

"An integrated, multimodal network of transportation facilities that connect major centers of activity within and through the Commonwealth and promote the movement of people and goods essential to the economic prosperity of the state."

The process of corridor identification included an all-day meeting in 2005 with many statewide participants, including the Multimodal Technical Committee, VDOT transportation planners, Department of Rail and Public Transportation planners, Virginia Department of Aviation planners, Virginia Port Authority planners, Metropolitan

Planning Organization (MPO) directors and planners, and Planning District Commission (PDC) directors and planners. Criteria for identification of the CoSS were developed and applied to corridors throughout the Commonwealth. To be considered a CoSS, a corridor must meet all four criteria.

- Multimodal: The Corridor of Statewide Significance must involve multiple modes of travel or must be an extended freight corridor. Major freight corridors include I-81 and U.S. 460. Additional modes of travel include transit, such as Metrorail along the I-66 corridor; airports, both commercial and general aviation; freight and passenger rail; and port facilities, including the Port of Virginia in the Hampton Roads region and the Virginia Inland Port, located at the junction of I-81 and I-66.
- Connectivity: A corridor must connect regions, states, and/or major activity centers. I-95 is an important multi-state corridor, while others, such as U.S. 58, mostly function within the Commonwealth of Virginia. Some corridors connect cities throughout the state, such as the U.S. 29 corridor, which connects the major Northern Virginia activity center with Charlottesville, Lynchburg, and Danville.
- **High Volume**: The corridor must involve a high volume of travel. This would include all the major interstates through the Commonwealth of Virginia, as well as multiple U.S. Highways.
- **Function**: The corridor must provide a unique statewide function and/or address statewide goals.

The process identified eleven CoSS within the Commonwealth of Virginia, with five corridors mostly defined by Interstates and six corridors mostly defined by U.S. Highways. These corridors were given names separate from the highway facility route number in order to emphasize their multimodal nature. A map of the corridors in the vicinity of Amherst County is shown on the previous page.

The Seminole Corridor

Of the eleven Corridors of Statewide Significance, one, the "Seminole Corridor," runs through Amherst County. This corridor connects the Northern Virginia region to Charlottesville, Lynchburg, and Danville, operating as a parallel option between I-95 and I-81. It runs parallel to the Bull Run Corridor within Northern Virginia, and there are multiple transit options in the Northern Virginia region. In addition, there are Norfolk Southern Crescent Corridor rail lines along the entire corridor, which also provide passenger rail service. There are multiple general aviation and reliever airport facilities along the corridor as well.

Regional Networks

The VTrans2040 plan identifies Route 29 as needing modal choice and reliability due to intermittent delay issues along portions that are not bypasses. Because Route 29 serves both inter- and intra-regional travel markets for freight and passengers, ensuring long-term transportation reliability is paramount to regional economic success.

Another regional need includes enhancing walk-ability and bike-ability by making last-mile connections to regional trails and key activity centers. Connecting existing walkable networks in the region's historic villages and towns to regional trails serves as placemaking infrastructure for emerging employment centers.

Air Service

There are no licensed public airports in Amherst County. However, two airports, one a regional commercial airport and the other a general aviation airport, can be found in the Lynchburg metropolitan area.

Lynchburg Regional Airport is the air service provider for the greater Lynchburg area. The airport is located along U. S. 29 within Campbell County, just outside the City of Lynchburg limits. As of September 2012, the facility has 12 daily arriving and departing flights provided by US Airways Express. The airport is located at the intersection of U.S. 29 and U.S. 460 and is considerably more convenient to access from Amherst County since the U.S. 29 Bypass was opened in 2005. The airport has two runways; one measuring 7,100 feet in length; and the other measuring 3,387 feet. Expanding the capabilities of the airport is currently being considered as a part of long-term facility planning. Lynchburg Regional Airport also provides general aviation and air freight service.

Falwell Aviation, Inc. is a general aviation airport located on U.S. Route 460/29 in the City of Lynchburg. The hard surface runway is 2,900 feet in length and has lights for night landings. The airport is attended from 8:00 A.M. to dusk daily. Repairs, fuel, lodging, and surface transportation are available.

Other nearby airports can be found in Charlottesville, Roanoke, Richmond, Washington, D.C., and Greensboro, North Carolina.

Rail Service

Norfolk Southern's north-south mainline between Washington, D.C., and Birmingham, Alabama, passes through Amherst County. This line serves Clorox with two or three freight stops per week. Many manufacturers in the region use rail as a cost-effective and reliable means of goods transport.

Passenger service within Amherst County was discontinued decades ago, with no prospect of this service being resurrected even though Amtrak, using the Norfolk Southern (NS) mainline, passes through the County. The Amtrak Crescent, which makes a daily trip between New York and New Orleans, may be boarded at Lynchburg or Charlottesville. In October of 2009, additional daily Amtrak service was established in Lynchburg, extending a Northeast Regional line that can take travelers to Washington, D.C., New York, and Boston. In addition to the two Amtrak trains that service Lynchburg, Charlottesville is served by the Amtrak Cardinal, which runs east-west from Washington, DC through Chicago and to the west coast.

Amherst County Comprehensive Plan

Bus Service

Greyhound Bus Company no longer offers passenger service in Amherst County; however, residents may use a primary loading hub in Lynchburg at the Kemper Street Station.

Classification of Roadways

All roadways in Virginia are classified by the geographic area that they serve, as well as their purpose and traffic volume. Most roads in Amherst County are classified as being "rural local," but the County is also home to a number of rural and urban collectors and arterials. Definitions of these classifications are provided below.⁶

Geographic Areas

- **Urbanized** Areas designated by the Census Bureau having a population of 50,000 or more
- **Small Urban** Areas designated by the Census Bureau having a population of 5,000 or more and not part of an urbanized area, also referred to as urban clusters on the maps
- **Rural** All areas not designated urbanized or small urban

Rural Functional Classification System

• Rural principal arterial

- o Serves corridor movements of substantial statewide or interstate travel
- Serves all urban areas of 50,000 and over population and a majority of those over 25,000
- o Provide an integrated network without stub connections

• Rural minor arterial

- o Link cities and large towns (and other generators, such as major resorts)
- Spaced at such intervals so that all developed areas of the state are within a reasonable distance of an arterial highway
- Provide service to corridors with trip lengths and travel density greater than those served by rural collectors or local systems
- Design should be expected to provide for relatively high overall speeds, with minimum interference to through movement

• Rural major collector

- Provide service to any County seat not on an arterial system, to larger towns not directly served by higher systems
- o Link the above to nearby larger towns or routes of higher classification
- o Serve the more important intra-county travel corridors

• Rural minor collector

- o Spaced at intervals, consistent with population density
- Collect traffic from local roads and bring all developed areas within a reasonable distance of a collector road
- o Provide service to the remaining smaller communities
- o Link local traffic generators with their rural hinterland

Rural local

⁶ http://www.virginiadot.org/projects/fxn_class/definitions.asp

- Serves primarily to provide direct access to adjacent land
- Provide service to travel over relatively short distances as compared to collectors or other higher systems

All facilities not on one of the higher systems

Urban Functional Classification System

• Urban principal arterial

- o Serves the major centers of activity of a metropolitan area
- o Highest traffic volume corridors
- o Roads serving the longest trip desires
- Carry a high proportion of the total urban area travel on a minimum of mileage
- o Carry significant amounts of intra-area travel

• Urban minor arterial

- Interconnect with and augment the urban principal arterial system and provide service to trips of moderate length at a lower level of travel mobility than principal arterials
- Include all arterials not classified as a principal and contains facilities that place more emphasis on land access, and offer a lower level of traffic mobility

• Urban collector

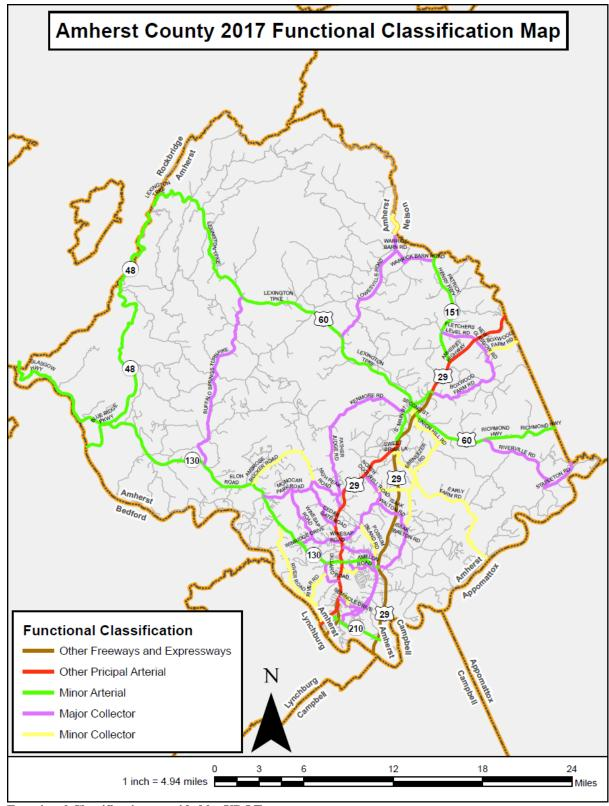
- Provides land access and traffic circulation within residential neighborhoods, commercial, and industrial areas
- Distributes trips from the arterials through these areas to their ultimate destination
- o Collects traffic from local streets and channels it to the arterial system

• Urban local

- All facilities not on one of the higher systems
- Serves primarily as direct access to abutting land
- o Serves as access to the higher order systems
- o Through traffic movement is deliberately discouraged

Table 25: MILES OF ROADWAY BY FUNCTIONAL CLASS

Functional Classification	Miles
Other Freeways and Expressways	21.7
Other Principal Arterial	22.9
Minor Arterial	52.4
Major Collector	102.8
Minor Collector	111.4
Local	688.8
TOTAL	1,000.0

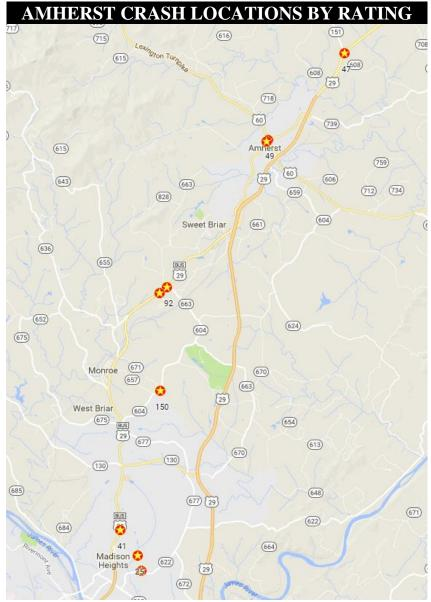


Functional Classification provided by VDOT:

http://www.arcgis.com/home/webmap/viewer.html?webmap=3eca6c9adb6649c988d98734f85baddb

Crash Data

The following map identifies nine crash locations within Amherst County rated within the top 180 crash locations in the Lynchburg District based on Potential for Safety Improvements (PSI). The ratings of these locations (out of 180) are 25, 41, 47, 49, 87, 92, 120, 134, and 150. Of these nine locations, six are located on Route 29 Business, with the remaining three in the Madison Heights area.



Crashes (data is reported from the DMV to VDOT): http://vdot.maps.arcgis.com/home/item.html?id=1c7c9f723d5947c19c0fc34aaa30ff2a Crashes database: https://public.tableau.com/profile/tien.simmons#!/vizhome/Crashtools8_2/Main

FIVE-YEAR CRASH HISTORY SUMMARY TABLES (2012-2016)

Table 26: Five-Year Crash History by Injury Type

Crash Year	Type A Injury	Type B Injury	Type C Injury	Fatal	TOTAL
2012	45	69	27	5	146
2013	26	91	14	4	135
2014	30	85	19	8	142
2015	37	103	17	6	163
2016	29	114	22	5	170
TOTAL	167	462	99	28	756
Percent	22.1%	61.1%	13.1%	3.7%	100.0%

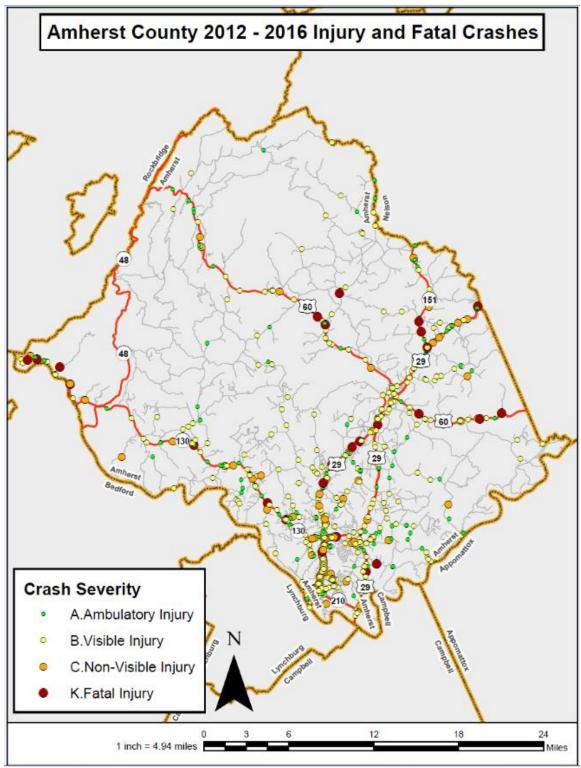
Table 27: Five-Year Crash History by Collision Type

Collision Type	Count	Percent
Roadway Departure	302	39.9%
Angle	156	20.6%
Rear End	148	19.6%
Non-Collision	42	5.6%
Head On	34	4.5%
Sideswipe	28	3.7%
Other	23	3.0%
Pedestrian	11	1.5%
Deer	10	1.3%
Backed Into	2	0.3%
TOTAL	756	100.0%

Crashes (data is reported from the DMV to VDOT):

http://vdot.maps.arcgis.com/home/item.html?id=1c7c9f723d5947c19c0fc34aaa30ff2a

Crashes database: https://public.tableau.com/profile/tien.simmons#!/vizhome/Crashtools8_2/Main



Crashes (data is reported from the DMV to VDOT):

http://vdot.maps.arcgis.com/home/item.html?id=1c7c9f723d5947c19c0fc34aaa30ff2a Crashes database: https://public.tableau.com/profile/tien.simmons#!/vizhome/Crashtools8_2/Main

Amherst County Comprehensive Plan
Note: In the following table, 2016 AADT data and the percent of change between 2011 and 2016 is only provided for Amherst County's U.S. Highways and Virginia Primary Routes.

TABLE 28: ROADWAYS WITHIN THE COUNTY OF AMHERST (FEDERAL AID SYSTEM "COLLECTORS" AND ABOVE)

Route Label	Route Alias	Amherst County/ Town	Link Length	Start Label	End Label	2016 AADT	2011 AADT	% Change from '05
US 29		County	1.09	NCL Lynchburg	SR 210	18000	17000	6%
US 29		County	3.77	SR 210	SR 130	19000	17000	12%
US 29		County	7.15	SR 130	SCL Amherst; Bus US 29	16000	15000	7%
US 29		Town	1.72	SCL Amherst; Bus US 29	US 60 Richmond Hwy	22000	21000	5%
US 29		Town	1.45	US 60 Richmond Hwy	BUS US 29 Near NCL Amherst	18000	17000	6%
US 29	N Amherst Hwy	Town	0.64	BUS US 29 Near NCL Amherst	NCL Amherst	17000	18000	-6%
US 29	N Amherst Hwy	County	1.35	NCL Amherst	SR 151 North of Amherst	17000	18000	-6%
US 29	N Amherst Hwy	County	4.10	SR 151 North of Amherst	Nelson County Line	14000	13000	8%
Bus US 29		County	2.06	NCL Lynchburg	SR 163 North of Lynchburg	30000	23000	30%
Bus US 29	S Amherst Hwy	County	2.20	SR 163 North of Lynchburg	SR 130 Elon Rd	33000	25000	32%
Bus US 29	S Amherst Hwy	County	2.11	SR 130 Elon Rd	05-657 Cedar Gate Rd	13000	14000	-7%
Bus US 29	S Amherst Hwy	County	0.89	05-657 Cedar Gate Rd	05-671 Bruner Rd	12000	12000	0%
Bus US 29	S Amherst Hwy	County	2.42	05-671 Bruner Rd	05-663 Coolwell Rd	9100	9500	-4%
Bus US 29	S Amherst Hwy	County	2.64	05-663 Coolwell Rd	US 29 South of Amherst	11000	11000	0%
Bus US 29		County	1.61	US 29 South of Amherst	SCL Amherst	4500	3800	18%
Bus US 29	S Main St	Town	0.86	SCL Amherst	US 60 Lexington Tpke	4500	3800	18%
Bus US 29	N Main St	Town	1.07	US 60 Lexington Tpke	NCL Amherst	2900	3100	-6%
Bus US 29		County	0.20	NCL Amherst	US 29 North of Amherst	2900	3100	-6%
VA 48	Blue Ridge Parkway	County	2.38	Bedford County Line	SR 130	520	520	0%
VA 48	Blue Ridge Parkway	County	15.86	SR 130	Rockbridge County Line	280	280	0%
US 60	Lexington Tpke	County	9.42	Rockbridge County Line	05-635 Forks of Buffalo	870	780	12%
US 60	Lexington Tpke	County	6.92	05-635 Forks of Buffalo	05-778 West of Amherst	1400	1300	8%
US 60	Lexington Tpke	County	5.30	05-778 West of Amherst	WCL Amherst	2600	2300	13%
US 60	Lexington Tpke	Town	0.44	WCL Amherst	Bus US 29 Main St	2600	2300	13%
US 60	E. Lexington Ave	Town	0.45	Bus US 29 Main St	US 29 By-Pass East of Amherst	6700	7100	-6%
US 60	Richmond Hwy	Town	0.18	US 29 By-pass East of Amherst	ECL Amherst	5900	6000	-2%
US 60	Richmond Hwy	County	0.75	ECL Amherst	05-606 W, Dulwich Dr	5900		
US 60	Richmond Hwy	County	3.29	05-606 W, Dulwich Dr	05-600 Riverville Rd	5900		
US 60	Richmond Hwy	County	4.05	05-600 Riverville Rd	Nelson County Line	2100	1900	11%
US 501, VA 130		County	3.94	Rockbridge County Line	US 501 Near Snowden	2100	1900	11%
VA 130	Elon Rd	County	9.45	US 501 Near Snowden	05-635 Near Agricola	1400	1600	-13%
VA 130	Elon Rd	County	4.08	05-635 Near Agricola	05-652 Elon	3200	3200	0%
VA 130	Elon Rd	County	3.86	05-652 Elon	05-679 Donigan Dr	5900	5700	4%
VA 130	Elon Rd	County	2.10	05-679 Donigan Dr	Bus US 29	6200	6800	-9%
VA 130	Amelon Expressway	County	2.05	Bus US 29	US 29	7400	1700	335%
VA 130	Amelon Expressway Patrick Henry	County	0.48	US 29	05-669	4000	4100	-2%
VA 151	Hwy	County	6.34	US 29 N Amherst Hwy	Nelson County Line	2400	2000	20%
VA 163	Amherst Hwy	County	1.64	NCL Lynchburg	Bus US 29	9700	10000	-3%
VA 210	Colony Rd	County	0.54	SR 163 Amherst Hwy	Bus US 29 Lynchburg Hwy	4400	4300	2%
VA 210	Colony Rd	County	0.19	Bus US 29 Lynchburg Hwy	05-622 CVT Rd	11000	3300	233%

Amherst County Comprehensive Plan

VA 210		County	2.44	05-622 CVT Rd	US 29	6400	1300	392%
US 501		County	0.14	Bedford County Line	SR 130 Elon Rd	1900	1800	6%
US 501, VA 130		County	3.94	SR 130 Elon Rd	Rockbridge County Line	2100	0	
FR 622	River James Dr	County	0.48	Bus US 29; 05-1034	05-1028; 05-1040	710		
FR 623	Landale Farm Dr	County	0.23	Dead End	Bus US 29; 05-671 NORTH	20		
FR 1073		County	0.04	Bus US 29	Cul-de-Sac	3		
FR 1230	Christian Dr	County	0.66	05-672 Riverview Rd	Cul-de-Sac	30		
FR 1231	Styles Rd	County	0.89	Cul-de-Sac	05-622 Galts Mill Rd	30		

Planning Assumptions

Amherst County's population has remained fairly constant over the past three decades, achieving a net gain of roughly 10% since 1980. The majority of residents live in the central area of the County, generally in a swath encompassing five miles to the east and west of U.S. 29. The population is most dense in the areas of Madison Heights, the Town of Amherst, Elon, Monroe, and Coolwell.

Likewise, most of the County's employers are located along this same corridor, with particular focus along U.S. 29 in Madison Heights and the Town of Amherst. Another major employer is located at Riverville in the southeast corner of the County.

Future commercial, industrial, and large-scale residential development in Amherst County will likely be tied to the combined availability of transportation resources (particularly rail and highway) and utilities (including water and sewer). Portions of the southern and central areas of the County are provided with water and sewer service by the Amherst County Service Authority and Town of Amherst Utilities.

Three particular areas of the County with water and sewer availability and ready access to U.S. 29 consist of the interchanges with the Madison Heights Bypass at Route 210 (Colony Road), Route 130 (Amelon Expressway), and the Ambriar vicinity in the Town of Amherst. These areas are likely to see the majority of noticeable growth in the County for the foreseeable future.

Figure 11 depicts the daily volume of traffic in Amherst County over the past ten years. Traffic on secondary roadways has remained almost constant over the period, and is projected to remain constant for the next five years. Traffic volumes on the primary roadways has fluctuated (with a peak in 2005 and 2006, which was probably spurred by curiosity-seekers relative to the opening of the Madison Heights Bypass), but is projected to rise at a modest rate over the next five years. With a few exceptions, the County's existing road infrastructure is likely to provide adequate service well into the future.

While traffic volume (according to VDOT reports) along Route 130 between U.S. 29 and the County Line near Snowden have decreased between 2005 and 2011, citizens have commented that the location, quantity, and spacing of driveway entrances combined with the geometry of the road has led to traffic conflicts. This situation is exacerbated by the volume of tractor-trailer trucks that use the corridor to connect between U.S. 29, Route 501, and Interstate 81. The characteristics that make this a problem for Route 130 also apply to U.S. 60 between the Town of Amherst and the western County line.

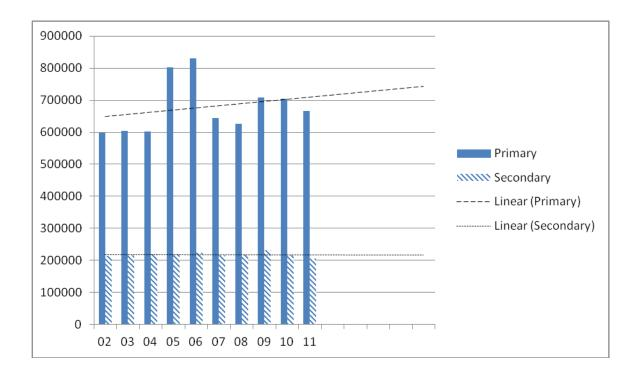


Figure 10: Daily Vehicle Miles Traveled (DVMT) for Amherst County Primary and Secondary Roadways between 2002 and 2011. Linear projections for the next five years are indicated by the black trend lines (source: VDOT)

Assessment of the Multi-Modal Transportation System

Roadways

Amherst County's multi-modal transportation system is functional, and typically performs at a level above that of other localities within the region. Generally speaking, the County's road network provides little difficulty for the average driver. Many traffic issues (primarily congestion-related) were mitigated with the construction of the Madison Heights Bypass.

Bridges

The inspection and evaluation of bridges has been an ongoing focus of VDOT, but has received particular attention in the past several years. In the 2011 update to the 2035 Rural Long-Range Transportation Plan for Region 2000, current bridge sufficiency ratings were reviewed and those structures with a rating of less than 50 were considered deficient and in need of structural upgrade or replacement.

Table 29: Amherst County Bridge Ratings

CONDITION TYPE	COUNT	PERCENT
Good (Rating: 6, 7, 8)	221	69.7%
Fair (Rating: 5)	87	27.4%
Poor (Rating: 4)	9	2.8%
TOTAL	317	100.0%

Table 27 specifically lists five nine Amherst County bridges that are deficient in some manner:

Table 30: Deficient Bridges

Tuble cot Belletelle Bridge		
FACILITY	CROSSING	YEAR BUILT
Elon Road	Pedlar River	1948
High Peak Road	Harris Creek	1995
Wagon Trail Road	Mill Creek	1932
Seminole Drive	Williams Run	1954
Earley Farm Road	Partridge Creek	1932
Love Lady Creek Rd	Pedlar River	1969
Turkey Mountain Rd	Muddy Branch	1992
Lowesville Road	Buffalo River	1938
Cedar Gate Road	Muddy Creek	1980

Pedestrian Facilities

As expected, sidewalks are prevalent in the older and more densely-developed areas of the County, including Old Town Madison Heights. Route 163 (Amherst Highway), has a sidewalk on its east side from its intersection with Main Street to its intersection with U.S. 29 Business. This sidewalk continues along the east side of 29 Business for approximately 2,300 feet before terminating at Seminole Plaza. This sidewalk resumes its northward journey on the western side of U.S. 29 Business, but no crosswalk provides reassurance to pedestrians traveling this route. The sidewalk continues northward for another 2,800 feet before again terminating and switching back to the east side of the major road, which consists of four traffic lanes with a central turn lane. After returning to the east side of the road (with no crosswalk), the sidewalk proceeds northward about 500 feet before reaching its terminus.

From this point (near the intersection of Dillard Road and 29 Business), a defined foot path follows the east side of 29 Business for approximately 3,600 feet before reaching another sidewalk at Woody's Lake Road. This sidewalk runs about 3,800 feet north, passing the Walmart and Amelon shopping centers before terminating just north of Amer Circle and Amelon Elementary School.

Bicycle Facilities

Cycling is becoming popular in Amherst County, with particular corridors (such as River Road) seeing frequent use by individuals and groups riding for recreation. The elements that make certain rural roadways attractive for bicyclists (low traffic, moderate terrain, beautiful views) can also create vehicle to bicycle conflict, particularly involving speed differential. "Share the Road" signs have recently been installed on River Road to remind drivers that a slower-moving cyclist could be just around the next bend in the road.

Bicycle use on roads is an appropriate, expected, and legal transportation mode. The only exception is in specific locations where bicycle use is stated as illegal, these locations are in general along high-speed, limited-access highways (such as U.S. 29 Bypass and the Lynchburg Expressway). While almost any road may be used by cyclists for transportation purposes, there are a number of key obstacles that limit comfortable transportation use by most cyclists. Most of these obstacles are related to safety and cyclist vulnerability by traveling on the same grade surface as motorized vehicles.

Below is an overview of the more common obstacles faced by cyclists when traveling along the road network. Addressing solutions to elevate these conditions through design and education is crucial in creating an atmosphere that supports a safe and efficient bicycle transportation network. The most common obstacles faced by bicyclists include:

- Not enough separation from motorized vehicles/effective width available for bicyclists;
- Speed of traffic along road
- Volume of vehicles along the road
- Surface conditions of the pavement along the road
- Existence of parking along the road
- Amount of large vehicles/trucks that travel along the road
- Lack of motorist and cyclist education on each others' rights and practices

The difference in the physical characteristics and bicycle knowledge of potential cyclist, variation in facility condition, and cyclist obstacles highlight the need to implement the physical and programmatic solutions necessary to create a safe bicycle network.

Currently within Amherst County, there exist very few examples of specific on-road accommodations, such as signage, marking, or specific designated lanes, designed to alert motorists to anticipate cyclists or to provide cyclists specific riding guidance. While the use of bicycles along the road network has increased greatly, the safety for area cyclists and motorist is compromised by a combination of lack of road accommodations and limited cycling education of some motorists and cyclists. Some of these conflicts can be avoided by the use of existing (or creation of new) educational programs and materials that focus on road rules, safe behaviors, and road responsibilities of cyclists, motorists, and pedestrians.

Recommendations

The County's major highways provide vital community access. Maintaining the efficiency and character of these highways is of critical importance. The County should continue to evaluate all development proposals along these primary corridors to ensure that new development does not negatively impact the safety, efficiency, or aesthetics of these important routes. Maintenance and enhancement of these highways will require a partnership with the Virginia Department of Transportation and adjoining land owners.

The County's major highways, Routes 29, 60 and 130, are important transportation corridors within the County. These corridors allow for the efficient movement of people and goods, and thus are critical to the County's economic health and quality of life, and also serve as gateways into Amherst County and surrounding communities. Visitors' first impressions of the County are developed partly on the basis of the function and appearance of these corridors.

Maintaining and enhancing traffic flow within these corridors is of crucial importance to the County. Future development along these corridors should be designed to ensure that it does not impede or further restrict traffic flow. In this regard, access management is very important. The County should adopt local access standards that meet or exceed VDOT minimums. Minimizing the number of driveway entrances, increasing the distance between new driveway entrances, and minimizing the number of new median cuts and traffic signals all can have a positive effect on traffic safety and traffic efficiency.

From an aesthetic perspective, signage, landscaping, building character, and scale all can influence the visual qualities of these important corridors, and define the quality of Amherst County's gateways. Recent changes to the County's zoning ordinance pertaining to commercial landscaping and signage have positively influenced the character of new development in the County. Continued equitable enforcement of these provisions is critical. In addition, the County should evaluate the need for more stringent signage and landscaping standards for the more rural portions of the County and develop standards as needed.

Route 29 Bypass

Interchanges along the new Route 29 (Bypass) should increase demand for commercial and other high intensity land uses at these locations. The County should anticipate increased development pressure at these locations and plan for and allow development consistent with this plan and the economic development objectives of the County.

The future land use plan does not designate areas for new commercial development at the northern terminus of this new highway, south of the Town of Amherst. Any new commercial development in this location should be located/concentrated within the Town of Amherst, if it is to be consistent with the Town's land use plan. In addition, the Town and County should jointly coordinate future land use planning initiatives around the town's borders. Not only will this action ensure the optimum use of community services and facilities, but also the development of a land-use pattern consistent with the objectives of both jurisdictions.

Pedestrian Facilities

Sidewalk improvements should be considered along U.S. 29 in Madison Heights, particularly between Dillard Road and Woody's Lake Road as part of an overall desire to create pedestrian connectivity between the intersection of S. Amherst Highway/Lyttleton Lane to the south and the Coolwell Road vicinity to the north. If it is deemed appropriate to maintain the tradition of having a sidewalk on only one side of this road, crosswalks and other protective measures should be added at appropriate locations, as allowed by VDOT policy.

Rural Scenic Corridors

In 2012, the Region 2000 Local Government Council conducted a study of best practices relating to rural scenic corridors within the region. The resulting report made numerous recommendations on evaluating the scenic (visual) as well as cultural (historic) significance of rural roadways. Within Amherst County, six corridors were recommended to be studied further and/or designated as scenic corridors. These are:

• "The continuation of Route 624 to create a loop" (Virginia Outdoors Plan [VOP]). Scenic Corridor Study Editor's note: While detail is not given, this is assumed to be Earley Farm Road in Amherst County, which intersects with Route 622 (Scenic Road) at Stapleton. Route 624 transitions to Higginbotham Creek Road in the Sweet Briar vicinity. This roadway does possess many scenic



Graham Creek Orchard Packing Shed and stone wall along Ambrose Rucker Road (SR 653)

characteristics, although the VOP's mention of a "loop" is not clear.

- State Route 685 (River Road)- Views of James River, Tobacco Row Mountain, historic homes
- State Route 635 (Buffalo Springs Turnpike)- Views of Pedlar River Valley, Pedlar Mills Historic District, communities of Pleasant View and Allwood, mountain vistas
- U.S. 60 (Lexington Turnpike)- between the Town of Amherst and the Rockbridge County line. Mountain vistas, farmland, historic homes, access to National Forest, Blue Ridge Parkway
- State Route 653 (Ambrose Rucker Road)/State Route 636 (High Peak Road)/State Route 643 (Matohe/Kenmore Road)- Between Elon and Town of Amherst through apple orchards, views of Tobacco Row Mountain, Monacan Indian heritage sites, historic homes
- State Route 610 (Sandidges Road) & State Route 778 (Lowesville Road)between U.S. 60 and Amherst/Nelson line. Mountain vistas, historic homes, farmland, access to watershed lakes, Sandidges Historic District, historic community of Lowesville

Traffic Impact Analysis

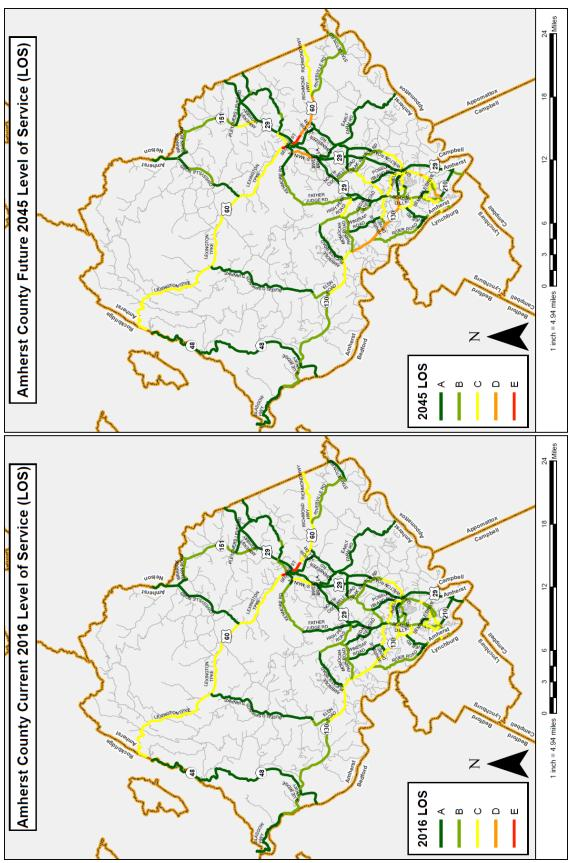
Recent additions to VDOT planning procedures require close co-operation between locality planning commissions and VDOT. Localities will be required to submit certain documentation, as described in VDOT regulations section 24 VAC30-155, for review and comment by VDOT. As part of this coordination, localities are encouraged to submit an information packet, which shows the impact of the development on primary and secondary highways, to VDOT for certain size developments. Part of this package consists of a traffic impact analysis in accordance with procedures defined in section 24 VAC30-155-50C of VDOT procedures. All reviews of significant new developments or requests for rezoning should comply with these procedures. The end result of these procedures should produce a Level of Service calculation per the Highway Capacity Manual (see 24 VAC30-155-90). Development planning by the County should require a minimum Level of Service "C" for affected roads and intersections. Proposed developments, in areas where existing road Level of Service is already level "D" or poorer, should be required to assist in overcoming obstacles to bring the projected Level of Service to at least a level "C".

Developments in Amherst County which fail the Level C requirement should require VDOT/developer co-operation to resolve the traffic problems arising from the new development, so that the Level C service can be maintained.

Level of Service

Levels of service are used as measures of highway performance in transportation planning analysis and help define public policy concerning highway performance. They are also used in traffic impact analyses to determine local traffic of proposed developments. Definitions of level of service differ for intersections and roadway segments, city streets, and controlled access highways. In urban and suburban areas, where intersections are closely spaced, traffic signals usually govern arterial and street capacity. Route 29 business in the Madison Heights area is an example of this situation. Levels of service reflect driver satisfaction with the various factors that impact congestion, including speed, travel time, traffic interruption, safety, and delays. VDOT uses six levels of service to describe highway flow conditions as derived from the "Highway Capacity Manual".

- LOS A: Represents a free flow of traffic with low volumes and high speeds with little or no delays. Drivers are virtually unaffected by others in the traffic stream.
- LOS B: Is in the range of stable flow, but the presence of other users in the traffic stream begins to be noticeable. This level affords above average driving conditions.
- LOS C: Is also in the range of stable flow, but marks the beginning of individual users becoming significantly affected by interactions with others in the traffic stream. This level is normally utilized as a measure of "average conditions" for design of facilities in suburban or rural locations.
- LOS D: Represents high density but stable flow. Speed and freedom to maneuver are severely restricted and the driver experiences a generally poor level of comfort. Small increases in traffic flow will generally cause operational problems.
- LOS E: Represents operating conditions at or near the capacity level. Operations at this level are usually unstable because small increases in traffic flow, or minor perturbations within the traffic stream, will cause breakdowns in flow.
- LOS F: Is used to characterize demand volumes which exceed roadway capacity as complete. Congestion occurs. Under these conditions motorists seek other routes in order to bypass congestion, thus impacting adjacent streets.



Current and future LOS provided by VDOT: VDOT Statewide Planning System (SPS)

Recommended Road & Intersection Improvements

Below is a list of potential road and intersection improvements, a description of action, and the estimated cost (if available). These improvements should be considered by the Virginia Department of Transportation, Central Virginia Metropolitan Planning Organization, and other bodies when crafting future plans; they should also be considered when future developments are built along roads that cannot handle an increased capacity, which may affect the level of service.

Table 31: Transportation Road and Intersection Improvements

Table 31: Transportation Road and Intersection Improvements	7 .65
PROJECT	EST.
NAME & DESCRIPTION	COST
VDOT FY 2018-2023 Six Year Improvement Program (SYIP)	
51353 - Wagon Trail Road - Route 643 Bridge Replacement over Horsley Creek	\$1,700,591
106269 – Banton Lane – Route 824 Resurfacing	\$56,001
106285 – Stove Hill Road – Route 609 Resurfacing	\$126,000
106288 - Strobe Mountain Road - Route 628 Resurfacing	\$180,000
106287 - Pendleton Drive - Route 712 Resurfacing	\$140,000
108934 – Braxton Ridge Road – Route 759 Resurfacing	\$119,999
110262 - Stinnett Road - Route 686 Resurfacing	\$140,000
110241 - Smokey Hollow Road - Route 663 Resurfacing	\$360,000
15125 - Park Lane - Route 602 Resurfacing	\$35,000
15126 - Franklin Creek Road - Route 632 Resurfacing	\$240,000
17950 – Hartless Road – Route 751 Resurfacing	\$250,000
17951 – East Monitor Road – Route 689 Resurfacing	\$240,000
17952 – Tinsley Road – Route 691 Resurfacing	\$220,000
17954 - Muddy Branch Road - Route 692 Resurfacing	\$280,000
17953 – Beck Creek Road – Route 648 Resurfacing	\$332,000
18287 – Wares Gap Road – Route 636 Resurfacing	\$562,000
2035 Virginia Transportation Surface Plan (VTRANS)	
Route 29 (Lynchburg Expressway) from Amherst St to Lyttleton Ln.(.52 mi.) –	\$12,000,000
widening/improvement	
Route 60 (Richmond Highway) from Route 606 to Route 600 (3.29 mi.)- widening/improvement	\$49,837,000
Route 29 (Lynchburg Expressway) Construct interchange at Route 163 to allow all movements.	\$12,000,000
Lynchburg Vision CLRP recommendation.	
Region 2000 2035 Rural Long-Range Transportation Plan (RLRTP)	(2011)
Note: Prioritized as presented in RLRTP	T
1. VA 662/VA 151 (Intersection Safety Deficiency)- Long-term: reconstruct intersection to improve alignment and address geometric and safety issues.	
2. US 60/VA 686 (Intersection Safety Deficiency)- Short-term: add warning signs for approaching	
intersection; Long-term coordinate with Forest Service and realign to form a standard four-leg	
intersection.	
3. US 29/VA 151 (Intersection Safety & Operational Deficiency)- Short-term: consider reducing	
speed limit; Mid-term: apply access mgmt. and consider signalization; Long-term: construct	
interchange.	
4. US 60 (Richmond Hwy.)/Eastern Town Limit Amherst to VA 600- (Segment Safety &	
Operational Deficiency)- Long-term: reconstruct road to address geometric deficiencies (including	
full-width lanes and shoulders).	
5. VA 610/VA 635 North to VA 625 (Segment Geometric Deficiency)- Long-term reconstruct road	
to address geometric deficiencies (10-foot lanes).	
6. VA 635 (Buffalo Springs Turnpike)/VA 636 North to US 60 E. (Segment Geometric	
Deficiency)- Long-term: reconstruct road to address geometric deficiencies (11-foot lanes).	
7. VA 631/US 60 to VA 617 W. (Segment Geometric Deficiency)- Long-term: reconstruct road to	

address geometric deficiencies (10-foot lanes).	
8. VA 617/VA 631 W. to VA 627(Segment Geometric Deficiency)- Long-term: reconstruct road to	
address geometric deficiencies (10-foot lanes).	
9. VA 625/VA 830 to VA 627 South (Segment Geometric Deficiency)- Long-term reconstruct road	
to address geometric deficiencies (10-foot lanes).	
10. VA 627/VA 625 South to VA 778 (Segment Geometric Deficiency)- Long-term reconstruct road	
to address geometric deficiencies (10-foot lanes).	
11. VA 617/US 60 to VA 616 North (Segment Geometric Deficiency)- Long-term reconstruct road	
to address geometric deficiencies (10-foot lanes).	
12. VA 739/VA 608 to VA 708- (Segment Geometric Deficiency) Long-term reconstruct road to	
address geometric deficiencies (10-foot lanes).	
13. VA 708/VA 739 South to VA 610- (Segment Geometric Deficiency)- Long-term reconstruct	
road to address geometric deficiencies (10-foot lanes).	
14. VA 600/US 60 to VA 601- (Segment Geometric Deficiency)- Long-term reconstruct road to	
address geometric deficiencies (10-foot lanes).	
15. VA 604/VA 659 North to US 60- (Segment Geometric Deficiency)- Long-term reconstruct road	
to address geometric deficiencies (including full-width lanes and shoulders).	
16. VA 622/VA 648 to VA 823- (Segment Geometric Deficiency)- Long-term reconstruct road to	
address geometric deficiencies (10-foot lanes).	
17. VA 670 (Isaak Walton Rd./Partridge Creek Rd.)/VA 670 South to VA 604- (Segment	
Geometric Deficiency)- Long-term reconstruct road to address geometric deficiencies (including full-	
width lanes and shoulders).	
18. VA 643/VA 655 to Amherst Western City Limit- (Segment Geometric Deficiency)- Long-term	
reconstruct road to address geometric deficiencies (10-foot lanes).	
19. VA 643 (Wagon Trail Rd.)/VA636 North to VA 655- (Segment Geometric Deficiency)- Long-	
term reconstruct road to address geometric deficiencies (10-foot lanes).	
20. VA 655/Falls Rock Creek Bridge to VA 643- (Segment Geometric Deficiency)- Long-term	
reconstruct road to address geometric deficiencies (including full-width lanes and shoulders).	
21. US 60/VA 600 to Amherst E. Co. Line- (Segment Operation & Safety Deficiency)- Long-term	
reconstruct US 60 to current two-lane roadway standards, with right turn lanes and center left turn	
lanes.	
22. US 29/Northern Boundary of MPO to Nelson Co. Line- (Segment Operation & Safety	
Deficiency)- Long-term reconstruct to four-lane parkway with interchanges.	
Amboret Co. Priorities Pagion 2000 2035 Purel Long-Panga Transportation	Plan (2012)

Amherst Co. Priorities – Region 2000 2035 Rural Long-Range Transportation Plan (2012)

Note: In 2011 and 2012, staff from the County of Amherst collaborated with the Region 2000 Local Government Council and VDOPT's Lynchburg District to select from the 2035 Rural Long Range Transportation Plan the most important projects to the County. The selection process allowed for input from local planning and engineering staff, the Planning Commission and the Board of Supervisors. Post-selection, a field trip was conducted to each of the top five sites for evaluation of remedial action (recommendations from these site visits are shown below). The 10 projects in the following list are in prioritized order, and were recommended by the Amherst County Planning Commission on 15 December 2011 and accepted by the Amherst County Board of Supervisors on 6 March 2012. Numbers in parentheses correspond to the priority ranking assigned in the 2035 RLRTP document.

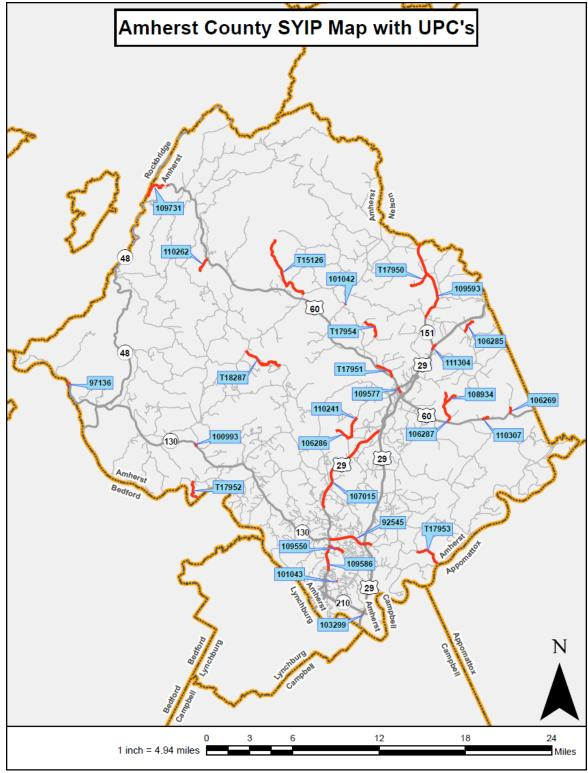
- **1.** (#3) **Intersection of US 29 and US 151**. This intersection is currently being reviewed by VDOT per VDOT staff. Recommended speed reduction and redesign intersection including access by adjoining properties.
- **2.** (#4) Roadway, US 60, east of town limits to VA 600. Recommend signage alert to intersection (US 60 and VA 600) traveling west bound on US 60; widen roadway to 24 feet and improve shoulders.
- **3.** (#1) **Intersection of US 151 and VA 662**. Recommend signage alert of poor visibility on US 151, reconstruct intersection to improve tie-in angle and visibility.
- **4.** (#7) **Roadway, VA 631, from US 60 West to VA 617**. Recommend widen to 20', improve shoulders and place stop sign at intersection of VA 631 and VA 617.
- 5. (#6) Roadway, VA 635, from US 60 West to VA 636. Recommend widen to 22' and improve shoulders.
- 6. (#9) VA 625 from VA 830 VA 627
- 7. (#10) VA 627 from VA 625 South to VA 778
- 8. (#12) VA 739 from VA 608 to VA 708
- 9. (#18) VA 643 from VA 655 to Town of Amherst western limit
- 10. (#20) VA 655 from Fall Rock Creek Bridge to VA 643

Central Virginia Metropolitan Planning Organization Bike Plan (2010)

Ambrose Rucker Road (between Elon Road and Miller Creek), Signed Share Road; Pave Shoulder	
Amherst Highway (between Dillard Road and Richmond Highway), Signed Share Road; Pave	
Shoulder	
Amelon Road (between Elon Rd and Dixie Airport Rd), Signed Share Road; Pave Shoulder	
Colony Road (from Main Street to 29 Business SB Ramp), Signed Share Road	
CVT Road (from Route 210 to Route 334), Signed Share Road; Pave Shoulder	
Dixie Airport Road (from Old Wright Shop Road to Amherst Highway), Signed Share Road; Pave	
Shoulder	
Elon Road (from Bypass to North MPO Boundary), Signed Share Road; Pave Shoulder	
Father Judge Road, Signed Share Road; Pave Shoulder	
High Peak Road (from Route 671 to Route 656), Signed Share Road; Pave Shoulder	
North Coolwell Road (from Amherst Highway to South Coolwell Road), Signed Share Road; Pave	
Shoulder	
North Five Forks Road (from Amherst Highway to High Peak Road), Signed Share Road; Pave	
Shoulder	
Old Town Connector (from 29 Bypass to Route 622), Signed Share Road; Pave Shoulder	
Old Wright Shop Road (from Colony Road to East MPO Boundary), Signed Share Road; Pave	
Shoulder	
River Road (from Elon Road to Amherst Highway), Signed Share Road; Wide outside lane, paved	
shoulder	
South Coolwell Road (from Izaak Walton Road to North Coolwell Road), Signed Share Road; Pave	
Shoulder	
South Five Forks Road (from Amherst Highway to High Peak Road); Signed Share Road; Pave	
Shoulder	
Winesap Road (from Winridge to Amherst Highway), Signed Share Road; Pave Shoulder	
Wright Shop Road (from Route 210 to Old Route 622), Signed Share Road; Pave Shoulder	
Winridge Drive (from Elon Road to Winesap), Signed Share Road; Pave Shoulder	
Region 2000 Rural Scenic Corridors Study	
Creation of a scenic corridor along "the continuation of Route 624 to create a loop" (Virginia	
Outdoors Plan [VOP]). Editor's note: While detail is not given, this is assumed to be Earley Farm	
Road in Amherst County, which intersects with Route 622 (Scenic Road) at Stapleton. Route 624	
transitions to Higginbotham Creek Road in the Sweet Briar vicinity. This roadway does possess	
many scenic characteristics, although the VOP's mention of a "loop" is not clear.	
Creation of a scenic corridor along State Route 685 (River Road)	
Creation of a scenic corridor along State Route 635 (Buffalo Springs Turnpike)	
Creation of a scenic corridor along U.S. 60 (Lexington Turnpike)- between the Town of Amherst and	
the Rockbridge County line.	
Creation of a scenic corridor along State Route 653 (Ambrose Rucker Road)/State Route 636 (High	
Peak Road)/State Route 643 (Matohe/Kenmore Road)- Between Elon and Town of Amherst	
Creation of a scenic corridor along State Route 610 (Sandidges Road) & State Route 778	
(Lowesville Road)- between U.S. 60 and Amherst/Nelson line.	
Region 2000 Comprehensive Economic Development Strategy (CEDS)	(2011)
Industrial Park Location Study on Rt. 210- Additional Industrial/Business Parks study especially	
in the Route 210 area - The project would have a potentially significant impact on the development	
of the Rt. 210 corridor. This would allow developing business and or light to moderate industry easy	
access to the Rt. 29/460 by-pass which would make for a very strong marketing tool. The location is	
very attractive on a regional standpoint and would draw from a regional workforce. With the	
building of the regional jail in this same corridor, many of the needed infrastructure components are	
already in place.	
Amelon Commerce Center Expansion Study- This project is located on the Rt. 130 corridor	
between Business 29 and By-Pass 29. The study would look to show the impact of expanding the	
Amelon Commerce Center which houses light industrial businesses. Infrastructure already exists	
which makes for a very feasible project. This would impact the region by drawing from a regional	
workforce. The study would provide the necessary figures, cost estimates and feasibility of	
expanding in the direction of the by-pass.	
Widening of Old Stage Road to Poplar Grove Golf Community- Old Stage Road is located across	
from the Sweet Briar College main entrance off of Rt. 29 Business. The widening of this road will	

Amherst County Comprehensive Plan

provide a much more convenient entry point into Poplar Grove which would help in attracting	
business/residential growth and facility use. This has a great potential for regional impact as the golf	
course is a nationally recognized facility and once it is established with amenities, could become a	
large tourism draw for Amherst County.	
Access Intersection from U. S. 29 Amherst Bypass to Izaak Walton Road- On/Off Ramps at	
Izaak Walton Road and the 29 By-Pass - Construction of on/off ramps at the intersection of Izaak	
Walton road and By-pass 29 would open the area to future growth potential. It would also provide a	
much needed road access point to the North end of Madison Heights from the by-pass.	
Other Recommendations from Amherst County Planning Commis	sion
Install 3,800 feet of sidewalk on east side of U.S. 29 Business between Dillard Road vicinity and	
Woody's Lake Road	
Woody's Lake Road (682)- Reconstruct 2 lane roadway83 mi.	\$3,354,700*
River Road (Rt. 685)- Reconstruct 2 lane roadway-3.7 mi.	\$6,191,747*
Buffalo Springs Turnpike (Rt. 635)- Reconstruct 2 lane roadway-10.5 mi	\$11,156,302*
Izaak Walton Road (Rt. 663)- Reconstruct 2 lane roadway-4.5 mi.	\$5,020,335*
Winridge Road (Rt. 795)- Reconstruct 2 lane roadway-1.25 mi.	\$1,394,537*
Intersection of 29/Coolwell (Faulconerville)- Traffic Signal	\$251,016*
Intersection of 29/151- Traffic Signal	\$251,016*
Intersection of Amelon (669)/130 connector(Amelon Expressway)/Amelon Circle (Industrial	\$251,016*
Park)- Traffic Signal	
Intersection at Route 130/Hans Hill (1241)- Two left turn lanes	\$557,815*
*Estimates created with 2007 dollars and adjusted for inflation to 2012 (U.S. Bureau of Labor	Statistics Inflation
	Calculator)



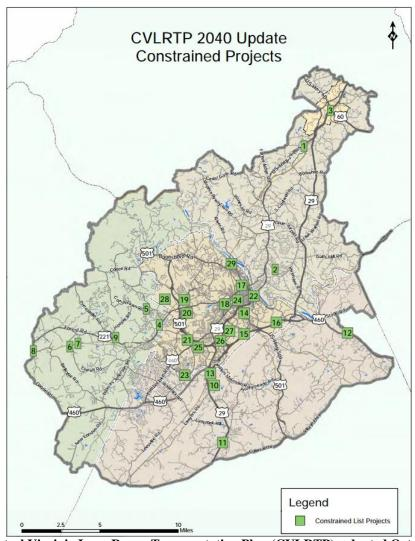
VDOT SYIP provided by VDOT:

http://vdot.maps.arcgis.com/home/item.html?id=1fda8a934fb84ec0be2030d77510f20f VDOT SYIP database: http://syip.virginiadot.org/Pages/allProjects.aspx

The financially constrained transportation improvement project list is limited by a reasonable estimation of future state and local transportation funding sources through year 2040. Once the total amount of anticipated funding has been allocated, the Long Range Transportation Plan (LRTP) is established, and remaining projects fall into the unconstrained, or vision, list. Below are three constrained projects within Amherst County with the associated District map.

Table 32: Constrained Transportation Improvement Projects

Map ID	Jurisdiction	Route #	Project Description	Estimated Cost	Previous Funding	Funding for FY 16 - FY 21	Balance
1	Amherst County	7029	Bus 29- Shoulder Widening	\$3,700,000	\$0	\$3,500,000	\$200,000
2	Amherst County	681	Replace bridge over Williams Run (Fed ID #01524)	\$2,183,000	\$0	\$330,000	\$1,853,000
3	Amherst County		Town of Amherst- Depot Relocation and Renovation	\$1,749,000	\$1,965,000	\$0	-\$216,000

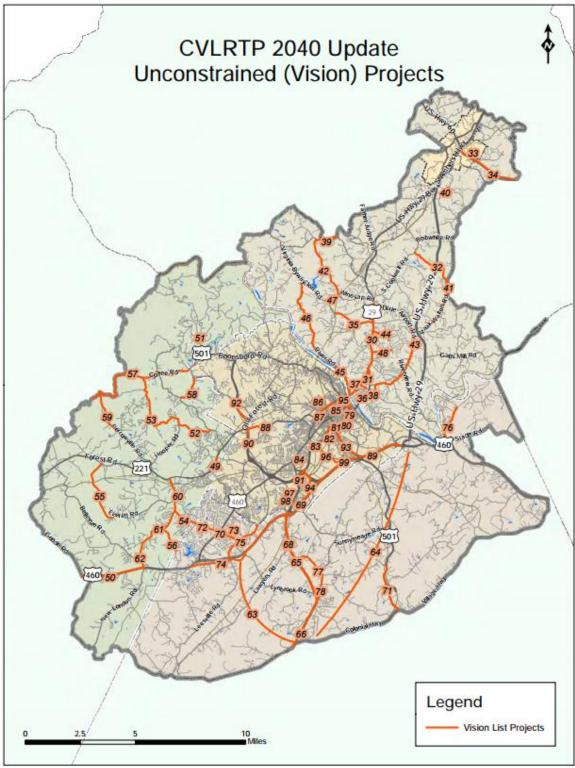


2040 Central Virginia Long Range Transportation Plan (CVLRTP), adopted October 2015 http://www.localgovernmentcouncil.org/transportation-planning/long-range-transportation-plan.html

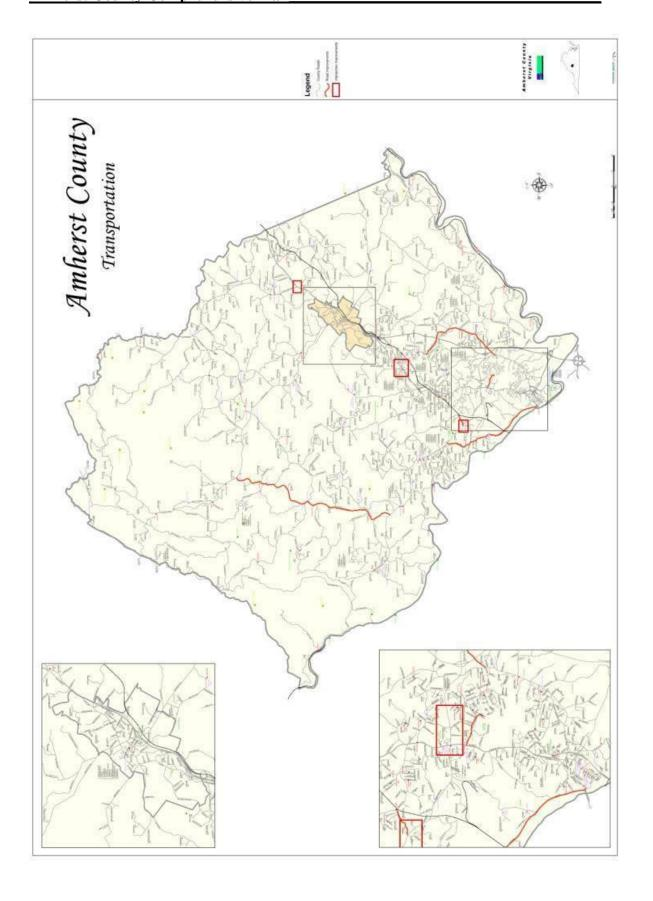
Vision plan projects include future-year transportation improvements that address existing or anticipated needs but cannot be included within the financially-constrained LRTP project list due to funding limitations. As the LRTP is revised regularly and future funding sources are uncovered it is common for previous vision plan projects to move up to the financially constrained list. It is not required, however, that vision plan projects become financially-constrained projects even if additional funding becomes available. Below is the list of vision projects (ranked by priority) within Amherst County with the associated map.

Table 33: Vision Plan Projects

Map ID	Route #	Route Name	From	То	Project Description	Estimated Cost	
30	South Amherst St Amherst (Rt. 163)			S. Coolwell Rd. (Rt. 604)	Traffic Operation/Signal	\$1,625,500	
30	29	Highway South Amherst Highway	Amherst St (Rt. 163)		Coordination Add ramp to complete interchange	\$12,000,000	
36	163	South Amherst Highway	River Rd. (Rt. 685)	U.S. 29 Business	Widen to four lanes with bike lane	\$34,153,000	
34	60	Richmond Highway	Rt. 606W	CVMPO Boundary	Two lane improvements	\$14,904,000	
35	130	Elon Rd.	NS Railroad	South Amherst Highway (U.S. 29 Business)	Widen to four lanes	\$40,556,500	
33	60	Richmond Highway	U.S. 29 Bypass	Rt. 606W	Two lane improvements	\$9,349,000	
38	622	New Wright Shop Rd.	Colony Rd. (Rt. 210)	Dixie Airport Rd. (Rt. 677)	Reconstruct two	\$19,657,000	
32	29	Monacan Parkway	Izaak Walton Rd. (Rt. 663)		New access ramps	\$10,000,000	
44	682	Woody's Lake Rd.	South Amherst Highway (Rt. 29 Business)	End	Reconstruct Roadway	\$7,202,500	
46	685	River Rd.	Rt. 130	NS Railroad	Reconstruct two	\$26,877,000	
45	685	River Rd.	NS Railroad	Rt. 163	Reconstruct two	\$21,459,500	
37	210	Colony Rd.	Rt. 163	Rt. 1034	Two lane reconstruction with shoulder	\$2,815,000	
48		(New Road)	South Amherst Highway (Rt. 29 Business)	Fernwood Dr.	New two lane connector road	\$6,232,000	
43	677	Dixie Airport Rd.	Amelon Rd. (Rt. 699)	Galts Mill Rd. (Rt. 622)	Reconstruct two lane roadway	\$10,255,500	
40	661	Old Stage Rd.	Sweet Briar Ln. Rt. 624)	London Ln.	Two lane improvements	\$2,849,000	
47	795	Winridge Rd.	Rt. 130	Rt. 675	Reconstruct two	\$9,429,000	
41	663	Izaak Walton Rd.	Glade Rd. (Rt. 130)	S. Coolwell Rd. (Rt. 604)	Reconstruct two	\$25,651,000	
39	652	Cedar Gate Rd.	Rt. 657	Rt. 675	Two lane reconstruction	\$6,271,000	
42	675	Winesap Rd.	Rt. 652	Rt. 795	Widen pavement to 22 feet	\$17,671,000	



2040 Central Virginia Long Range Transportation Plan (CVLRTP), adopted October 2015 http://www.localgovernmentcouncil.org/transportation-planning/long-range-transportation-plan.html



TRANSPORTATION GOALS, OBJECTIVES, AND STRATEGIES

Goal #1

Ensure that the County's transportation systems complement desired land uses.

Objective #1

Adopt and implement a future land use pattern that provides for mixed land uses, thus minimizing the mileage necessary to drive to work, school, or businesses.

Strategies:

Incorporate appropriate multi-purpose mixed-use zoning districts into the County's zoning ordinance.

Objective #2

Include VDOT in all stages of the planning process.

Strategies:

Continue to involve VDOT in the County's comprehensive planning, capital facility programming, development code preparation initiatives, and the review of development proposals. Coordinate land-use planning with VDOT 6 year plan and Region 2000 transportation plan.

Objective #3

Seek other funding to assist in development of transportation projects in accordance with the Comprehensive Plan.

Strategies:

Work with the General Assembly to provide for an increased percentage of state transportation funding to be set aside for VDOT to allocate on future transportation projects in support of the County plan.

Goal #2

To improve and preserve the safety, efficiency, and aesthetics of all roads.

Objective #1

Maximize safety at points of access to the County's primary and secondary roads.

Strategies:

Amend the County's zoning and subdivision ordinances to require the construction of service roads in conjunction with new development along primary and secondary highways, thereby minimizing the quantity of new highway intersections. Maximize the appropriate use of "right in and right out" traffic flow designs when reviewing and approving new site designs. Promote the development of new cul-de-sacs to provide access for new larger scale commercial/industrial development along primary corridors.

Objective #2

Improve the safety and aesthetics of certain road corridors.

Strategies:

Reinstall median strip with plantings on Route 29 from Coolwell Road to 29 business exit to Lynchburg. Use roundabouts wherever possible to promote traffic flow and minimize traffic signals. Encourage the appropriate use of traffic calming devices wherever possible. Utilize pullouts for public transport and school bus stops on transportation corridors. Modify codes for parking standards to make commercial lots more efficient and aesthetically appealing. Include Low Impact Development techniques in all road and parking design to minimize environmental impact. For guidance on access management, safety, and aesthetics, refer to the 2002 Route 29 Corridor Management Study.

Goal #3

Promote and develop multi-modal transportation system.

Objective #1

Promote walking and biking.

Strategies:

Plan bikeways and sidewalks when improving or designing roads and public transportation facilities. Consider requiring all new developments along Business 29 in Madison Heights to install sidewalks to improve pedestrian access. Plan trails and bikeways as alternative means to roads. Consider requiring biking or walking trails in new subdivisions.

Objective #2

Promote passenger rail service from Amherst to major metropolitan areas

Objective #3

Promote hiking and biking trails.

Strategies:

Identify and work with surrounding city and County groups. Obtain legal assistance as needed for gaining public ownership of roadbeds. Seek grants for expansion of trails in Amherst County.

Goal #4

Strive to improve on surrounding visual qualities of existing transportation systems and every transportation infrastructure design.

Objective #1

Improve litter control.

Strategies:

Require secured trash loads during transport. Increase enforcement and penalties of litter laws. Promote education in grades K-5. Increase participation in Adopt-A-Highway Program and make the sections adopted small enough to be easily managed. Encourage the development of an "adopt-a-spot" program.

Objective #2

Protect view-sheds along primary corridors.

Strategies:

Promote conservation easements along roads with view sheds.

Objective #3

Improve and strengthen the landscaping ordinance.

Strategies:

Add options to landscaping ordinance to create more variety for property owners. Grant exceptions only in extreme and rare circumstances.

Objective #4

Promote THE LEAF⁷ Program.

Strategies:

Form a volunteer committee of citizens and businesses to plan and raise money for "recognition signs".

Objective #5

Create treescape plans for primary corridors, by-pass and scenic primary corridors.

Strategies:

Apply for Transportation enhancement funds for design and implementation.

Objective #6

Seek funding and grant opportunities through the State of Virginia.

Strategies:

Work with VDOT to increase the percentage of funding for landscaping along road projects.

Goal #5

Increase the use of public transportation by Amherst County citizens.

Objective #1

Provide public transportation service to the Town of Amherst and Sweet Briar College.

⁷ Program adopted by the City of Lynchburg that promotes beautification along the Lynchburg expressway.

Strategies:

In coordination with Greater Lynchburg Transit Corporation (GLTC), undertake a feasibility study of providing transit service to the Town of Amherst and Sweet Briar College.

Use the JAUNT⁸ system or vans for express service to the Town of Amherst and Sweet Briar College.

Objective #2

Expand public transportation service with respect to both hours of operation and route frequency.

Strategies:

Coordinate with GLTC and JAUNT to improve services in Amherst County

Objective #3

Review expansion of taxi service.

Strategies:

Assist in efforts to promote taxi service as an alternative means of travel for those without access to a private vehicle or public transportation.

Objective #4

Promote "Park and Ride".

Strategies:

In coordination with VDOT, promote park and ride opportunities and locate parking for park and ride services in proximity to businesses and shopping.

Objective #5

Market all public transport alternatives.

Strategies:

Support the use of brochures, television, radio, and other marketing strategies to promote the use of public transit.

_

⁸ Jefferson Area United Transportation.

EDUCATION

The residents of Amherst County have access to a wide range of public and private education services ranging from pre-kindergarten programs to university-level institutions. Providing life-long learning opportunities is essential to the sustained development of the County and the overall quality of life for all residents and visitors. This Comprehensive Plan endorses a balanced approach that gives appropriate attention to opportunities in primary and secondary education, higher education, and adult education. In addition, this plan also fully—supports the mission, goals, objectives and strategies of the Amherst County Public School system.

Primary and Secondary Education

Public Schools

Amherst County Public Schools (ACPS) are committed to excellence in education, equality of educational opportunity, and the recognition of each student's learning needs. ACPS currently supports the educational needs of approximately 3,895 students and operates six elementary schools, two middle schools, one high school, and one alternative school. Federal and state funded preschool opportunities are also located at several elementary schools. Map VII shows the location of these educational facilities. ACPS participates in the Central Virginia Governor's School for Science and Technology in Lynchburg, the Central Virginia Community College's (CVCC) Early College program, and the Governor's STEM (Science, Technology, Engineering and Math) Academy in Lynchburg. Eligible kindergarten through 12th grade (K-12) students are also served by a Talented and Gifted Program, the Title I reading program, English Language Learner (ELL) services and comprehensive special education services.

Ever-changing program offerings and program mandates have a direct impact on the adequacy of specific schools and requires continuous evaluation and adjustments. Critical planning factors affecting the efficiency of schools are the total number of students enrolled, the school/grade-specific staffing, required and planned programs and the physical capacity of each school, as well as, the overall resources available to support the system. ACPS is committed to maintaining quality and efficiently run schools through collaborative efforts with the Board of Supervisors, the County citizens and the entire school staff.

Public School Enrollment

Like other rural counties, the enrollment in the ACPS has declined for a number of years due to shifting population demographics and from the impact of economic development shortfalls in the County. State projections for enrollment anticipate a continued decline in school-age population over the next five years. With State funding for the school system directly linked to enrollment, the County has also experienced a decline in overall state funding. Strategic planning and decisions assure Amherst County citizens a quality education for the children of the County. In 2017, a realignment and consolidation of school attendance zones resulted in the closure of one elementary school.

Public School Facilities



Amherst County High School

Buildings and facilities are a critical component of the public educational services provided by the community. ACPS annually reviews its building and support facilities improvement plan, called the Capital Improvement Plan (CIP). In 2016-2017, the County Board of Supervisors, in conjunction with the School Board, secured bonds for a total of \$23 million dollars to modernize and improve the instructional environment of all schools in the division. Projects have included roof replacements, state of the art lighting systems, and a wide range of

electrical and technological upgrades. Air conditioning and heating systems have been replaced and upgraded in all schools. Heightened high speed internet/ broadband services are now provided throughout all schools and offices.

Private Schools

Students from the County attend several private pre-kindergarten schools and one private K-12 school, as well as various private schools in the immediate surrounding area.

Homeschool

The number of children being homeschooled nationally has increased in recent years. This growing trend has also been observed in the County. During the 2016-17 school year there were approximately 161 students being educated at home. Parents or legal guardians choosing to homeschool their children are required by Virginia Code to obtain the approval of the local school board.

Higher Education

The Central Virginia region has a wide range of both public and private higher education opportunities for its residents. Central Virginia Community College (CVCC), a 2-two-year public college, has operated a satellite campus in the Town of Amherst since 2007. A range of coursework is offered at this campus with an emphasis on Early College courses for high school students. Adult education opportunities are also available at this site. The main campus of CVCC is located in the nearby City of Lynchburg where numerous college preparatory courses and vocational certification courses are offered.

Amherst County is also home to Sweet Briar College, a private liberal arts and science school for women that has been in existence since 1901. The college is acclaimed for the strength of its liberal arts offerings and is particularly well-known, both nationally and globally, for its equestrian programs. In 2015, a grass roots effort, led by alumnae and County officials prevented the potential closure of the college due to financial concerns. The college continues to partner with the local community by providing many cultural

and educational opportunities to the public. County residents are routinely encouraged to participate in these opportunities.

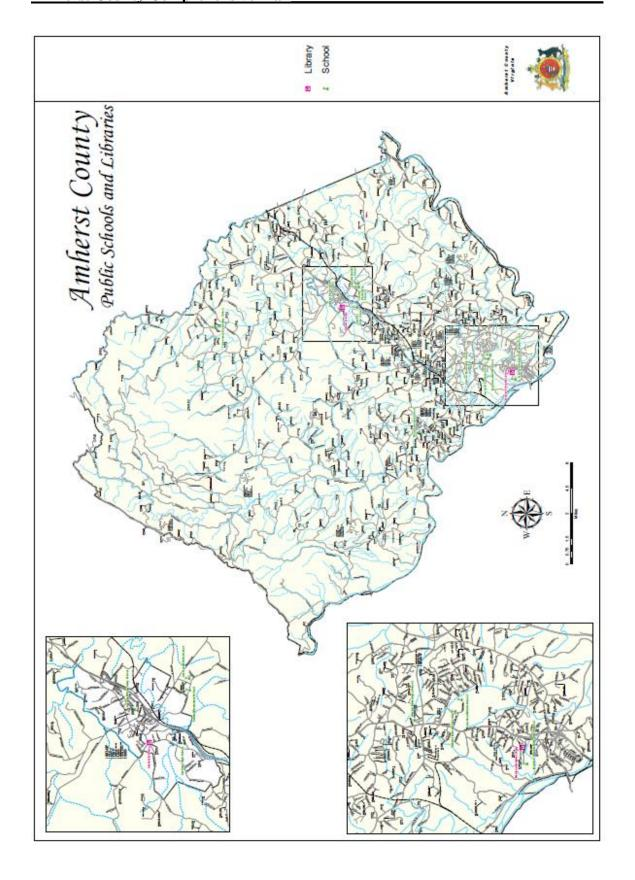
A number of other non-profit colleges and universities operate in the surrounding Lynchburg area including Liberty University, Lynchburg College (soon to be known as the University of Lynchburg), Randolph College, and the Virginia University of Lynchburg.

Adult Education

Adult Basic Education is available through the ACPS system at no charge to qualifying adults. Instructional programs provide basic skills for adults who are performing below the ninth grade level in reading, writing, English, computation, history and other basic skills. General Educational Development (GED) instructional programs and testing are also available through the adult education system.

The Old Dominion Job Corps Center operates a facility in the Monroe area of the eounty County providing no-cost education and career technical training programs for qualifying young people from the ages of 16 to 24. Administered by the U.S. Department of Labor, the Job Corps program is authorized by Title I-C of the Workforce Innovation and Opportunity Act of 2014 (supersedes WIA 1998).

Additional job training opportunities are available through training and skill development services at the Region 2000 Workforce Center located in Lynchburg. The Center provides a broad range of employment services for area employers and potential employees are provided with job-search assistance and various instructional programs to help improve job skills.



PUBLIC EDUCATION GOALS, OBJECTIVES, AND STRATEGIES

The County supports the mission, goals, objectives and strategies of the Amherst County Public School System's Six-Year Strategic Plan.

Mission:

Goal #1: Ensure continuous improvement in student and school achievement.

Objective #1: Strive to continually maintain fully accredited schools with approved curriculums that meet VA Department of Education requirements and are relevant to students' needs, interests, abilities, and goals.

Strategies:

Examine curriculum offerings annually to ensure students are afforded the best opportunities to address their individual interests, abilities, and goals including vocational occupations.

Provide opportunities for students to pursue endeavors during and after their K-12 education based on their learning styles, interests, and preferences. Ensure a strong instructional program in every classroom.

Utilize appropriate programs beyond basic education to meet the various needs of students, to include remedial services, gifted and advanced educational programs, Career and Technical courses, and STEM opportunities.

Maintain the pupil to teacher ratios in compliance with current VA code for Standards of Quality or better.

Objective #2: Hire and retain highly qualified faculty and staff personnel for ACPS.

Strategies:

Work together with the Board of Supervisors to fund competitive compensation, including attractive benefit and wellness packages.

Promote professional development and a wide range of professional learning opportunities for ACPS employees with an emphasis on improving student achievement, professional growth, diversity, and school safety.

Provide and maintain a desirable working environment to attract and retain effective educators and staff.

Recruit and hire quality candidates from diverse colleges and universities to maintain a staff representative of Amherst County demographics

Goal #2: Promote and maintain a safe, clean, inviting, supportive and healthy school environment that is conducive to teaching and learning for all students and staff.

Objective #1: Ensure that all ACPS buildings, facilities and transportation assets are maintained in a safe and operable condition at all times.

Strategies:

Monitor environmental conditions routinely at all ACPS facilities and operations. Maintain indoor-air quality and support equipment in compliance with the appropriate state and federal regulations.

Provide safe, reliable transportation to eligible public school students with reasonable riding times and distances.

Adopt and enforce requisite policies that keep schools safe from all illegal activities per the guidelines of the General Assembly and the Virginia Board of Education.

Review and update on an annual basis the overall capital improvement plan and pursue necessary funding to finance the capital projects/requirements identified in the ACPS Capital Improvement Plan for facilities and transportation.

Goal #3: Strengthen relationships with students, parents, community members and local organizations.

Objective #1: Create collaborative initiatives

Strategies:

Establish standing advisory committees with County resident representatives including; but not limited to, the Superintendent's Senate, a Division-wide Parent Advisory Council, and Student Leadership Councils in order to provide recommendations regarding the ACPS' role in the community.

Support the ACPS business partnership program and internship opportunities for students in the local community.

Objective #2: Improve communication with all stakeholders.

Strategies:

Develop avenues to engage with the community and to promote transparent communication.

Create a vibrant public relations / media presence and utilize various media outlets, such as newsletters and websites, to facilitate collaboration.

Continue to operate collaboratively with County leadership, including the Board of Supervisors.

Goal #4: Expand Opportunities to Learn

Objective #1: Evaluate current initiatives/programs and include additional high-quality learning opportunities that promote lifelong learning.

Strategies:

Seek new partnerships and continue to support effective advanced learning programs for students such as college partnership, laboratory schools, online learning programs, Governor's Schools, CVCC satellite campus, and STEM academies.

Encourage opportunities for parents, students, educators, and community to collaborate in creating innovative instructional programs and spaces.

Support adult education opportunities such as the adult literacy program and GED program.

Expand educational opportunities for students in need of additional support, including available regional programs.

Continue to engage with homeschool or private school families in order to expand learning opportunities.

Continue to participate in continuing education opportunities and initiatives with area four-year colleges and universities.

Engage with two and four-year colleges and universities in the surrounding area to help determine educational needs relevant to the future of Amherst County and its residents.

Strengthen affiliations with local colleges and universities to continue to develop strategic partnerships aimed at fulfilling the needs and development of the local workforce.

PUBLIC LIBRARY SERVICES

The Amherst County Public Library System provides a full range of services for adults and youth. The three primary roles of the Amherst County Public Library, as approved by its Board of Trustees, are the following: provision of general information to all citizens of Amherst County; provision of current topics and titles to meet the recreational, informational, and educational needs of all citizens in various media formats; and provision of resources needed for lifelong learning including literacy. The main library, which includes the system's administrative offices, is located in the Town of Amherst. The system's branch library is located in Madison Heights in the River James Shopping Center.

The collections of the library system include approximately 100,000 items including print books, electronic books, audio books, music CDs, DVDs, online databases, magazines, and newspapers. Public computers are available which offer basic office software, educational games for children, access to numerous databases, and Internet access. Both libraries also offer wireless access for users wishing to use their own electronic devices.

A wide range of programming, classes, and activities designed to promote reading, library use, and general and community information are offered for all ages. Limited homebound delivery of materials is offered for senior citizens and others who cannot visit the library due to physical disability or handicap.

Nearly a third of the residents of Amherst County have library borrowing cards. Other residents attend programs or use materials in the library, but they do not check out materials.

Both Amherst County libraries are open six days per week, including evening and Saturday hours.



Picture: Amherst Library



Picture: Madison Heights Library

PUBLIC LIBRARY SERVICES GOALS, OBJECTIVES, AND STRATEGIES

Goal #1

Promote reading, literacy, and life-long learning for all residents.

Objective #1

Maintain high quality service standards for libraries within Amherst County.

Strategies:

Assess the status of library services in the County.

Develop a comprehensive library services plan.

Objective #2

Ensure access to library services.

Strategies:

Acquire or develop and deliver Internet and computer literacy training and access.

Provide outreach services to those in the community who cannot access the libraries in-person because of disability or other limiting factor.

Provide viable access to electronic information resources to every resident of Amherst County by having fiber optic or greater connectivity at library locations, keeping computers and equipment up to date, replacing slow and non-working equipment, providing technology training to the public, and maintaining a well-trained staff.

Ensure that the information technology remains viable and current.

Objective #3

In collaboration with Amherst County Public Schools, improve literacy and educational achievement rates [e.g., increase the number of Amherst County adults over the age of 25 with at least a high school education from 79.9 percent to 86.6 percent (the state's level) and increase the number of adults with Bachelor's degrees from 16.2 percent to 34.4 percent (state level)].

Strategies:

Design and deliver activities, classes, and programs to promote reading and literacy.

Work in cooperation and conjunction with regional resources to support literacy.

Work in cooperation and conjunction with the public school system and educators to support reading, literacy, and Standards of Learning (SOL) objectives.

Partner with existing County assets (e.g., Sweet Briar College, CVCC, the Job Corps Center) to develop or broaden educational and training opportunities for the citizenry.

Goal #2

Develop non-traditional uses/missions for the library.

Objective #1

Identify opportunities for combined use of facilities.

Strategies:

Provide non-traditional services, fund raising, collections, and resources to meet the needs of the community in which the library is located, as well as the overall needs of the County.

Work in cooperation with County officials to identify and examine the feasibility of non-traditional/combined use facilities and workforce training to support economic development.

Objective #2

Provide efficiently designed library buildings that are of appropriate size with sufficient air control systems to meet user and staff needs while providing expansion space for collections, technology, and other resources according to state recommendations.

Goal #3

Promote the essential role the library plays in improving the quality of life for all residents and County visitors.

Objective #1

Convey, on a continuous basis, the value of available library services and materials.

Strategies:

Utilize both internal and external means, including staff communication, public service announcements, advertisements, electronic means, mailings, and other appropriate methods.

PARKS AND RECREATION

The active and passive recreational needs of Amherst County residents and visitors are met through recreational services and facilities that are provided by a broad cross-section of local, state, federal, and private sector entities. An increasing population with ever-changing priorities and demographic composition requires that our recreational amenities stay current with the needs. We are fortunate in Amherst County to have such a wide range of recreational diversions for the public to enjoy. Those offerings are described below along with the identification of future needs.

Existing Facilities

Coolwell Park

This multi-purpose park comprised of 33 acres provides passive and active opportunities. With picnic facilities, a children's play area, restrooms, lighted all-purpose fields, outdoor basketball courts, picnic shelter, a nature trail, an amphitheater, and an indoor facility used for hobby and craft classes that is available for rent, it is the best equipped facility in the County.

Lake Parks

All three of these lakes were constructed to provide recreational opportunities and to provide as flood control measures. Mill Creek is further distinguished by being a designated future public drinking water supply. Mill Creek also serves as the backup drinking water supply for the Town of Amherst.

Stonehouse Lake Park

Located in the Temperance area of the County, this park is located on a 41-acre watershed lake and is open for fishing only. There is a boat ramp providing access into



the lake (no gasoline-powered boats are allowed.) Other facilities include a covered picnic pavilion, picnic tables, grills, a play area for children, and restroom facilities.

Thrashers Lake Park

Located in the Temperance area, this park rests on a 36-acre watershed lake open for fishing only. There is a two-boat ramp providing access into the lake (no gasoline powered boats allowed). Other facilities include picnic tables, grills, a play area for children, and restroom facilities.

Mill Creek Lake Park

Located in the Temperance area, this park comprises a 190-acre lake. Facilities include a boat ramp, picnic tables, grills, restrooms, and a play area. Like the other two lake parks, gasoline motors are not allowed.

Pedlar Reservoir

Pedlar reservoir was established in 1907 as a drinking water source for the City of Lynchburg. The original water lines conveying water to the city were constructed of redwood. The impounded water covers approximately 125 acres and holds approximately 1 billion gallons. The contributing watershed is 35 square miles in size. The city allows limited recreation by some Lynchburg residents. Several permits for fishing are available daily from the Department of Billings and Collections. The permit includes a fishing license and a boat provided by the City of Lynchburg. Pedlar supplies ninety percent of Lynchburg's drinking water. A recent survey indicated that dredging is not currently necessary (it has never been dredged).

River Parks

Monacan Park

Located on the James River at the end of Route 652 in Elon, Monacan Park is the only public place in the County allowing speed boats and water skiing. Facilities at the park include a boat ramp a small dock for boat access to the river, a covered pavilion, a picnic area, a small play area for children, and restroom facilities.

Riveredge Park

Situated along the James River in Madison Heights across from Lynchburg's riverfront, this park is a work in progress. There exists a boat ramp suitable for backing batteaus into the water and approximately 0.7 mile of shoreline. The County has an approved master plan for park development which includes hiking and biking trails, fishing coves, an existing ferry landing joins with the Lynchburg landing, and a restored building to be used by vendors. It is hoped that the Riveredge Park trail will connect with the James River Heritage Trail. There are plans to provide a pedestrian/bike bridge under the Expressway Bridge which will link the park with Percival Island and Lynchburg's riverfront.

Trails

James River Heritage Trail

This trail system joins with Lynchburg's Blackwater Creek Trail/Riverfront and Percival Island. It crosses over the James River via a former railroad bridge and continues along the former railroad right-of-way for 1.4 miles to the current terminus. The long-term plan contemplates this trail continuing from the terminus, 2.4 miles to another former railroad bridge which crosses the James River into Campbell County. Access to the existing trail is provided by Fertilizer Road.

Virginia Blue Ridge Railway Trail

The former Blue Ridge Railroad provides the basis of this hiking/biking/equestrian trail. It begins in Nelson County at the former depot in Piney River and continues one mile to

the County line where it crosses the Piney River into Amherst. From there it continues another four miles, crosses back into Nelson, and ends in the community of Tye River.

Virginia Birding and Wildlife Trail

A state-wide system of trails for viewing wildlife includes Amherst County in its "Mountain Phase" of a three phase trail system. Maps that indicate where the various trails are located can be obtained at the County parks and recreation office.

Appalachian Trail

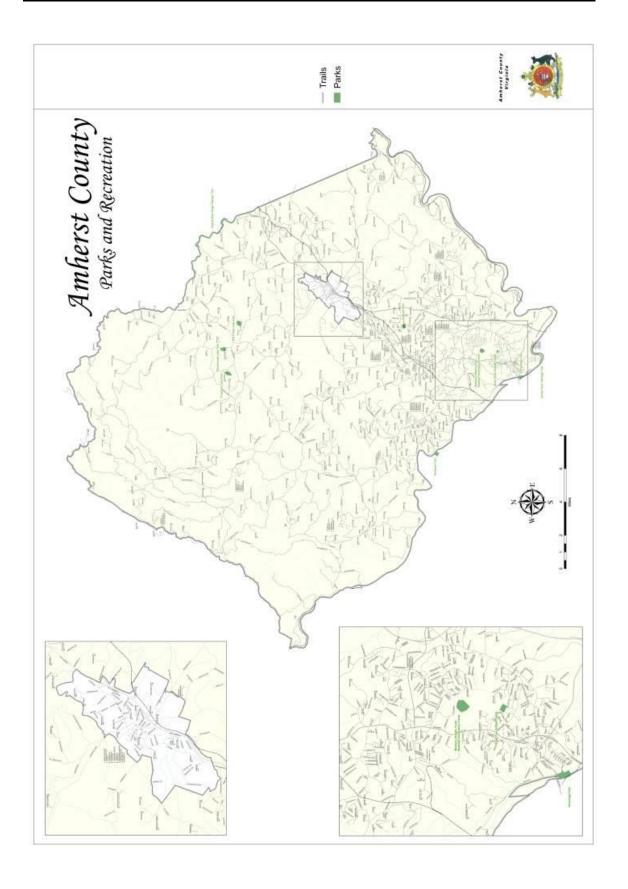
Approximately 25 miles of this nationally-recognized trail passes through Amherst County.

National Forest

The County has approximately 38,000 acres of the George Washington National Forest situated within its borders. It is predominantly in the northwest part of Amherst County. A subset of the national forest is 7,600 acres; it is designated as the Mount Pleasant National Scenic Area. Outdoor recreational opportunities such as hiking, biking, observing scenery, hunting, fishing, and camping abound in these areas.

Athletic Organizations

The County Recreation Department sponsors multiple youth sports. Seasonally, soccer is offered in the fall for children ages 4-18; basketball is offered in the winter for ages 7-17; soccer is also offered in the spring, for ages 5-12. Nonprofit groups also sponsor activities. Dixie Youth Baseball organizes baseball and owns and/or operates several ball field complexes. Dixie Youth Girls Softball organizes softball and operates a softball complex. The Youth Football Leagues organize football and cheerleading and operate football fields.



PARKS AND RECREATION GOALS, OBJECTIVES, AND STRATEGIES

Goal #1

Provide adequate and varied activities/programs/services to satisfy the needs of the residents of and visitors to Amherst County.

Objective #1

Prepare and implement a comprehensive plan for park and recreation facilities and programs, including a plan for greenways (land for recreational use) and blueways (designated waterways for recreational use) within the County.

Strategies:

Research and secure Federal, State, and private grant funding as may be appropriate.

Work in partnership with surrounding communities to promote improvements in parks and recreation facilities.

Consider developing water recreation facilities such as lake swimming, a swimming pool, and a spray park.

Consider developing more indoor and outdoor soccer fields and indoor and outdoor basketball courts.

Consider facilitating the development of a YMCA.

Consider multiple uses of future land acquisitions.

Goal #2

Maximize utilization of parks and recreation services for all ages.

Objective #1

Promote the year round use of public facilities for recreation.

Strategies:

Improve access to services and improve identification of destination points throughout the County.

Create a communications plan and implementation strategy to promote tourism.

Advertise the park and recreational assets of the community, including the County's walking and biking trails, in pamphlets identified in the communications plan.

Develop facilities and programs that have multiple users, such as parks and school sites sharing facilities, especially for new school expansions.

Objective #2

Protect natural resources while promoting public access.

Strategies:

Work in cooperation and conjunction with environmental groups within the County to protect and enjoy the natural beauty of the County.

Promote environmental education programs.

Goal #3

Include future sites in the County's capital improvement plan.

Objective #1

Identify potential sites.

Objective #2

Identify primary, alternative, and supplementary funding sources.

LAW ENFORCEMENT

The Amherst County Sheriff's Office is the principal law enforcement agency in the

County. Its approximately 60-person staff provides services to citizens in the areas of field operations (patrol and enforcement), criminal investigations, crime prevention and inmate workforce program. The Sheriff also provides court house security and process serving services. Facilities used by the Sheriff's Office include the main administration and jail building in the Town of Amherst and two unmanned satellite offices in Madison Heights. These are located at Wright Shop Road and Riveredge Park. The Virginia State Police assign ten officers to highway patrol. They are also involved in criminal investigations. The division headquarters for Amherst-assigned State Police is located



in Appomattox and their local area office is in the Town of Amherst. The Town of Amherst also maintains a police force of five officers. Their office is located adjacent to Town Hall on Main Street in Amherst.

LAW ENFORCEMENT GOALS, OBJECTIVES, AND STRATEGIES

Goal #1

Ensure continuous improvement in the delivery of public safety in the community through proactive law enforcement and judicial administration.

Objective #1

Assess the status of law enforcement and judicial system in the County.

Strategies:

Encourage the sheriff's department to develop a comprehensive plan for law enforcement and the judicial system.

Acquire and maintain appropriate law enforcement resources (staff and equipment).

Promote professional development and training centered on improving public safety.

Obtain federal and state grants to support staff and equipment.

Consider participation in regional activities and authorities to improve upon available resources and assets for service delivery.

Establish and track reasonable response-time targets for law enforcement calls for service.

Ensure sheriff office department communication compatibility with Virginia State Police.

Objective #2

Promote a positive, safe climate for all who come in contact with judicial/law enforcement facilities.

Strategies:

Provide safe and functional facilities for the court system and law enforcement which meet the needs of the community and judicial system.

Consider participation in regional activities.

Regularly assess security needs, trends, and equipment to ensure the County is keeping current and providing the best possible safety to its employees and the citizens they interact with.

PUBLIC SAFETY

The Amherst Department of Public Safety is responsible for operating the 911 communications center, career EMS and fire personnel, fire inspections, fire investigations, Emergency Management, 911 addressing and coordination with state emergency services, protecting against and responding to natural or man-made disasters. The department consists of four divisions: Emergency Management Division, Communications Division, Fire Division, and EMS/Rescue Division. A Public Safety Director, using an Integrated Emergency Management System approach, manages the Department of Public Safety. The Department also coordinates with three volunteer fire departments and two volunteer rescue squads. In addition, EMS providers, cross trained in fire suppression, staff all the volunteer rescue squads twenty-four hours per day, seven days a week with Advanced Life Support personnel and an Emergency Medical Technician providing continuous coverage and responding to over 95% of all EMS calls. In addition, Public Safety staffs one operator at Amherst Fire Department Monday through Friday 7am – 3pm. The dedication and commitment of the volunteers to serve their fellow citizens is the foundation of the County's fire protection. There are three nonjurisdictional fire departments and rescue squads located in Nelson and Bedford Counties that provide first response service to the County. Fire and Rescue stations are located in the Town of Amherst, Pedlar (Forks of Buffalo), Elon, and Madison Heights.

Public Safety Achievements include:

- The purchase of a ladder truck in 2016
- Investment of \$592,000 toward Monelison fire engine in 2017
- New Computer Aided Dispatch (CAD) system in 2017
- Upgraded regional radio system in 2017 (Bedford and Lynchburg also upgraded)
- Replacement of three volunteer ambulances with County ambulances 2016-2017

PUBLIC SAFETY GOALS, OBJECTIVES, AND STRATEGIES

Goal #1

Ensure continuous improvement in the delivery of 911 communications to the community and public safety agencies.

Objective #1

Assess the status of the communications system and personnel to promote an effective network for receiving calls for assistance (emergency and non-emergency) and for dispatching the appropriate resources through a reliable radio system.

Strategies:

Regularly assess trends, staffing, and equipment needs to ensure the County is keeping current and providing the best possible communications systems to the citizens and the emergency responders in the County.

Acquire and maintain appropriate resources to effectively maintain the communications network (staff and equipment).

Consider participation in regional activities and authorities.

Ensure communication compatibility between Public Safety personnel and Virginia State Police.

Objective #2

Establish a South County Government Complex (including a public safety substation) in the southern portion of Amherst County.

Strategies:

Consider identifying a site location and begin preliminary planning for a south County government complex.

Objective #3

Take a proactive or preventative approach to facility safety.

Strategies:

Establish standards for provision of fire protection to be applied to all developments including the structure(s) roads and bridges.

Goal #2

Provide state-of-the-art emergency service facilities and services that keep pace with future growth and development.

Objective #1

Assess status of emergency services in the County and develop a comprehensive emergency service/public safety plan.

Strategies:

Leverage advances in technology to meet state and local requirements.

Conduct regular evaluations of present equipment and technology. Ensure that trained personnel and adequate equipment are available in the event of a natural or man-made disaster by participating in regional disaster simulation training exercises.

Recruit, train, and retain personnel for all areas of public safety.

Consider providing a modern facility conducive to teaching and learning to provide ongoing training to public safety personnel.

Develop County-wide standards for interchangeable equipment and promote cooperation between public safety agencies to make the best use of all available resources and reduce duplication where feasible.

Promote generation of revenue from private and public use of public safety facilities.

Objective #2

Improve response times.

Strategies:

Establish reasonable response-time targets by fire departments and emergency medical services agencies based on the ability in the County.

Utilize advances in technology to meet and improve response times.

Goal #3

Support, embrace, and encourage the tradition of the volunteer system for emergency service provision within the County.

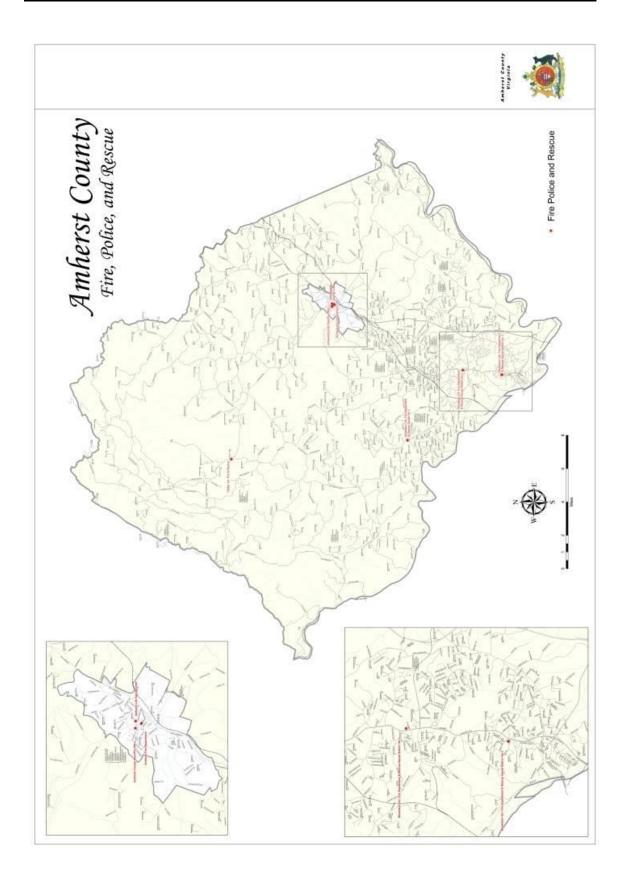
Objective #1

Maintain a strong system of volunteers for emergency response.

Strategies:

Work in conjunction with the local media outlets to promote incentives and opportunities, praise accomplishments, and educate the public on emergency service volunteerism.

Work with the Amherst County Chamber of Commerce to promote the value of volunteering and to identify potential emergency service recruits/resources.



HOUSING

A key measure of every successful County is the health of its housing and neighborhoods. This, in turn, plays an important role in the broader land-use mosaic that defines the community. In addition, housing and neighborhood policies must relate to economic opportunity, education, public safety and transportation. The provision of good housing is tied to good jobs, good schools, a safe community, and quality of life; all of which are desired outcomes of a well-planned county. Safe and decent housing contributes to neighborhood stability and long-lasting communities.

Emphasis placed on housing and neighborhoods in the County planning process acknowledges the fact that 65 percent of the County's \$1,770,407,800⁹ in assessed real estate base is residential. For most homeowners, housing represents the family's largest single financial investment. Housing is an indispensable building block of the economy. It contributes to household wealth, creates jobs, boosts local revenue, adds wages and contributes to taxes.

The promotion of construction and maintenance for affordable housing should be clearly identified for continued growth. Affordable housing should be designated in neighborhoods that promote mass transit, walk able communities, and public services. The Madison Heights area contains a section within the "designated growth area-public water and sewer boundary" which should promote affordable housing.

Good housing and neighborhoods are more than a path to economic prosperity. Decent, affordable, and stable housing have demonstrable positive and stabilizing effects on families with children.

HOUSING GOALS, OBJECTIVES, AND STRATEGIES

Goal #1

To ensure access to safe, comfortable, attractive and affordable housing for all County residents.

Objective #1

Ensure that the identified housing needs of all segments of the County's population are addressed.

Strategies:

Adopt a future land use map that identifies areas for a wide variety of residential housing types and densities.

_

⁹ Figure is from 2014 reassessment data from the Commissioner of the Revenues office.

Attract the supply of high quality, affordable housing for those in the low-moderate income bracket.

Objective #2

Use the County's zoning and subdivision ordinances, the state building code, and enabling legislation as tools to achieve the County's housing goals.

Strategies:

Facilitate enforcement of applicable laws to sustain housing and neighborhood quality and to prevent the effects of blight.

Consider providing resources necessary to more rigorously enforce the County's zoning ordinance.

Amend the County's subdivision ordinance to encourage the use of underground utilities in new residential subdivisions.

Amend the County's development codes to require more open space within new residential developments.

Consider creating and encourage the use of zoning districts that allow and provide incentives for mixed-use developments.

Coordinate the timing and location of capital improvements in neighborhoods as interrelated systems in order to achieve multiple outcomes and advance the strategic goals of the County.

Consider the adoption of enabling legislation (Code of Virginia 58.1-3220 or 58.1-3220.01) to encourage private investment to rehabilitate, renovate, or replace certain residential structures.

Encourage high density residential development in areas served by public sewer and water.

Continue to work with state and federal programs to assist with affordable and safe housing.

Consider revisions to County Code addressing the Landlord-Tenant Act.

SOCIAL SERVICES AND HEALTH CARE

A key measure of every successful county is the health and welfare of its citizens, especially the children and elderly residents. Health and welfare policies are important factors in neighborhood development, economic opportunity, education, public safety, and transportation. The provision of good health, welfare policies, and services are tied to good jobs, good schools, a safe community, and quality of life, all of which are desired outcomes of a well-planned county.

In 2016, the Amherst County Department of Social Services provided \$52,240,766 in services for the residents of Amherst County in the areas of Child and Adult Protective Services, Foster Care, Adoption Assistance, Medicaid, Food Stamps, Energy Assistance Programs, Temporary Assistance to Needy Families, Employment Services, Emergency Assistance, Child Day Care, Auxiliary Grants, Companion Services, General Relief, and Administrative Services.

Good health and welfare polices and services have a demonstrable positive and stabilizing effect on families and children.

SOCIAL SERVICES GOALS, OBJECTIVES, AND STRATEGIES

Goal #1

Ensure that adequate health and welfare services are available in partnership with existing and future health and welfare providers.

Objective #1

To support the continued expansion of health and welfare services in the community.

Strategies:

Collaborate with the Virginia Department of Health, the Amherst County Department of Social Services, the Blue Ridge Medical Center, local hospitals and health and welfare providers.

Work with local hospitals and other health care providers to attract more doctors and dentists into the area.

Support workforce training initiatives aimed at increasing the number and skills of health and welfare personnel in the County.

Goal #2

Continue to assess and maintain the office space requirements for the efficient operation of the Amherst County Department of Social Services. In 2017, additional office space was added.

ECONOMIC DEVELOPMENT

All of central Virginia and Region 2000 specifically have experienced economic growth over recent years. At the same time the shape of economic activity has shifted from one based primarily on manufacturing and agriculture to one based more on higher technology and service oriented-activities.

Accompanying this restructuring in the region, events in Amherst County are also having an impact on economic development. Primary among these are completion of the Route 29 bypass in October 2005, which has bypassed Madison Heights.

With the announced closing of the Central Virginia Training Center in 2020 (the County's largest employer), Amherst County and the region will be losing 1400 jobs and over \$87,000,000 in annual economic activity. To help mitigate the devastating loss of jobs and economic activity, the Economic Development Authority of Amherst County (EDA) conducted an Economic Development Strategic Plan in 2016 that analyzed the County's economy and identified five initiatives for the EDA to implement to help stimulate economic activity, and directly address challenges and opportunities in Amherst County. Economic development is a long-term process, not a one-time event, and the Strategic Plan initiatives are designed to be implemented over 3 to 5 years, and updated annually. The EDA is aggressively working on the Strategic Plan initiatives, as well as working on how to redevelop the Central Virginia Training Center at its best and highest use.

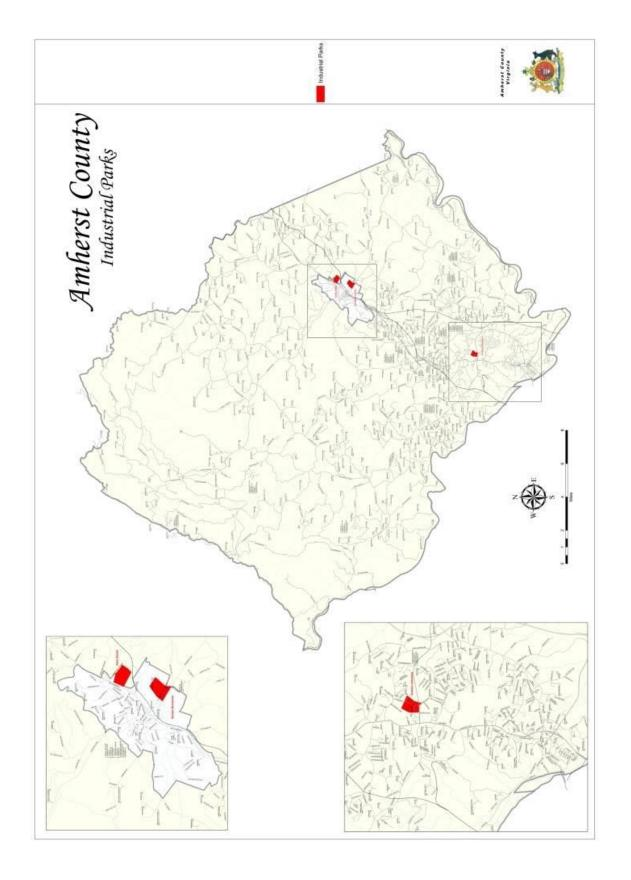
A number of additional actions have been taken to foster economic development in the past several years. Among these has been the establishment of three industrial parks: the L. Barnes Brockman Sr. Park in the Town of Amherst, the Zane Snead Industrial park near the Town of Amherst, and the Amelon Commerce Center in Madison Heights. Additionally, in 2005, the Board of Supervisors created the Economic Development Authority.

While recognizing the shift to higher emphasis on technology and services, it must be recognized that agriculture plays a significant role in the future of the Amherst County economy. The 2012 census recorded the following data on Amherst County Agriculture:

- Number of farms, 426 with a total acreage of 98,966;
- Annual sales of livestock and poultry, \$6,009,000;
- Annual crop sales of corn, hay, nursery products, etc. of \$3,259,000; and
- Amherst County 2013 logging harvest (per Virginia Department of Forestry) \$4,037,724.

In addition to this economic activity, a number of agri-businesses serve farmers, forestry personnel, and suburban residents. Agritourism is growing with vineyards, orchards, and farmer's markets.

This section of the Comprehensive Plan identifies economic development opportunities, introduces impediments to growth, and presents specific actions for dealing with them.



ECONOMIC DEVELOPMENT & TOURISM GOALS, OBJECTIVES, AND STRATEGIES

Goal #1

Develop the capacity, programs, and facilities necessary to attract new business

investment and employment to Amherst County.

Objective #1

Provide a solid structural foundation through updated technology systems, improved and expanded utilities to support new businesses, and business friendly policies and procedures.



Strategies:

Adopt strategies that reflect the regional differences within the County.

Work to expand, develop, and/or maintain community assets that will attract businesses and employees to the County (County water and sewer to industrial parks and other commercial designated growth areas; electricity and other utilities, information technology upgrades to keep pace with industry, high-speed internet access).

Insure that there are agreements in place where the interconnection of the County and Town water systems can be activated expeditiously as necessary.

Connect dead end waterlines in system to provide system loops that produce higher quality, better flow and capacity characteristics for fire protection.

Review and update the water and sewer master plan to assure it is consistent with growth objectives.

Create a climate that is conducive for new businesses. Support business incubators, partnerships, and cooperative arrangements between the County and new businesses. Evaluate and assess County regulations and policies for business friendliness, as well as utility connection fees. Review County zoning regulations and procedures for possible revisions to accommodate appropriate new business entries.

Build community support for the economic development program developed by the Economic Development Authority.

Make the County's natural assets attractive to prospective businesses by improving litter control, working in conjunction with tourism initiatives, and actively promoting economic development (advertising campaigns, economic development initiatives, etc).

Objective #2

Work to diversify the County's economy by focusing on targeted growth industries identified in the 2016 Economic Development Strategic Plan and to be consistent with regional strategies.

Strategies:

The 2016 Economic Development Strategic plan included a Target Industry Analysis that looked at area advantages the County can build upon to expand the economic base. Promising industry sectors for Amherst County are Precision Manufacturing, Plastics and Packaging, Health Care, Retail and Recreation, and Education and Knowledge Services. County now has USDA inspection of meat at Green Valley.

Continue to market through the updated economic development website for target markets, and take periodic marketing initiatives to target companies outlining Amherst County's interest in attracting them and explaining the reasons to consider Amherst County for expansion or relocation.

Insure that the County has the necessary economic development tools (e.g., pricing on Amelon Commerce Center property, assistance programs and site data for private property owners, high speed internet access, technology zones, incentives, website, expedited review procedures, etc.) to be competitive in capturing existing business expansion and attracting new businesses.

Continue to maintain an effective website that assists consultants and companies searching for suitable locations for new facilities.

Foster the continuing development and growth of the Amherst County Chamber of Commerce including the Chamber's operation of the Amherst County Visitor Center.

Maintain and improve Amherst County's roads, water, and sewer infrastructure, with assistance from developer proffers.

Market to attract high-tech, environment-friendly businesses.

Attract healthcare providers to build facilities or provide services within the County.

Embrace our agricultural roots by encouraging agricultural growth and spin off businesses (e.g., wine guild, micro-brewery, veterinarian center, etc.). Producers need USDA inspection for ability to market retail meats at a farmers market.

Add to the inventory and provide infrastructure development tools for publicly and privately owned industrial sites that can accommodate a range (uses/activities and sizes) of employers.

Objective #3

Create space for both large and small businesses to grow. Small business and entrepreneurs is are the bread and butter of Amherst County – 90% of companies in the County employ fewer than 10 people. Twenty-five percent are sole proprietorships. The EDA supports small business growth and connects entrepreneurs to regional resources. A gap in the small business network is start-up nurturing space, especially for manufacturers.

Strategies:

Develop the talent and culture of entrepreneurship needed for sustained economic growth.

Develop an incubator facility to help more businesses get off the ground so they can grow in Amherst County.

Nurture and cultivate small business development and entrepreneurship.

Create first-class business sites and buildings to attract new and retain existing businesses.

Create a unique business park development that leverages Sweet Briar College.

Objective #4

Work with the Central Virginia Training Center and the Commonwealth of Virginia to develop and begin implementing a plan that mitigates the adverse economic impact of the plan for closing Central Virginia Training Center.

Strategies:

The EDA was designated by the Board of Supervisors to be the lead County organization to work with the Lynchburg Regional Business Alliance to pursue development and implementation of an aggressive economic adjustment strategy to address the effects of the anticipated CVTC closure.

Objective #5

Maintain and regularly update the EDA's high quality economic development website.

Strategies:

Implement new technology to keep the website current.

Regularly review and update web page content.

Objective #6

Attract and retain more restaurants and travel-related businesses into the County.

Strategies:

Market areas along the Route 29 bypass to "desired" restaurants and travel related businesses.

Add signage on 29 Bypass to clearly identify restaurant, hotel, or other visitor facilities.

Objective #7

The Highway 210 corridor is a priority development area because of future CVTC redevelopment, growth from Lynchburg, and the bypass. Assist businesses interested in locating at the Route 29 Bypass intersections and on the 130 and 210 Connectors.

Goal #2

Promote the retention and growth of existing County businesses with equal priority and with the same attention devoted to attracting new businesses.

Objective #1

Encourage and support existing businesses and industry by addressing issues affecting growth.

Strategies:

Support farms and agricultural operations in the County.

Implement planned water and sewer upgrades.

Work to provide high-speed internet access to targeted economic development areas. Provide gap funding for telecommunications needs of businesses in County industrial parks.

Maintain an equitable tax system for all businesses.

Evaluate and assess County regulations and policies for business friendliness, as well as utility connection fees. Review County zoning for possible revisions to accommodate appropriate new businesses and expansion of current businesses.

Encourage job training programs for County residents.

Work to encourage regional, County, and Town government-industry communications, information sharing, and understanding.

Objective #2

Utilize the EDA to identify issues restraining growth and opportunities for future growth and to make recommendations for appropriate action.

Strategies:

Work closely with local businesses to identify issues and opportunities.

Showcase successful companies operating in Amherst County on the web page in order to build the identity of Amherst County as a place where companies do well.

Provide attractive financing alternatives for new and expanding businesses.

Pursue grant opportunities.

Goal #3

Create first-class business sites and buildings to attract new and retain existing businesses.

Objective #1

Complete due diligence in Brockman Business and Industrial Park, Amelon Commerce Center, and the Hermle Site (Zane Snead Industrial Park).

Strategies:

All environmental studies have been completed in the Amelon Commerce Center and the Hermle site. As funds become available, grade industrial park sites. Develop a conceptual building plan, complete with an electronic rendering, for the graded, pad-ready sites that can be used on the website.

Goal #4

Promote initiatives that capitalize on a local community's assets, inspiration, and potential, with the intention of creating public spaces that promote people's health, happiness, and well being.

Objective #1

Enhance quality of life for all County citizens.

Strategies:

Enlist proactive involvement of citizens committed to improving the quality of life in their communities.

Pursue expanding the Community Center at Coolwell into a health/wellness center that provides year-round recreational opportunities for the entire population (e.g., YMCA-like facility).

Enhance programs for seniors to provide affordable and accessible housing, medical care, recreational opportunities, etc.

Support initiatives of the Parks and Recreation Department to expand hiking and biking trails, river and lake access, and other opportunities to encourage public enjoyment of the County's natural assets.

Goal #5

Ensure a local labor force that has the skills and work ethic needed by local employers by creating a pipeline of talent.

Objective #1

Develop a state-of-the-art workforce training system and engage in innovative programs that educate and train the workforce.

Strategies:

Consider a state of the art vocational and continuing education training facility.

Leverage existing County assets (e.g., Sweet Briar College, CVCC, Amherst Education Center, the Job Corps Center) to broaden educational and training opportunities for the citizenry.

Promote tradesman apprenticeship programs in cooperation with Region 2000.

Objective #2

Increase awareness of career opportunities and labor market realities among high school students and adults.

Strategies:

Continue to partner with Region 2000 Workforce Investment Board on offering workforce information in Amherst libraries for job information, youth programs, and employee education.

Assist CVCC Amherst in the Town of Amherst/Amherst County to find the appropriate site when its current lease ends June 30, 2018.

Encourage commitment and participation of the Amherst County School Board and High School in vocational education initiatives.

Goal #6

Develop new leadership talent that will impact the public and private sectors of Amherst County.

Strategies:

Create a leadership development program.

Goal #7

Promote and expand tourism opportunities in the County.

Objective #1

Support the Amherst County Chamber of Commerce to deliver a high-quality tourism operation.

Strategies:

Commit the resources necessary to develop and staff a welcome center.

Develop the James River front to include hiking/biking trails, river access, and connectivity to Percival Island.

Investigate ways to make using County-owned resources for tourism (e.g., lakes, swimming, trails, etc.) a high priority agenda item.

Seek a "turnkey contract" for a hotel/restaurant/conference center and recreational facility (golf, birding, etc.).

Fully use the new Amherst County brand to market the County, using websites, brochures at state and other visitor centers, wayfinding signs, etc.

Promote Amherst County during the Dixie League Championship and other regional tourist opportunities.

Continue to produce a brochure highlighting Amherst County vineyards, orchards, lakes, and trails, in the National Forest and Appalachian area.

Partner with private property owners to attract activities supporting the travel-tourism industry through development of the intersections of Routes 210, 130 and Sweet Briar with U.S. Route 29 Bypass.

Consider the creation of tourism zones in the County.

Market the County's natural assets to prospective tourists.

Goal #8

Attract new people, skills, and resources to Amherst County.

Strategies:

Develop initiatives to attract retirees to live in Amherst County.

Interview realtors and developers to determine who is relocating to Amherst County, where they are coming from, why they say they have chosen Amherst County, and the strategies recommended for reaching similar prospects.

Assess/Inventory local assets attractive to retirees particularly related to cultural, religious, and recreational opportunities, ease of travel, health care, and low taxes.

Use the new Amherst Brand to tie together the reasons to live in Amherst County and deliver it on the web page, in brochure(s) and through public relations.

INFORMATION TECHNOLOGY AND BROADBAND SERVICES

Amherst County's Information Technology Department plays a critical administrative support role. The department generates all payrolls and accounts payables for the County and school system, all tax tickets, tax books, and vehicle license applications. The department is also responsible for all computer-related functions in all County offices, including technical support and installation and setup of all computer hardware and software. The IT Department also maintains all fiber optic and wireless connectivity between the County facilities and within buildings and manages the County's networks, e-mail servers, and website.

The Board of Supervisors has also created the Amherst County Broadband Authority (ACBA) in order to extend broadband availability to unserved and underserved areas of the Count. It is in the process of exploring opportunities for a public-private partnership with private internet providers and Sweet Briar College.

INFORMATION TECHNOLOGY AND BROADBAND SERVICES GOALS, OBJECTIVES, AND STRATEGIES

Goal #1

Continue to improve the County's information technology infrastructure to deliver state-of-the-practice services within and outside the County to current residents, prospective residents, and business/industry.

Objective #1

Work to expand, develop, and/or maintain information technology assets that maintain current businesses and attracts new businesses, employees, and new residents to the County.

Strategies:

Assess the status of broadband Internet access in the County, the County's information technology needs and assets, and the County's geo-spatial data to develop a comprehensive broadband Internet access, information technology, and geographic information system implementation plan.

Encourage affordable access to broadband for all citizens.

Encourage and facilitate private sector investment in broadband infrastructure.

Maintain an Internet accessible GIS program with multiple types of information, including, but not limited to parcels, land use, cultural, and physical features.

Continue exploring, and if feasible create, a public-private partnership between the ACBA and a private firm or firms to provide broadband internet in unserved and underserved areas of the County.

CULTURAL RESOURCES AND COMMUNITY AESTHETICS

Cultural resources and community aesthetics are shaped by the residents over time. Thus, culture is made up of history and values. Physical characteristics also play a significant role. Here, the Blue Ridge Mountains, The James River and even the soil

types have impacted settlement patterns and economic endeavors. Several examples of current events that are steeped in the past and the environment are:

- The Batteau Festival, a tribute to a time when tobacco was a major agricultural product in Central Virginia and was transported via the James towards Richmond;
- The Monacan Pow-Wow, a remembrance of when the Monacans were the primary residents here; and
- The Apple Festival, a remembrance of when apple orchards covered most of northern Amherst.



Monocan Indian Pow-Wow in Elon

These events and others keep our heritage alive and are enjoyed by locals and visitors as well.

For our own benefit and for the benefit of visitors and persons passing through the County, it is important that Amherst be pleasing to behold. This means that streets, ditches, and lands along roadways should be free of litter. It means that buildings and grounds should be maintained. It means that development should follow a plan or set of guidelines that ensures continuity and aesthetic appeal as well as functionality.

CULTURAL RESOURCES AND COMMUNITY AESTHETICS GOALS, OBJECTIVES, AND STRATEGIES

Goal #1

To preserve and improve the aesthetics of Amherst County.

Objective #1

To improve the appearance of Amherst County's built environment.

Strategies:

Prepare, adopt, and implement a corridor enhancement plan for the Business Route 29 corridor near Madison Heights. The emphasis of the plan should be on improving the visual character of the corridor (underground utilities, signage, landscaping, buffers).

Publicize and expand an "Adopt-a-Spot" litter abatement program in the County.

Continue renovation and construction of additional staffed convenience centers.

Consider the adoption of an ordinance that would require an architectural review of commercial development along corridors leading to designated historic areas within the County.

Consider the architecture and aesthetics of a proposed development as one factor in recommending approval or denial of a rezoning or special permit request.

Consider adopting programs such a "LEAF" or "Adopt-a-Landscape".

Objective #2

Preserve and maintain the unique natural features of Amherst County.

Strategies:

Adopt an official land-use map, land-use guidelines, and zoning provisions to protect and maintain the County's major scenic corridors (e.g., Rt. 29N, Rt. 60W &E, Rt. 151, Rt. 130, Rt. 635, Rt. 778).

Consider the market for, and availability of, existing commercial and industrial space as a factor when considering commercial and industrial rezoning requests.

Identify and adopt incentives to encourage infill development and renovation of existing commercial space.

Encourage and support the efforts of local land trusts and the Virginia Outdoors Foundation to obtain conservation easements that protect viewsheds and open spaces.

Goal #2

To expand the cultural and recreational opportunities available in Amherst County for all age groups.

Objective #1

Promote activities that celebrate the County's cultural diversity.

Strategies:

Promote ecotourism – hiking, biking, visiting historic places, showcasing garden week, observing wildflowers, and bird watching. Promote trail development and use, through offering incentives to land owners to make their land accessible to these types of activities.

Identify and develop specific activities that promote awareness of cultural diversity and work in conjunction with other community partners to provide and promote these activities.

Promote more utilization of Sweet Briar College offerings.

Promote further connection between Sweet Briar College and the Town of Amherst by exploring the concept of a multi-use trail from the campus to the town.

Provide youth programs focused on cultural diversity issues.

With assistance of the VCCA, make Amherst a destination of the artisan's community through actively promoting, creating, and maintaining a climate conducive for artisans.

Objective #2

Undertake specific tourism and recreation-related activities.

Strategies:

Support Madison Heights Youth Baseball Association and future Dixie Youth World Series.

Develop a County Calendar of Events.

Enhance Tourism efforts by County (e.g. Tourism Department, Welcome Center with skilled personnel).

Promote Amherst County, Sweet Briar College, and the Monacan Museums.

Promote existing fall festivals (Sorghum, Garlic, Batteau, and Apple Festivals) and encourage new festivals throughout the year.

Continue work on James River Trail/ Riveredge Park and promote the Blue Ridge Railway Trail.

Create a performing arts/cultural center (dual purpose) that could include a movie theatre.

Goal #3

To recognize and promote our history.

Objective #1

To identify and preserve our historical sites, structures, objects, and areas.

Strategies:

Educate property owners as to preservation incentives and the mechanisms of registering and/or preserving the County's historic resources.

Promote historic tourism with encouragement for the County to develop site appropriate infrastructure, such as underground utilities, narrow roads, and building facade standards.

Amherst County Comprehensive Plan

Explore incorporating historic preservation incentives into the County's zoning ordinance.

Evaluate the need for and feasibility of creating additional historic districts/sites within the County.

Consider identifying and publicizing a heritage trail system within the County.

Work with VDOT to add County historic roadside markers as identified by the County historical society.

Consider conducting a historic inventory of sites/structures with state department of historic resources.

<u>CHAPTER V - ANTICIPATED GROWTH TRENDS</u>

This chapter attempts to explain recent trends or changes in Amherst County development. Consideration of these changes is important due to their influence on future public facilities and services and land use in general. It then looks at the major development topics this plan contemplates in the near term.

Of the years tracked (see Table 24), it is clear that most of the 90s were a time of gradual increase in single-family home construction. In 1998, there occurred a precipitous drop which continued into 2001. Steady growth brought the numbers back to those of the early 90s 2007. Since then construction activity has decreased in concurrence with the National Recession of the late 2000s.

Recognizing a fairly certain growth trend then becomes useful to speculate on a profile of the people moving into these new homes. County permits indicate that a large portion of new construction and recent real estate acquisitions is by retirees, exurbanites, and generally persons from a different locality. The temperate climate, natural beauty, low crime, and relatively low cost of living have made Amherst an attractive place to live.

While land values have increased in the last five years across the United States (as they have in Amherst), it is the relative low cost of land with proximity to the mountains and the James River when compared to near-by Albemarle, Nelson, Bedford, and Rockbridge counties that seems to be the deciding factor for new arrivals. The completed 29 Bypass has also impacted location decisions. Lynchburg and areas of Campbell and Bedford Counties directly adjacent to it are now fifteen to twenty minutes closer for some commuters.

Market forces prevail and adequately address the demand for commercial services when an area experiences population growth. As pointed out in chapter three it is the local government that becomes challenged in providing public services when the tax base increase does not keep pace for the cost of the services. For that reason anticipating and adequately funding community facilities is key. The private sector should contribute a reasonable share towards funding community facilities and services. Facilities should be located based on best land use practices, meaning they should take advantage of proximity to water, sewer, roads, and population.

Route 29 Bypass Interchanges

New interchanges along the Route 29 Bypass may increase demand for commercial and other high intensity land uses at these locations. The County should anticipate increased development pressure at these locations and plan for and allow development consistent with this plan and the economic development objectives of the County.

The new Route 29 in Amherst County was completed in 2005. Extending from the James River on the south to the Southern corporate limits of the Town of Amherst, this new four-lane divided highway provides quick and easy access to the central portions of Amherst County and points north along Route 29. Users of this new highway are able to

avoid the commercial development and periodic traffic congestion in southern Amherst County along Route 29 Business, specifically in the Madison Heights area of the County.

Characteristic of most new major highways, the Route 29 Bypass provides opportunities for economic development, particularly at the interchanges with Route 210 and Route 130, and at its northern terminus south of the Town of Amherst. The future land use map contained in Chapter VI of this plan designates the Route 210 and 130 interchanges as suitable locations for commercial development. Specific land uses identified as part of this planning process include hotel, restaurant, and other service functions.

The future land use plan does not designate areas for new commercial development at the northern terminus of the Route 29 Bypass, south of the Town of Amherst. Any new commercial development in this location should be located/concentrated in an area served by adequate public facilities. In addition, the Town and County should jointly coordinate future land use planning initiatives around the Town's borders to assure optimum use of community services and facilities and coordinate a land use pattern consistent with the objectives of both jurisdictions.

29 Corridor

The area referred to as the 29 Corridor within Amherst County begins at the Nelson County border, continues past Sweet Briar College and passes through Madison Heights as U.S. Route 29 Business before crossing over the James River into the City of Lynchburg. It is distinguished from the 29 Bypass. Land use along the corridor is varied from the pastoral north to the commercialized south. Traffic counts (vehicles per day) taken in 2004 ranged from 25,000 in the north to 35,000 in the south. The northern portion remains the main local route to Charlottesville and Washington, DC. Since the opening of the 29 Bypass the southern corridor is primarily the gateway to downtown Lynchburg. Locally, however, the southern 29 corridor is the major commercial area.

Economic activity is substantial and includes the range of retail sales, restaurants, and lodging. Those three sectors account for approximately 20 percent of employment in the County and 15 percent of local taxes collected. The land use and the economic importance of the 29 corridor is likely to remain stable for the foreseeable future. Steps should be taken to enhance its viability. One major step is to improve the aesthetic quality, especially in the Madison Heights area. Building design, signage, utilities, landscaping, and multi-modal access should be scrutinized and improved upon throughout the corridor.

Old Madison Heights

Old Madison Heights is generally considered to be the older residential section directly across the James River from downtown Lynchburg. Its geographic area is roughly Route 163 to the west, Route 210 to the north, U.S. Route 29 Business to the east and the James River to the south. This lower central section of Amherst boasts the highest population density with 618 persons per square mile. The County average is 67. This concentration of people, along with the historical significance of Old Madison Heights, its proximity to

the James River and Lynchburg, and its existing infrastructure, creates substantial potential for revitalization. A new zoning district was adopted in the Fall of 2012 to this area that considers the unique characteristics of the existing buildings, grid street pattern, varying land use types and the historic and cultural qualities of this community.

The central part of Old Madison Heights has been identified as historic by the Department of Historic Resources. The layout with house location and street pattern is fairly unique in Amherst since it followed an urban design, as opposed to a suburban or rural development pattern. Most homes were constructed in the early 1900's and are in good or restorable condition.

Unfortunately, neighborhood stability seems to be tenuous. Census data indicates that this portion of Madison Heights has the slowest growth rate in the County. Additionally, renter occupancy has been on the increase as owner occupancy declines.

The gamut of revitalization programs should be explored and when appropriate, implemented in order to turn this hidden treasure into the most desirable neighborhood in the County.

River Parks and hiking/biking trails

Two separate trail/parks are the focus of this discussion. To the north a converted railroad

bed has become the Virginia Blue Ridge Railway Trail. It begins in Nelson County, crosses the Piney River into Amherst, and continues back into Nelson when it crosses the Tye River. It terminates in the Nelson community of Tye River. This seven mile trail is pedestrian, bicycle and equestrian oriented.

In the south, situated between Old Madison Heights and the James River, is the Riveredge Park and a section of the River



Walk Trail. The park is the site of the former Smiley Block plant/business. Existing improvements include parking and a boat ramp. Proposed improvements will be an access road built to state specification, a refurbished building for vendors and other uses, a mile of trail, a path connecting the park to Old Madison Heights, and a pedestrian/biking bridge connecting the park to Percival Island. This park will enhance our connectivity with Lynchburg for work and recreation. It is also a vital part of revitalizing Old Madison Heights.

Land and Environmental Protection

More than any one topic, land preservation and environmental protection was emphasized by the citizens and the Citizen Advisory Committee to be the cornerstone of this plan. A lack of appropriate regulations was determined to be one of the main reasons for the appearance of our current landscape. Watersheds, viewsheds, streams, and steep slopes should all receive more attention for protection. Lot size and density are too permissive for development in the rural areas. Public facilities and infrastructure should be planned to compliment the intended land use, not facilitate unintended land use. Development should be directed in areas where public water and sewer facilities can be provided. In urban areas, regulations should be considered to accommodate creative, aesthetic sites. Impervious surfaces should be minimized and commercial areas should be walkable.

Designated Growth Areas

If a community decides to reduce the amount of development that can occur in areas that are desired to remain rural, it is prudent to balance that with areas intended to accept development. The concept is very simple: Direct the growth to areas where roads, sewer systems, water, schools, and public transit are desired. If planned properly, these areas will become the population and service hubs of the County and will be attractive places to live and work.

CHAPTER VI: LAND USE

Introduction

This Chapter presents information on land use issues considered in developing the proposed land use map found in the appendix. There are three main discussion areas: the environment, land preservation, and land-use categories. These issues were identified by the Citizens Advisory Committee (CAC), Citizen Task Forces and the Planning Commission during the development of this plan update. Citizen's comments, as well as topical presentations by the Amherst County staff and consultant team, were sources of information for the CAC and Commission. Comments from citizens indicated an overwhelming desire to protect natural resources, retain the rural nature of the County, and limit the cost of government services.

This chapter contains specific information to help better guide the County's month-tomonth decision making on issues/requests, such as rezonings, special permits, and subdivision requests. Each of the main discussion areas is followed by specific policies that the County can use to help guide its decision making in regard to the timing, location, and character of future development in the County. Suggestions for land use have seriously considered the "cost of services study" as a helpful guide in determining development guidelines.

Existing Land Use

The existing land use map shows eight general categories of land uses. These categories are as follows:

Agricultural / Forestal

This is the largest land use category in the County, comprising approximately 32 percent of the County's land area. Agricultural uses in Amherst are generally located in the central, north central and eastern sections of the County. These areas are typically used for the planting and cultivating of crops and the raising and grazing of livestock. Buildings associated with these activities (single-family dwellings, barns, grain storage, etc.) are included as part of this land use category. Forestal land uses consist of forested lands that are privately or corporately owned.

National Forest

This category consists of the George Washington National Forest land publicly owned and managed by the Federal government. Located in the western portions of the county, the national forest comprises approximately 18 percent of the total land area in the County, or 57,877¹⁰ acres of land. This area includes National Park Service/Blue Ridge Parkway property.

_

¹⁰ Department of Forestry

Rural Residential

This category shows the general location of rural residential development clusters in the County. These clusters represent primarily single-family, low-density housing. This housing has been constructed in the very rural portions of the County on land previously used for agricultural or forestry uses. Almost universally, these properties have been developed without public water and sewer.

Single Family Residential

This category represents areas of the County that have been developed generally as single-family homes in suburban patterns of development. Low-density residential land uses are concentrated in the southern portion of the County.

Multi-family Residential

This residential category comprises a very small portion of the County's total land area. Multi-family residential areas include all apartment and townhouse developments. Most of these multi-family land uses are found in southern Amherst County and in or near the Town of Amherst.

Commercial

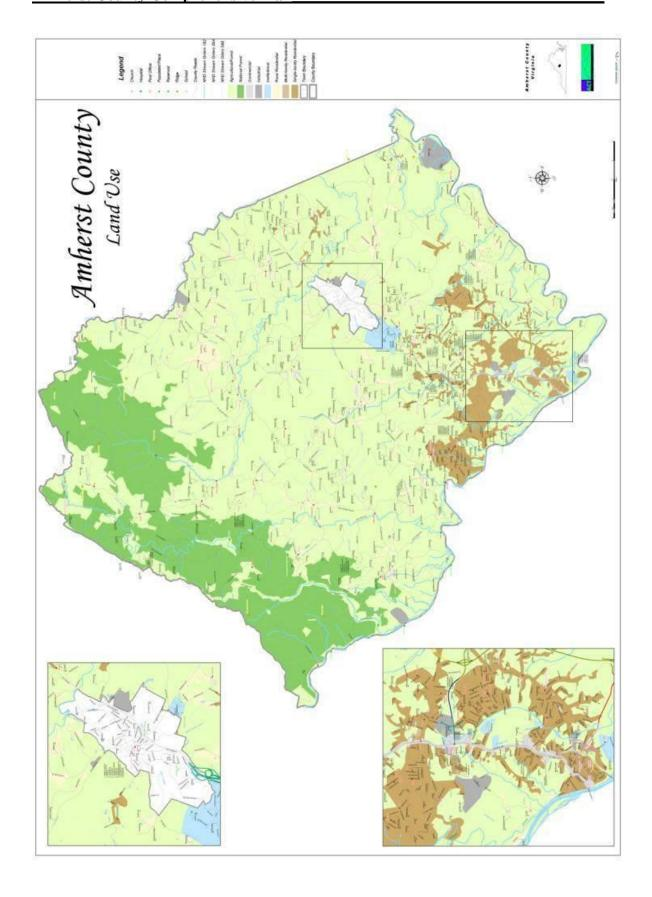
The commercial land use category consists of areas where the wholesale and retail sale of goods and services is the primary activity. Commercial development has historically occurred primarily in the southern portions of the County along and near Route 29 Business in Madison Heights.

<u>Institutional</u>

This category designates the location of major institutional sites in the County, such as Sweet Briar College and the Central Virginia Training Center.

Industrial

The industrial land use category is designated to show those areas where manufacturing is the primary activity. The major areas of industrial activity in Amherst County are located in the southern portions of the County and in the two industrial parks within the Town of Amherst. Other smaller industrial uses and areas can be found on scattered sites and along highway corridors such as Route 29 Business.



Blue Ridge Parkway

The Blue Ridge Parkway is a significant social, cultural, recreational and economic resource for Amherst County. The County must be proactive to ensure that this resource is sustained for future generations. The County should consider the visual negative impact of new development on the character of the Parkway, specifically development along the Route 130 and Route 60 approach corridors. In addition, the County should be actively involved in the development of future management plans for the George Washington National Forest, a key resource that protects the Parkway's long term

environmental and visual character.

The Blue Ridge Parkway follows the Blue Ridge Mountains for 469 miles through Virginia, North Carolina, and Tennessee. The Parkway passes through the western portion of Amherst County within the George Washington National Forest. Two Virginia primary highways within Amherst County, Route 130 and Route 60, provide vehicular access to the Parkway.



The Parkway was conceived and was designed in accord with four specific purposes. These purposes were to:

- Connect Shenandoah and Great Smoky Mountains National Parks by way of a 'national rural parkway' a recreational, destination-oriented motor road traveling through a variety of scenic ridge, mountainside, and pastoral farm landscape
- Conserve the scenery and preserve the natural and cultural resources of the Parkway's designed and natural areas.
- Provide for public enjoyment and understanding of the natural resources and cultural heritage of the central and southern Appalachian Mountains.
- Provide opportunities for high quality scenic and recreational experiences along the Blue Ridge Parkway and within the corridor through which it passes.

Designed as a national, scenic, linear park, the Blue Ridge Parkway is a significant social, cultural, and recreational resource eligible for listing on the Virginia Landmarks Register and National Register of Historic Places. The Parkway is also a significant economic resource for communities. Approximately twenty-one million travelers per year use the Parkway and contribute to local economies along its route.

Conservation of the Parkway's scenic environment benefits from partnerships between the National Park Service (NPS), which manages the park, the United States Department of Agriculture (USDA), Forest Service, and localities (such as Amherst County) through which the Parkway passes. Amherst County can assist with the conservation of the Parkway's scenic environment through local policy action in three areas:

1. Evaluate the visual impact of new development that is proposed within the Parkway's viewsheds. Although the Parkway in Amherst County lies primarily within the National Forest, the County should be cognizant that certain private development, regardless of proximity, (such as communication towers) can have an adverse visual/scenic effect on the Parkway. Such development should be evaluated with consideration of these visual impacts. In addition, Blue Ridge Parkway staff should be consulted on such development proposals to obtain their opinion on the proposal's impact on the Parkway's scenic quality.

Amherst County should encourage the developers of property within Parkway viewsheds to minimize visual impacts on the Parkway. Impacts can potentially be minimized through changes in site or building design, including grading, building locations, building height, building and roof colors, street locations, lighting, landscaping, and buffering.

- 2. Protect the "gateways" to the Parkway. Route 60 and Route 130 are the gateways to the Parkway in Amherst County. Parkway visitors develop first impressions of the County based upon the scale and character of development along these routes. The County's current zoning regulations should be evaluated to determine whether or not they are sufficient in scope to require that development along these critical gateways be compatible with the rural and scenic nature of the Parkway's environs. If not, the County should consider adopting zoning amendments to create scenic corridor overlays that would manage the scale and character of new developments along these corridors.
- 3. Monitor and participate in the development of resource management plans for the George Washington National Forest. This national forest provides a significant buffer for the Parkway and protects the Parkway from the visual impacts of rural and suburban development; however, recent federal proposals to return some of the forest in Virginia to private ownership demonstrates that communities along the Parkway must be vigilant if they wish to be proactive in ensuring that the Parkway remain a major environmental and scenic asset.

Amherst County Natural Heritage Resources

Natural heritage resources as defined by the Virginia Department of Conservation and Recreation – Division of Natural Heritage (DCR) are the habitat of rare, threatened, or endangered plant and animal species, unique or exemplary natural communities, and significant geologic formations such as caves and karst features. Amherst County is currently home to 38 distinct types of natural heritage resources with 49 total occurrences throughout the County (Table 29: Natural Heritage Resources). In addition, DCR has identified 18 terrestrial and aquatic conservation sites as areas necessary for their survival. (Table 30: Conservation Sites)

DCR identifies and protects natural heritage resources statewide and maintains a comprehensive database of all documented occurrences of natural heritage resources in Virginia. DCR has developed conservation sites that contain known populations of natural heritage resources and include adjacent or surrounding habitat vital for their protection. Conservation sites do not represent protected lands. They are recommended for protection and stewardship because of the natural heritage resources and habitat they support, but are not currently under any official protection designation. Conservation sites are polygons built around one or more rare plant, animal, or natural community designed to include the element and, where possible, its associated habitat, and buffer or other adjacent land thought necessary for the element's conservation. Conservation sites can be used to screen development projects for potential impacts to natural heritage resources, aid local and regional planning, identify targets for acquisitions and easements and guide priorities for restoration activities.

An example of a conservation site in Amherst County is Mount Pleasant Conservation Site. In addition to multiple rare species and habitat types found here, the site/ecosystem are critically important because of the geographic location. Conservation sites are given a biodiversity significance ranking based on the rarity, quality, and number of element occurrences they contain; on a scale of 1-5, 1 being most significant. Mount Pleasant Conservation Site has been given a biodiversity significance ranking of B1, which represents a site of outstanding significance. The natural heritage resources associated with this conservation site are:

Rand's Goldenrod Solidago randii G4/S2S3/NL/NL
High Elevation Outcrop Barrens G1?/S1/NL/NL
(Black Chokeberry Igneous / Metamorphic Type)



Rand's Goldenrod. (Solidago randii, G4/S2S3/NL/NL)

Rand's Goldenrod (*Solidago randii*, G5T4/S2S3/NL/NL) is a perennial, rhizomatous goldenrod that grows to 8 eight decimeters tall. Its round stem may be erect or reclining and its alternate, numerous leaves reduce in size up the stem. Like many goldenrods, the inflorescences form panicle-like arrays with racemiform clusters. The flowers occur bunched into involucres with 7-16 ray flowers (florets) and up to 30 disk florets. In Virginia, look for this goldenrod to bloom in the late summer and early fall on exposed outcrops of the Blue Ridge Mountains. As of 2014, 18 extant occurrences of this state rare plant were documented in Virginia. Often this species is threatened by trampling because it often occurs on exposed outcrops frequented by hikers. There is also some threat to this species from being out-competed by non-native invasive plant species.



High-Elevation Outcrop Barren, Mount Pleasant Conservation Site

The High-Elevation Outcrop Barren is known from scattered localities along nearly the full length of the Blue Ridge in Virginia. This vegetation type is associated with medium-to high-elevation exposed outcrops of igneous and metamorphic rocks, including

metabasalt (greenstone), porphyritic leucocharnockite, amphibolite, and rhyolite. The lower-elevation limit of these barrens is about 975 m (3,200 ft) in northern Virginia, increasing to about 1,200 m (4,000 ft) in the southern Blue Ridge. The habitats are wind-blasted and subject to severe winter temperatures and ice, while oligotrophic soils consist of very thin, local veneers of organic matter, gravel, or silt (Fleming, et. al. 2016). They are typically on strongly convex, upper slopes and rocky summits with west to northwest or flat aspects. Surface cover of bedrock and loose boulders in plot-sampled stands averages 80%, with mean lichen cover of 44% on these rocks. Soil development and moisture potential at these sites are minimal. The community is a patchwork of shrub thickets, small herbaceous mats, and exposed, lichen-covered rock surfaces. Threats include trampling and destruction of fragile vegetation mats and invasive introduced weeds such as flat-stemmed bluegrass (*Poa compressa*) and sheep-sorrel (*Rumex acetosella*). (NatureServe, 2015)

An example of a Stream Conservation Unit (SCU) in Amherst County is the Pedlar River – Pedlar Mills – Brown's Creek SCU. SCUs identify stream reaches that contain aquatic natural heritage resources, including two miles upstream and one mile downstream of documented occurrences, and all tributaries within this reach. SCUs are also given a biodiversity significance ranking based on the rarity, quality, and number of element occurrences they contain. The Pedlar River - Pedlar Mills - Browns Creek SCU has been given a biodiversity ranking of B2, which represents a site of very high significance. The natural heritage resources associated with this site are:

Lasmigona subviridis Pleurobema collina Green floater James spinymussel G3/S2/NL/LT G1/S1/LE/LE







James spinymussel

The Green floater, a rare freshwater mussel, ranges from New York to North Carolina in the Atlantic Slope drainages, as well as the New and Kanawha River systems in Virginia and West Virginia. Throughout its range, the Green floater appears to prefer the pools and eddies with gravelly and sandy bottoms of smaller rivers and creeks or of smaller channels of large rivers (Ortman, 1919). According to Riddick (1973), in central Virginia, the Green floater prefers habitats with gravel or sand bottoms in small to medium-sized streams. Green floaters are small, usually reaching a length less than 55mm. The color on the shell varies from pale yellow to brownish green. There may be numerous narrow or wide green or blackish rays on the shell surface, mostly on juveniles (Kitchel, 1991).

Please note that this species has been listed as state threatened by the Virginia Department of Game and Inland Fisheries (VDGIF).

The James spinymussel is endemic to the James River watershed and occurs in a variety of substrata, ranging from sand and silt mixtures to gravel and sand mixed with rubble, and in a variety of flow regimes (Clarke & Neves, 1984; Hove & Neves, 1994). It is now restricted to small headwater streams of this watershed (Neves, 1991). Threats to the James spinymussel include competition with the exotic clam (*Corbicula fluminea*), erosion and sedimentation from logging, road construction, and livestock grazing, sewage effluent, and water quality degradation (Neves, 1991). Please note that this species is currently classified as endangered by the United States Fish and Wildlife Service (USFWS) and the VDGIF.

Considered good indicators of the health of aquatic ecosystems, freshwater mussels are dependent on good water quality, good physical habitat conditions, and an environment that will support populations of host fish species (Williams et al., 1993). Because mussels are sedentary organisms, they are sensitive to water quality degradation related to increased sedimentation and pollution. They are also sensitive to habitat destruction through dam construction, channelization, and dredging, and the invasion of exotic mollusk species.

Potential Threats to Natural Heritage Resources:

The threats to natural heritage resources in this area, especially aquatic resources, come from construction and extractive industries. Additionally, fragmentation of forests and the introduction of invasives plants and animals—can have a direct effect on the survival of many native plants, and the animals that depend on them for survival. Threats to the Natural Communities are incompatible development, and recreational activities, invasive species; incompatible agricultural and forestry practices.

Literature Cited

Clarke, A.H. and R.J. Neves. 1984. Status survey of the James River spinymussel, *Canthyria collina*, in the James River, Virginia. Unpublished report on file with the United States Fish and Wildlife Service, Newton Corner, Massachusetts.

Fleming, G.P., K.D. Patterson, K. Taverna, and P.P. Coulling. 2016. The natural communities of Virginia: classification of ecological community groups. Second approximation. Version 2.7. Virginia Department of Conservation and Recreation, Division of Natural Heritage, Richmond, VA.

Hove, M.C. and R.J. Neves. 1994. Life history of the endangered James spinymussel *Pleurobema collina* (Conrad, 1837). American Malacological Bulletin 11:29-40.

Kitchel, L. 1991. Green Floater. In Virginia's Endangered Species: Proceedings of a Symposium. K. Terwilliger ed. The McDonald and Woodward Publishing Company, Blacksburg, Virginia.

NatureServe. 2015. NatureServe Explorer: An online encyclopedia of life [web application]. Version 7.1. NatureServe, Arlington, Virginia. Available http://explorer.natureserve.org. (Accessed: March 10, 2017).

Neves, R.J. 1991. James spinymussel. In Virginia's Endangered Species: Proceedings of a Symposium. K. Terwilliger ed. The McDonald and Woodward Publishing Company, Blacksburg, Virginia.

Ortman, A.E. 1919. A monograph of the naiades of Pennsylvania, Part 3: Systematic account of the genera and species. Mem. Carnegie Mus. 8:1-384.

Riddick, M.B. 1973. Freshwater mussels of the Pamunkey River system, Virginia. M.S. Thesis, Virginia Commonwealth University, Richmond, VA 105pp.

Weakley, A. S., J. C. Ludwig, and J. F. Towsend. 2012. Flora of Virginia. Bland Crowder, ed. Foundation of the Flora of Virginia Project Inc., Richmond. Fort Worth: Botanical Research Institute of Texas Press. p. 385.

Williams, J.D., M.L. Warren, Jr., K.S. Cummings, J.L. Harris, and R.J. Neves. 1993. Conservation status of freshwater mussels of the United States and Canada. Fisheries 18: 6-9.

Appendix:

Definitions of Abbreviations Used on Natural Heritage Resource Lists of the Virginia Department of Conservation and Recreation

Natural Heritage State Ranks

The following ranks are used by the Virginia Department of Conservation and Recreation to set protection priorities for natural heritage resources. Natural Heritage Resources, or "NHR's," are rare plant and animal species, rare and exemplary natural communities, and significant geologic features. The criterion for ranking NHR's is the number of populations or occurrences, i.e. the number of known distinct localities; the number of individuals in existence at each locality or, if a highly mobile organism (e.g., sea turtles, many birds, and butterflies), the total number of individuals; the quality of the occurrences, the number of protected occurrences; and threats.

- S1 Critically imperiled in the state because of extreme rarity or because of some factor(s) making it especially vulnerable to extirpation from the state. Typically five or fewer populations or occurrences, or very few remaining individuals (<1000).
- S2 Imperiled in the state because of rarity or because of some factor(s) making it very vulnerable to extirpation from the state. Typically six to 20 populations or occurrences or few remaining individuals (1,000 to 3,000).
- S3 Vulnerable in the state either because rare and uncommon, or found only in a restricted range (even if abundant at some locations), or because of other factors making

it vulnerable to extirpation. Typically having 21 to 100 populations or occurrences (1,000 to 3,000 individuals).

- S4 Apparently secure; Uncommon but not rare, and usually widespread in the state. Possible cause of long-term concern. Usually having >100 populations or occurrences and more than 10,000 individuals.
- S5 Secure; Common, widespread and abundant in the state. Essentially ineradicable under present conditions, typically having considerably more than 100 populations or occurrences and more than 10,000 individuals.
- S#B Breeding status of an animal within the state
- S#N Non-breeding status of animal within the state. Usually applied to winter resident species.
- S#? Inexact or uncertain numeric rank.
- SH Possibly extirpated (Historical). Historically known from the state, but not verified for an extended period, usually > 15 years; this rank is used primarily when inventory has been attempted recently.
- S#S# Range rank; A numeric range rank, (e.g. S2S3) is used to indicate the range of uncertainty about the exact status of the element. Ranges cannot skip more than one rank.
- SU Unrankable; Currently unrankable due to lack of information or due to substantially conflicting information about status or trends.
- SNR Unranked; state rank not yet assessed.
- SX Presumed extirpated from the state. Not located despite intensive searches of historical sites and other appropriate habitat, and virtually no likelihood that it will be rediscovered.
- SNA A conservation status rank is not applicable because the element is not a suitable target for conservation activities.

Natural Heritage Global Ranks are similar, but refer to a species' rarity throughout its total range. Global ranks are denoted with a "G" followed by a character. Note GX means the element is presumed extinct throughout its range. A "Q" in a rank indicates that a taxonomic question concerning that species exists. Ranks for subspecies are denoted with a "T." The global and state ranks combined (e.g. G2/S1) give an instant grasp of a species' known rarity. These ranks should not be interpreted as legal designations.

FEDERAL LEGAL STATUS

The Division of Natural Heritage uses the standard abbreviations for Federal endangerment developed by the U.S. Fish and Wildlife Service, Division of Endangered Species and Habitat Conservation.

LE - Listed Endangered

LT - Listed Threatened

PE - Proposed Endangered

PT - Proposed Threatened

C - Candidate (formerly C1 - Candidate category 1)

E(S/A) - treat as endangered because of similarity of appearance

T(S/A) - treat as threatened because of similarity of appearance

SOC - Species of Concern species that merit special concern (not a regulatory category)

NL – no federal legal status

STATE LEGAL STATUS

The Division of Natural Heritage uses similar abbreviations for State endangerment.

LE - Listed Endangered

PE - Proposed Endangered

SC - Special Concern - animals that merit special concern according to VDGIF (not a regulatory category)

LT - Listed Threatened

PT - Proposed Threatened

C - Candidate

NL - no state legal status

For information on the laws pertaining to threatened or endangered species, please contact:

U.S. Fish and Wildlife Service for all FEDERALLY listed species;

Department of Agriculture and Consumer Services, Plant Protection Bureau for STATE listed plants and insects

Department of Game and Inland Fisheries for all other STATE listed animals

Conservation Sites Ranking

Brank is a rating of the significance of the conservation site based on presence and number of natural heritage resources; on a scale of 1-5, 1 being most significant. Sites are also coded to reflect the presence/absence of federally/state listed species:

Conservation Site Ranks Legal Status of Site

B1 – Outstanding significance FL – Federally listed species present
B2 – Very High significance SL – State listed species present
B3 – High significance NL – No listed species present

B4 – Moderate significance

B5 – Of general Biodiversity significance

Table 34: Amherst County Natural Heritage Resources

	able 34: Amner	bt County 11	aturar rici	lage Rest	Jurces		I	I	
Group Name	Scientific Name	Common Name	Last Observed	Global Rank	FWS Species of Concern	State Rank	Federal Status	State Status	SITENAME
Terrestrial Natural Community	Quercus rubra - Carya (ovalis, ovata) - Fraxinus americana / Actaea racemosa - Hydrophyllum virginianum Forest	Central Appalachian Montane Oak - Hickory Forest (Rich Type)	1999-07-20	G3G4		\$3\$4			COLE MOUNTAIN
Vascular Plant	Arnoglossum reniforme	Great Indian- plantain	2004-08-03	G4		S2			COLE MOUNTAIN
Terrestrial Natural Community	(Cephalanthus occidentalis) / Dulichium arundinaceum - (Persicaria hydropiperoides, Glyceria acutiflora, Proserpinaca palustris) Shrub Herbaceous Vegetation	Central Appalachian Mountain Pond (Threeway Sedge - Buttonbush Type)	2012-07-19	G1		S1			DANCING CREEK POND
Vascular Plant	Carex lupuliformis	False Hop Sedge	2012-07-19	G4		S1S2			DANCING CREEK POND
Vascular Plant	Polanisia dodecandra var. dodecandra	Common Clammy- weed	1993-07-20	G5T5?		S2			JAMES RIVER - BIG ISLAND SCU
Invertebrate Animal	Elliptio lanceolata	Yellow Lance	1997-09-23	G2G3	SOC	S2S3			JAMES RIVER - BIG ISLAND SCU
Vascular Plant	Polanisia dodecandra var. dodecandra	Common Clammy- weed	1997-07-21	G5T5?		S2			JAMES RIVER - BLACKWATER CREEK SCU
Invertebrate Animal	Lasmigona subviridis	Green Floater	ND	G3		S2		LT	JAMES RIVER - BLACKWATER CREEK SCU
Vascular Plant	Polanisia dodecandra var. dodecandra	Common Clammy- weed	1993-09-02	G5T5?		S2			JAMES RIVER - MAURY RIVER SCU
Vascular Plant	Vicia americana var. americana	American vetch	1992-09-14	G5T5		S1			JAMES RIVER GORGE
Vascular Plant	Spartina pectinata	Freshwater Cordgrass	1993-09-02	G5		S2			JAMES RIVER GORGE
Vascular Plant	Iliamna remota	Kankakee mallow	1999-07-07	G1Q	SOC	S1			JAMES RIVER GORGE

Terrestrial Natural Community	Fraxinus pennsylvanica / Andropogon gerardii - Panicum virgatum - Baptisia australis Wooded Herbaceous Vegetation	Piedmont / Central Appalachian Bedrock Floodplain Prairie	1993-09-02	G3	S2			JAMES RIVER GORGE
Terrestrial Natural Community	Fraxinus pennsylvanica / Andropogon gerardii - Panicum virgatum - Baptisia australis Wooded Herbaceous Vegetation	Piedmont / Central Appalachian Bedrock Floodplain Prairie	1993-07-20	G3	S2			JAMES RIVER GORGE
Invertebrate	Speyeria idalia	Regal	1956-06-18	G3	S1			JAMES RIVER
Animal		Fritillary						GORGE
Vascular Plant	Maianthemum stellatum	Starry Solomon's- plume	1992-09-14	G5	S1S2			JAMES RIVER GORGE
Terrestrial Natural Community	Aronia melanocarpa - Gaylussacia baccata / Carex pensylvanica Shrubland	High- Elevation Outcrop Barren (Black Chokeberry Igneous / Metamorphic Type)	2013-09-12	G1?	S1			MOUNT PLEASANT
Vascular Plant	Solidago randii	Rand's Goldenrod	2013-09-12	G5T4	S2			MOUNT PLEASANT
Vascular Plant	Poa paludigena	Bog Bluegrass	1999-06-22	G3	S2			NICHOLSON RUN
Terrestrial Natural Community	Acer rubrum - Fraxinus americana - Fraxinus nigra - (Betula alleghaniensis) / Veratrum viride - Carex bromoides Forest	Central Appalachian Basic Seepage Swamp	1999-06-22	G3	\$3			NICHOLSON RUN
Vascular Plant	Platanthera grandiflora	Large purple fringed orchid	1999-06-22	G5	S2			NICHOLSON RUN
Vascular	Triphora	Three birds	2006-09-07	G3G4T3T4	S1			NICHOLSON
Plant	trianthophora ssp. trianthophora	orchid						RUN
Invertebrate Animal	Pleurobema collina	James Spinymussel	1989-08-24	G1	S1	LE	LE	PEDLAR RIVER - NICHOLSON RUN SCU
Invertebrate Animal	Lasmigona subviridis	Green Floater	1989-11-12	G3	S2		LT	PEDLAR RIVER - PEDLAR MILLS - BROWNS CREEK SCU

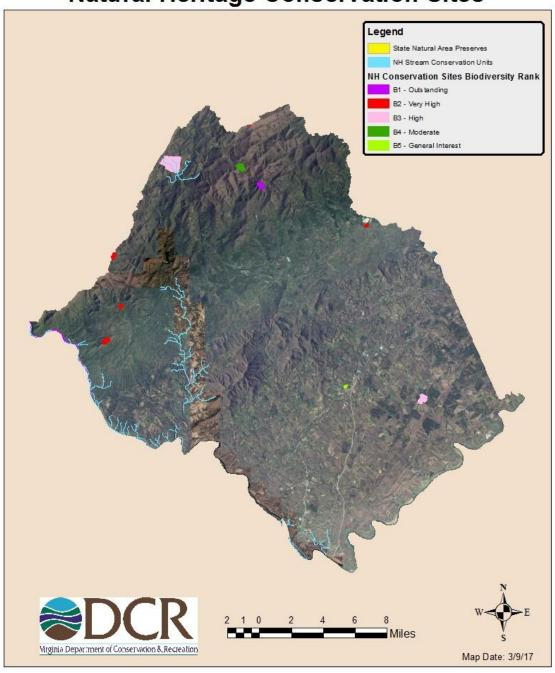
Invertebrate Animal	Lasmigona subviridis	Green Floater	1989-11-12	G3	S2		LT	PEDLAR RIVER - PEDLAR MILLS - BROWNS CREEK SCU
Invertebrate Animal	Lasmigona subviridis	Green Floater	2011-10-20	G3	S2		LT	PEDLAR RIVER - PEDLAR MILLS - BROWNS CREEK SCU
Invertebrate Animal	Pleurobema collina	James Spinymussel	2013-05-16	G1	S1	LE	LE	PEDLAR RIVER - PEDLAR MILLS - BROWNS CREEK SCU
Vertebrate	Ambystoma	Mole	2001-	G5	S2			PINEY RIVER
Animal	talpoideum	Salamander	2004 06 00	22.00				SWAMPS
Terrestrial Natural Community	Quercus phellos / Smilax rotundifolia / Carex (albolutescens, festucacea) Forest	Piedmont Upland Depression Swamp (Willow Oak Type)	2001-06-08	G2G3	S2			PINEY RIVER SWAMPS
Vertebrate Animal	Myotis septentrionalis	Northern long-eared Myotis	2012-07-17	G1G2	S1S3	LT	LT	PUNCHBOWL MOUNTAIN
Vascular Plant	Carex polymorpha	Variable Sedge	1994-07-20	G3	S2			PUNCHBOWL MOUNTAIN
Terrestrial Natural Community	(Cephalanthus occidentalis) / Dulichium arundinaceum - (Persicaria hydropiperoides, Glyceria acutiflora, Proserpinaca palustris) Shrub Herbaceous Vegetation	Central Appalachian Mountain Pond (Threeway Sedge - Buttonbush Type)	2012-08-17	G1	S1			SHEWEY RIDGE PONDS
Terrestrial Natural Community	Pinus virginiana - Quercus stellata - Quercus marilandica / Schizachyrium scoparium Woodland	Piedmont Ultramafic Woodland	2000-10-10	G2	SU			SHRADER LAKE
Vascular	Echinacea	Smooth	2000-10-10	G2G3	S2	LE	LT	SHRADER
Plant Terrestrial Natural Community	laevigata Fagus grandifolia - Quercus (alba, rubra) - Liriodendron tulipifera / (Ilex opaca) / Polystichum	Coneflower Northern Coastal Plain / Piedmont Mesic Mixed Hardwood Forest	2000-07-06	G5	\$5			SWEET BRIAR COLLEGE OLD GROWTH HARDWOOD FOREST

	acrostichoides Forest								
Invertebrate Animal	Lasmigona subviridis	Green Floater	2012-08-22	G3		S2		LT	TYE RIVER - JONES CREEK - BLACK CREEK SCU
Aquatic Natural Community	NP-Middle James- Buffalo Second Order Stream	NP-Middle James- Buffalo Second Order Stream	2011-01	G2G3		S2S3			WILLIAMS RUN OFF RT 10 SCU
Vascular Plant	Vicia americana var. americana	American vetch	1950-06-04	G5T5		S1			
Vascular Plant	Solidago uliginosa var. uliginosa	Bog Goldenrod	1967-08-18	G4G5T4T5		S2			
Vascular Plant	Rosa setigera	Climbing prairie rose	1988-04-22	G5		S1			
Vascular Plant	Goodyera repens	Dwarf Rattlesnake- plantain	1969-07-21	G5		S1			
Vascular Plant	Arnoglossum reniforme	Great Indian- plantain	1933-09-04	G4		S2			
Vascular Plant	Arnoglossum reniforme	Great Indian- plantain	2004-08-03	G4		S2			
Vascular Plant	Pseudognaphalium helleri	Heller's cudweed	1974-09-21	G4G5		S1			
Vascular Plant	Carex vesicaria	Inflated Sedge	1992-06-01	G5		S1S2			
Vascular Plant	Juncus brevicaudatus	Narrow- panicled Rush	1969-08-14	G5		S2			
Vascular Plant	Glyceria laxa	Northern Mannagrass	1967-06-14	G5		S1			
Vascular Plant	Eutrochium maculatum var. maculatum	Spotted Joe- pye-weed	1985-09-27	G5T5		S1	_		
Vascular Plant	Phlox buckleyi	Sword-leaf phlox	1980-05-13	G2	SOC	S2			

Table 35: Amherst County Conservation Sites

Conservation Site Name	Biodiversity Rank	Legal Status	Acres	Type of Site
Cole Mountain	B4	NL	135	Conservation site
Dancing Creek Pond	B2	NL	58	Conservation site
James River - Big Island SCU	B3	NL	92	Stream Conservation Unit
James River - Blackwater Creek SCU	B5	SL	17	Stream Conservation Unit
James River - Maury River SCU	B4	NL	18	Stream Conservation Unit
James River Gorge	B1	NL	5993	Conservation site
Mount Pleasant	B1	NL	109	Conservation site
Nicholson Run	B3	NL	663	Conservation site
Pedlar River - Nicholson Run SCU	B2	FL	14	Stream Conservation Unit
Pedlar River - Pedlar Mills - Brown's Creek SCU	B2	FL	54	Stream Conservation Unit
Piney River Swamps	B2	NL	44	Conservation site
Punchbowl Mountain	B2	FL	100	Conservation site
Rocky Mountain Glade	B2	NL	29	Conservation site
Shewey Ridge Ponds	B2	NL	103	Conservation site
Shrader Lake	B3	FL	181	Conservation site
Sweet Briar College Old Growth Hardwood Forest	B5	NL	34	Conservation site
Tye River - Jones Creek - Black Creek SCU	B2	FL	52	Stream Conservation Unit
Williams Run Off Rt 10 SCU	B3	NL	10	Stream Conservation Unit

Amherst County Natural Heritage Conservation Sites



Environment

For development proposals in environmentally sensitive areas, including higher elevation and steep-slope properties, the environmental impacts of the development and access roads should also be considered. It is important to maintain a balance between development and environmental objectives throughout the County. The following techniques are available for protecting the environment of the County.

Low Impact Development (LID)

LID is a stormwater management technique/philosophy designed to manage stormwater through replication of pre-development hydrologic conditions. Gaining popularity around the country, LID has six basic tenets:

- Minimize site disturbance/conserve open space;
- Reduce post-development impervious cover;
- Promote infiltration;
- Replicate pre-development flow patterns and times;
- Use decentralized practices; and
- Incorporate pollution control into site developments.

While many Virginia communities are exploring or have adopted voluntary LID programs, few have mandatory requirements. Although the benefits of LID techniques are applicable throughout all of Amherst County, they are particularly applicable in environmentally sensitive areas. Amherst County's adoption of LID as an optional or required approach to stormwater management would further the County's environmental and conservation objectives contained in this plan.

Riparian Easements

A riparian easement is a special type of conservation easement that applies only to a streamside or riparian zone mutually agreed upon by the landowner and the easement



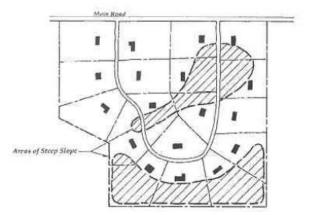
holder(s). Like all easements, a riparian easement is a legal agreement in which the landowner retains ownership and full control of the property, yet conveys certain specified rights to the easement holder(s).

Specifically, the landowner agrees to restrict uses that would harm the riparian zone and works with the easement holder to develop a management plan to ensure riparian zone protection. Typically, this is done by establishing and maintaining vegetation and limiting livestock access to the stream. Each easement is tailored to the property and the desires of the individual landowner. Again, depending upon the

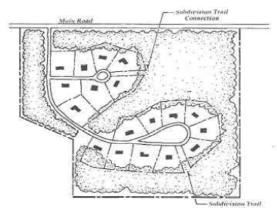
terms and timing of the riparian easement, significant tax savings can accrue to the property owner granting the easement.

Development on Ridge tops and Steep Slopes

Historically, the County has not regulated the placement of private roads, driveways or house sites. Due to the highly erodible nature of steep slopes and the potential difficulty of serving property accessed by steep driveways, it is prudent to establish guidelines for this type of activity. As a mountainous county, there is ample opportunity for Amherst's ridge tops to be denuded and built upon. Housing can be constructed on hill sides and mountains in a way that is not adverse or intrusive to our beautiful natural landscape. Steps should be taken now to ensure our views of higher elevations are not compromised. The County may wish to research and consider mountain/ridgeline protection ordinances. The ordinances should be applied to all lands identified as containing key/critical slopes, ridgelines, ridge areas, and scenic viewsheds.



Typical subdivision design disregarding environmental constraints and steep slopes. Source: Rural by Design



Subdivision with clustering provision which allows for open space and preservation of steep slopes, and ridgelines. Source: Rural by Design

Agricultural/Open Space Preservation

Existing County development regulations and incentives have allowed a land use pattern characterized by considerable residential development in the rural portions of the County. The County should consider all of the growth management tools available to Virginia localities and should adopt additional regulations, programs, and incentives to promote future development consistent with this plan. The objective of these regulations and incentives is to encourage and promote environmentally sensitive development throughout the County and to encourage development within designated public facility areas, thus conserving the County's rural agricultural areas, open spaces, and forested areas.

As Amherst County continues to experience residential, commercial and industrial growth, there will be continued pressure on the County's agricultural, open space, and forested areas to be developed for these uses. Of similar concern are inappropriate

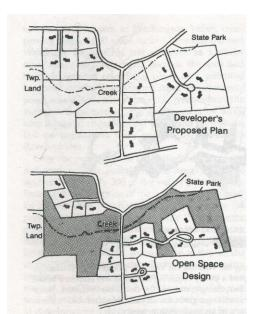
patterns of development on environmentally sensitive lands, including steep sloped properties located at higher mountain elevations within the western portions of the County.

The land use map shows clearly the pattern of scattered rural residential development that has historically occurred in the County. Much of this development has been "by-right"-consistent with zoning and subdivision laws in effect at the time of development.

An Agricultural¹¹ district should delineate areas where production from the soil is the most important use of land. Like any production or industrial area, the noise level, odors, traffic patterns, and hours of operation are different that what is normal to a residential area. The Agricultural district should be structured to minimize the conflicts that occur between incompatible uses.

The future land use map and policies contained in this plan attempt to promote a compact development pattern that takes advantage of existing and proposed public facility areas specifically those areas currently served by public water and sewer, or areas planned to be served by these facilities consistent with this plan and future updates to the Amherst County Service Authority Facility Plan. This future land use map should be used as a general guide for future County development patterns and as a general guide for the location of new water and sewer service areas.

As Amherst County continues to grow, there will be attendant requests to rezone agricultural and forestal areas to other use classifications or to allow higher residential densities in these areas. When these development requests occur, the economic and



Source: Rural by Design

quality of life benefits of agricultural and forested land uses should be considered, as well as the adequacy of public facilities and services in the area.

In developing this plan, the Planning Commission and CAC discussed the desirability of continuing the current patterns of unplanned rural residential development. It was the consensus of both groups that such development patterns should not be encouraged and should be discouraged through changes to the County's development guidelines and through the adoption of programs and incentives designed to promote the conservation of rural and environmentally sensitive areas.

Zoning and subdivision standards, use value assessments and taxation, and public facility

¹¹ Agriculture – The tilling of the soil, the raising of crops, horticulture, and gardening, including the keeping of animals and fowl, and including agricultural industry or business, such as dairies and similar uses.

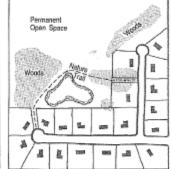
decisions are the tools now used by Amherst County to influence the timing and location of growth. Additional regulatory approaches are available to Amherst County, if it wishes for zoning and subdivision standards to play a larger role in shaping future land use patterns.

In addition, voluntary tools and programs are available to agricultural and rural property owners who wish to take steps to preserve their land holdings while obtaining a desired rate of return on their equity. These programs are voluntary and generally involve a partnership between the landowner and a governmental agency. Brief discussions of several regulatory approaches and voluntary programs are presented below.

Rural Cluster Development

As the name implies, residential cluster developments "cluster" allowable residential units/densities into one portion of a development site, thereby permanently preserving portions of the site as open space. Typically 30-50 percent of a cluster development site remains undeveloped. In a cluster development, the density allowed by the underlying





Source: Rural by Design

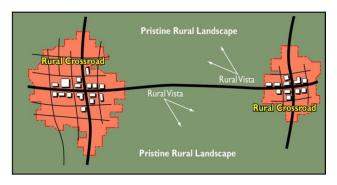
zoning district is "transferred" to a portion of the site, allowing for a more compact development. In addition to environmental benefits, cluster development can also be a strategy to reduce development costs.

Cluster provisions can be added to a zoning ordinance as a development option or as a requirement for subdivision in

some rural areas. Although mandatory provisions are more effective in preserving open space, voluntary options are more prevalent in Virginia jurisdictions.

Village Centers and Rural Commercial Nodes

Rural residents of the County benefit from having convenient access to commercial services. Some rural cross-road areas of Amherst County are appropriate locations for higher density housing and associated rural commercial development. These "Village Center" areas, if appropriately designed and served by adequate public facilities, can both contribute to meeting the County's housing and commercial service needs. The County, through designation of village centers, can promote the



Clustering development together assist in preserving rural vistas and promotes an efficient development pattern. Source: Dover Kohl and Partners

development of village center areas and rural commercial nodes.

Certain areas within the rural portions of the County, as shown on the future land use map contained in this Chapter, may be suitable for small scale village center areas and associated rural oriented commercial uses. Commercial uses within these "nodes" would meet the commercial and service needs of residents in the immediate area, and would generally not provide goods and services to a larger Amherst or regional community.

The following principles are used as a guide to the development and application of such regulations:

- Village centers areas should be located in areas with adequate access and public facilities.
- Allowable densities should be compatible with existing surrounding communities and not place a burden on public services and/or facilities.
- Commercial developments that are small in scale and rural in character may be an
 appropriate component of a village center area and may be appropriate at certain
 rural commercial nodes as shown on the future land use map. Building sizes
 should be limited, as should the size of parking lots. Architectural designs should
 reflect the surrounding natural and rural environment.
- Such commercial uses should provide goods and services designed to meet the immediate needs of surrounding rural residents.
- Signage at such facilities should be minimal. National branding, through signage or building design, is discouraged as incompatible with the rural area. Signage should not be backlit.
- Rural commercial uses should contain significant landscaping and should have minimal lighting except for security purposes.

Access to rural commercial properties must be strictly controlled for safety and traffic flow purposes.

Time Release Subdivisions

Time release subdivisions are a mandatory tool used to slow down the rate of growth and the number of new residential building lots in the rural areas of a jurisdiction. Under this approach, rural property owners are limited in the number of new lot divisions that can be created from a parcel during a specified period of time. For example, a property owner may only be allowed up to four divisions per parcel over a ten year period. This approach allows property owners some return on their land equity, limits development in rural areas, and channels a community's development demand to designated growth areas.

Agricultural and Forestal Districts

Agricultural/forestal districts are rural zones reserved for the production of agricultural and forestry products. At the request of a property owner, they are established by a local governing body according to state guidelines. In essence, a district constitutes a voluntary agreement between a landowner and the government that no new, nonagricultural uses will take place in the district. An agricultural/forestal district provides much stronger protection for farmers and farmland than does traditional zoning. Districts are established for a set period of time and can be renewed. During the life of a district, a landowner is prohibited from subdividing or developing the land for nonagricultural or forestal uses. Similarly, a local governing body is prohibited from rezoning land in a district to a nonagricultural classification or from making capital or community facility decisions that endanger the landowner's ability to maintain the land for agriculture or forestry use.

Amherst County's adoption of a local agricultural and forestall district enabling ordinance would set the stage for future district applications and would increase the County's ability to be proactive in its rural land preservation efforts.

Conservation Easements

Approximately 8,281¹² acres of land in Amherst County are protected by conservation easements. A conservation easement is a legal agreement in which a landowner retains ownership of his/her property while conveying certain specified rights to the easement holder. Conservation easements are usually given to a non-profit, charitable land conservation organization or a public entity. Easements can be tailored to meet the owner's wishes regarding the future use of his/her land. They can be for a specific time period or can be granted in perpetuity. Typically, a conservation easement restricts development or uses that would destroy natural, scenic, or historic areas while at the same time allowing other traditional uses such as farming.

Depending upon the terms and timing of the easement, significant tax savings can accrue to the property owner granting the easement.

Purchase of Development Rights (PDR)

This program is essentially the same as a conservation easement (previously described), except that the easement value (i.e. the development rights) are purchased from the landowner, rather than the landowner donating the easement and taking advantage of the tax benefits. Each landowner needs to determine whether selling an easement or donating one and taking advantage of the tax benefits better fits his/her financial situation.

This option has been used extensively in Maryland, Pennsylvania, and other states. Currently in Virginia, the City of Virginia Beach and Albemarle County have adopted local PDR programs. The funds for this program are typically generated by designating a small portion of an existing tax or by actual tax appropriation. The Commonwealth of

_

¹² Virginia Outdoors Foundation, November 2017

Virginia has set aside funds for this purpose and may in the future dedicate a source of funding for PDRs.

Sliding Scale Zoning

Sliding scale zoning limits the number of times that a parent parcel (a parcel existing on the date of ordinance adoption) can be split, based on its size, i.e., the larger the parcel the more splits that may occur, up to a maximum number established. A larger minimum parcel size is also established.

Unlike exclusive use zoning, sliding scale zoning allows some non-farm residential development without special land use or other reviews. Sliding scale zoning can be useful in agricultural areas where there are significant development pressures and land speculation. The use of sliding scale zoning is most effective in areas where a wide range of parcel sizes exist and non-farm residential development has already begun to occur.

Minimum and maximum building lot sizes can be used to encourage the location of non-farm development on less productive farmland and/or in areas where development is more concentrated to direct growth onto already fragmented land. The use of buffer areas is highly recommended to avoid land use conflicts between new residential development and agricultural uses. Since this method does permit some use of land for non-agricultural uses, it allows communities to avoid a claim that land has been "taken" without compensation of the location of non-agricultural uses.

Conservation Reserve Program (CRP)

The program is administered by the United States' Department of Agriculture's (USDA) Commodity Credit Corporation (CCC) through the Farm Service Agency (FSA).

Established in 1985, the CRP encourages farmers to voluntarily plant permanent areas of grass and trees on land that needs protection from erosion, acts as windbreaks, improves water quality or provides food and habitat for wildlife. The farmers must enter into contracts with the CCC lasting between 10 and 15 years. In return, they receive annual rental payments, incentive payments for certain activities, and cost share assistance to establish this protective vegetation.

Conservation Reserve Enhancement Program (CREP)

CREP is a voluntary initiative using state, federal, and nongovernmental funding to help solve environmental problems. The objective is to share costs and resources to address specific local environmental problems in designated target areas.

Specific financial incentives encourage farmers to enroll land in targeted areas in CREP contracts for designated environmental practices such as riparian buffers, grass filter

_

¹³ Sliding Scale Information from: Kalkaska County, MI. Website

strips, or wildlife habitat. Incentives can include cost-share assistance for establishing the designated practices, special rental rates, or one-time payments.

A landowner may establish both a CREP contract and a riparian easement on his/her property, reaping the benefits of both programs.

Infill Development

One important objective of the proposed utility boundary is to encourage more compact infill development, which would allow the County to provide public utilities and services more efficiently. Other benefits of compact development include:

- Protection of productive agricultural land and open space;
- Greater opportunity for higher densities, mixed use developments;
- Redevelopment of existing commercial properties;
- Development of vacant and underutilized property; and
- Increased opportunity to accommodate affordable housing and provide diversity of housing types and choices.

There are two primary ways to foster more compact infill development. The first is to reinvest in existing neighborhoods in order to make them attractive places to live by introducing those amenities that are missing. The County must also become more proactive in code enforcement in deteriorating neighborhoods to prevent further decline. Attracting people back to the County's older neighborhoods will help to take some of the development pressure off undeveloped and rural land.

A second method to promote a more efficient development pattern is to encourage development within the proposed designated growth area that is predominantly around the Madison Heights and Town of Amherst area. A wide range of development models are available to encourage such development, such as cluster development, greenbelt, and traditional neighborhood development (TND). Cluster or open space development may be more appropriate in areas where there are sensitive environmental concerns such as floodplains, sinkholes, and steep slopes.

Brownfield Sites

Brownfield sites also provide an opportunity for redevelopment. A brownfield site by definition is "developed real estate, generally in an urban setting, which is contaminated to some degree by years of use." These previously developed properties are generally within previously developed areas and have access to utilities. A brownfield site could be



as small as the vacant corner gas station that once held underground storage tanks or as large as a manufacturing facility that may have dumped wastes on its property.

There are, however, some challenges to redeveloping brownfield sites. Brownfield sites often include abandoned or dilapidated buildings on sites where the soils are contaminated or are perceived to be contaminated. The cost to clean up contaminated property can often be exorbitant a fact that might deter many investors from attempting to redevelop these properties. The properties then remain vacant, often become rundown, and become a detriment to the surrounding neighborhood.

There are many incentives programs offered by the federal government. For example, the Brownfield's Economic Development Initiative (BEDI) is a competitive grant program that Housing and Urban Development administers to stimulate and promote economic and community development. BEDI is designed to assist communities with the redevelopment of abandoned, idled, and underused industrial and commercial facilities. BEDI grant funds are primarily targeted for use with a particular emphasis upon the redevelopment of brownfield sites in economic development projects and the increase of economic opportunities for low and moderate income persons. The purposes of the BEDI program are to spur the return of brownfields to productive economic use through financial assistance to public entities in the redevelopment of brownfields and to improve the viability of a project financed with the Section 108 guaranteed loan authority.

In summary, Amherst County has significant opportunities to be more proactive in the realm of agricultural, open space, and rural land preservation. Specifically:

- The Planning Commission should annually monitor rural and mountain development patterns to determine the location of new development and the rates of growth in these areas.
- The Planning Commission and Board of Supervisors, through the recommendation and adoption of this plan, should state their commitment to preservation objectives.
- The Planning Commission and Board of Supervisors should use the future land use map contained in this plan as a general guide for determining the desired location of new development.
- In evaluating development proposals, the Planning Commission and Board should consider the adequacy of existing or planned public services and facilities in the area and the impact the development will have on these services and facilities. If necessary facilities are planned, the timing of the planned new service or facility must be considered.
- The County should adopt voluntary or mandatory rural cluster provisions and consider subdivision ordinance amendments limiting the number of rural lots that can be created during a specified time period. The adoption of an exclusive agricultural zoning district should also be explored.

- The County should consider adopting sliding scale zoning to preserve open space, provide a method with greater flexibility than large lot zoning and reduce the density of development in the A-1 Agricultural Residential District.
- Commercial and/or industrial developments that are approved in the rural portions
 of the County should be small in scale and of a design character that is consistent
 with a rural environment.
- The County should research the other preservation tools presented in this plan and be willing to provide information and administrative support to property owners who wish to pursue a particular preservation strategy. In this regard, the County should also explore issues associated with adopting a local PDR program, including possible sources of funding for such a program.
- The County should support the activities of local land trusts and the environmental organizations in their efforts to voluntarily preserve critical agricultural and open space areas in the County.
- The County should work closely with the Natural Resources Conservation Service and the Virginia Department of Forestry to insure that private timbering operations in the County are undertaken using approved techniques in an environmentally sensitive manner.

FUTURE LAND USE

The Future Land Use Map serves as a general guide for the future development of Amherst County. Both public and private sector decision makers may use this map. The Planning Commission and Board of Supervisors can use this future land use map as one source of information when planning public facilities or evaluating land use requests. The map may also serve as a general guide for private investment, indicating the location and type of future desired development.

This map presents a generalized overview of desired land use locations within the County. The map is not intended to be parcel-specific. Zoning categories are to be based on the general profiles developed on the map. The specific location of future land uses will be determined by the zoning ordinance and, when required by the zoning ordinance, Commission and Board review of specific land use requests. Such review will consider the compatibility and benefits of the use and the land use impacts of a specific use on the surrounding neighborhood and larger community.

Eleven future land use categories are shown on this map they are:

Public/National Forest

This category designates National Forest lands and public lands owned by the federal, state, and County government as being distinct from non-public properties.

Conservation/100 Year Floodplains

This category includes steeply sloped lands (>25 percent), land protected with known conservation easements and floodplain areas. Future development in these areas should be prohibited or extremely limited.

Institutional

This category designates the location of major institutional sites in the County such as Sweet Briar College, Old Dominion Job Corps, and the Central Virginia Training Center.

Agricultural Limited

This category includes land areas in the rural portions of the County where agricultural¹⁴ and forestry uses are the dominant land use. Large lot single-family development may exist within some of these areas.

Family divisions within the Agricultural Limited district shall be in accordance with the Code of Virginia guidelines for land divisions.

1/

¹⁴ Definition of Agriculture (according to the Amherst County Zoning Ordinance, 2007) – The tilling of the soil, the raising of crops, horticulture, and gardening, including the keeping of animals and fowl, and including agricultural industry or business, such as dairies and similar uses.

The conflicts between farming and rural non-farm development (residential) should be minimized as the needs of farming are acknowledged and non-farm development is accommodated as a subordinate use. When nonagricultural land uses extend into agricultural areas, farms often become the subject of nuisance suits. As a result, farmers are sometimes forced to cease operations. Many others are discouraged from making investments in farm improvements. In recognition of the farmer's "right to farm" without being restricted by neighboring residential areas, hours of operation of farm equipment restrictions on odor-producing fertilizers and other restrictions designed to limit the perceived negative impacts associated with reasonable farming practices should not be imposed on farming activities within the Agricultural District. The general intent of the Agricultural District is to encourage farming and maintain rural qualities in areas so designated in the County.

The Agricultural District as a component of the Comprehensive Plan is not limited to traditional farming; it extends to all aspects of the County's rural character. Agricultural land refers not only to tilled fields, but it refers also to open fields, pastures, and woodlands which are either prospects for additional farm acreage or are valuable for their many contributions to the environment and for their appearance. Agriculture-related or support industries (farm implement dealers, supply services, storage and processing facilities, etc.) should be permitted within this district in recognition of the support they provide to the farming community.

Future development of these should consider the following factors:

- Larger tracts should be considered;
- Large subdivisions should require a traffic impact analysis per VDOT guidelines provided by the developer; and
- Divisions served by a private road not meeting VDOT requirements should be limited by the number of lots and number of acres per lot.

Low Density Residential

This category includes areas where larger lot residential development is encouraged as a transition between the County's agricultural and medium density residential areas. These development areas generally have public water and lack public sewer; however, water lines should be encouraged to be extended within the designated growth boundary.

Medium Density Residential

This category includes areas where suburban patterns of residential development have occurred and are encouraged to occur in the future. Although single-family homes are the predominant land use in this category, higher density residential development such as duplexes and apartments may also be suitable. Allowable future densities in these areas should be based upon the availability and adequacy of public services and facilities and the compatibility of the proposed land use with surrounding properties. Public water and/or sewer typically serve or are planned for these areas. Most of these areas will be located in the southern portions of the County.

Medium Density Residential areas consist of three sub-districts based on different types of structures and population densities designed to stabilize and protect the essential character of the sub-district. These districts should be developed as follows:

Future developments within the Medium Density Residential units should consider the following factors:

- Multi-family dwellings of five or more units must be supplied with public water and sewer;
- All developments consisting of five or more housing units should require access roads built to VDOT standards; and
- Developments may require a traffic impact analysis per VDOT guidelines.

High Density Residential

This category includes areas where densities are increased with the availability of public water and sewer services. Single-family, multi-family, planned unit development, and townhouses are all permitted uses in this district. High density residential uses should be developed along roads that can handle adequately an increase in traffic and can accommodate more intensive uses. High density residential uses should also be encouraged to locate near public transit routes (e.g., Greater Lynchburg Transit Company).

Future developments within the High Density Residential units should consider the following factors:

- All high density residential should be served with both water and sewer;
- All roads should be built to VDOT standards;
- Developments may require a traffic impact analysis per VDOT guidelines;
- All developments should provide for improved pedestrian accessibility; and
- Access to mass transit should be provided for all developments.

Residential Mixed Use

This category designates areas that are densely populated with traditional neighborhood grid-like streets, where less intensive commercial activities can co-exist with surrounding residential uses. The intention of these areas is to allow development of mixed-use, pedestrian-oriented, activity centers containing a variety of uses, including residential, supporting commercial, cultural, educational, and other public and private uses, while encouraging redevelopment and reinvestment in residential and supporting commercial areas. These areas are served by public sewer and water, and its design standards encourage the use and implementation of sidewalks, good lighting practices, and underground utilities.

Future developments within Residential Mixed Use areas should consider the following factors:

- Developments may require a traffic impact analysis per VDOT guidelines;
- All developments should provide for improved pedestrian accessibility;

- Access to mass transit when available, should be provided for all developments;
- All new developments or expansions that increase the floor area by twenty (20) percent or greater must provide sidewalks that parallel the public street;
- Commercial developments will not be permitted to have any outdoor storage;
- Commercial developments will be subject to lighting standards.

The Residential Mixed Use District (RMU-1) comprises the land that is commonly referred to as "Old Town" Madison Heights which overlooks onto downtown Lynchburg, and its associated surrounding boundaries are: Route 163 to the west, Route 210 to the north, U.S. Route 29 Business to the east and the James River to the south.

Mixed Use / Traditional Neighborhood Development

This category designates areas that are located within County's designated Urban Development Area(s) (UDA), at least 40 acres in area, and served by public sewer and water, where projects feature a mix of land uses and building types closely linked by a network of streets, sidewalks, formal and informal open spaces, and trails. Projects and development will reflect the following characteristics:

- 1. Compact development with defined edges and a distinct neighborhood center.
- 2. Buildings and streets that are pedestrian- and public transit-oriented.
- 3. A mix of residential, commercial, civic, and open space uses located close to one another to reduce traffic congestion, travel demand and dependence on automobiles.
- 4. A mix of housing styles, types, and sizes to accommodate households of all ages, sizes and incomes.
- 5. A system of narrow, interconnected streets with sidewalks and bikeways.
- 6. Public transit as a viable alternative to the automobile by organizing appropriate building densities.
- 7. Preservation of significant environmental features and incorporation of such features into the design of new neighborhoods.
- 8. Design and development consistent with the County's Comprehensive Plan.

Additional information relating to Mixed Use / Traditional Neighborhood Development area(s) is given in: "Chapter VII: Urban Development Areas: Back to the Future."

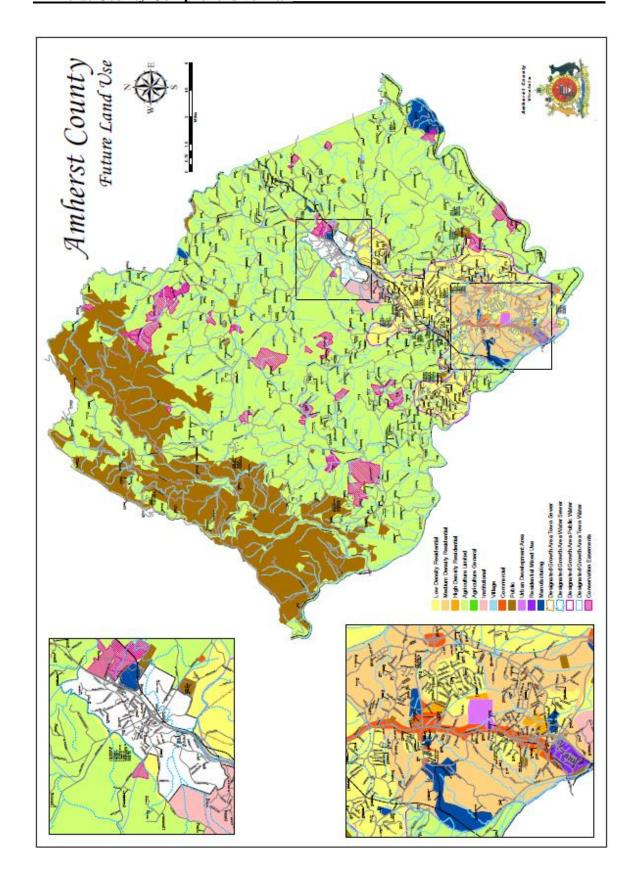
Commercial

This category designates areas where commercial developments have occurred and where future urban suburban commercial developments have been encouraged. Commercial developments should be grouped in areas where extended business hours and high traffic volumes can be accommodated. Consideration should be given to limiting dark sky

lighting effects, stormwater runoff, and the number of entrances and exits to state highways. Efforts should be made to maintain as much of the natural topography as possible thereby limiting grading and fill requirements. Public water and sewer should be supplied for these areas wherever possible.

Industrial

The industrial land use category is designated to show those areas where major industrial activities exist and/or are planned. Industrial developments should be grouped in areas served by adequate highways and public utilities, when practical. In general, industrial structures (buildings, parking areas, etc.) should be separated from residential areas and schools by setbacks of a minimum of 200 feet. Structure heights should be approved by the Board of Supervisors. Consideration should be given to limiting dark sky lighting effects, stormwater runoff, noise, and maintenance of natural topography.



LAND USE GOALS, OBJECTIVES, AND STRATEGIES

Goal #1

To accommodate future population growth in a planned manner.

Objective #1

Adopt zoning and subdivision ordinance incentives and regulations necessary to implement the growth management policies contained in this plan.

Strategies:

Adopt regulations that encourage development in the designated growth areas (areas served by public water and sewer) of the County.

Support tourism and agritourism-related businesses and planned unit developments that are complimentary to agricultural land uses along the US-29N and Route 151 corridors in the northern part of the County to capitalize on the growth of tourism and agritourism businesses and developments in the region.

Amend the County's zoning and subdivision ordinances to include provisions for cluster housing in appropriate areas of the County.

Evaluate all current zoning and subdivision ordinance standards and procedures and study the impact of such developments in the rural portions of the County.

Amend the County's zoning and subdivision ordinances to require the extension of public water and wastewater facilities to serve large developments if the new development is within 2,000 feet of existing water and wastewater facilities and is within the County's and ACSA's designated water or wastewater growth area, as shown in this plan.

Amend the County's zoning and subdivision ordinances to include provisions for residential mixed use areas that promote convenient access to less intensive commercial services within and for appropriate existing and new traditional neighborhood developments that are not located within designated Urban Development Areas.

Objective #2

If funds are available, the County should develop an updated water and sewer master plan following each revision of the comprehensive plan.

Strategies:

Request that the public service authority retain consultant services to prepare an updated water and sewer master plan for Amherst County consistent with the growth objectives contained in this plan.

Objective #3

Allow and encourage appropriately scaled residential and commercial development to locate in Amherst County's "Village Center" communities.

Strategies:

Amend the County's official zoning ordinance to include standards for the development of the County's Village Center areas.

Objective #4

Plan, fund, and/or approve only those public capital improvements that are consistent with this plan.

Strategies:

On an annual basis, evaluate the County's six-year secondary road plan to ensure that all planned projects are consistent with this comprehensive plan.

Continue to prepare/update a five year capital improvement plan each year to identify and fund public capital improvement projects that are consistent with this plan.

Goal #2

To promote the preservation and use of open space and encourage viable agricultural and forest land uses to protect the County's natural beauty, rural character, wildlife habitats and water resources.

Objective #1

Identify key open spaces within the County.

Strategies:

Prepare an open space master plan based on the County's GIS conservation mapping system.

Determine criteria of attributes for desired open space such as minimum acreage, visibility, and aesthetic value.

Objective #2

Enhance public land access where funding may be available.

Strategies:

Develop more County lake recreational access points, through grant funding and user fees.

Expand James River access points.

Continue expansion of Riveredge Park Trail, Percival Island bike trail connector and Virginia Blue Ridge Railway Trail.

Study the feasibility of developing the old Southern Railway bed along Harris Creek into a hiking/biking trail.

Encourage volunteer effort coordination with National Forest Service for maintenance of trails and picnic areas.

Objective #3

Provide and/or support economic incentives to encourage the preservation of open space, agricultural, and forestal lands.

Strategies:

Continue and expand the use of the Use Value Assessment (land use tax) program in Amherst County.

Support agricultural and forestal district programs in Amherst County and promote its use to agricultural and forestall land owners.

Consider adopting a purchase of development rights (PDR) program for Amherst County based upon the model ordinance prepared by the Virginia Department of Agricultural and Consumer Services.

Support the conservation initiatives, such as the acquisition of conservation easements, of local conservation organizations.

Increase awareness of the Land Use Program and promote its use as a land preservation tool.

Consider adopting additional penalties for property taken out of the Land Use Program to help fund a purchase of development rights program.

To be cost effective, work with the Central Virginia Land Trust and the Virginia Outdoor Foundation due to their ability to leverage grant funding with modest local contributions.

Objective #4

Increase available funding for open space and agricultural land conservation initiatives.

Strategies:

Request that the General Assembly continue the land conservation fund and increase the funding for this program.

Consider including funding in the County's annual budget for the implementation of a purchase of development rights program.

Explore the use of dedicated local revenue sources such as Land Use Program rollback taxes as source of funding for a purchase of development rights program.

Objective #5

Initiate/support public education programs on conservation and low impact development techniques.

Strategies:

Work with the Robert E. Lee Soil and Water Conservation District and Central Virginia Land Conservancy to design and offer at least one conservation seminar per year on topics such as best management practices, conservation easements, and low impact site design.

Objective #6

Enhance existing and explore new conservation programs.

Strategies:

Place additional emphasis on obtaining private, state, and federal grants for conservation efforts.

Consider additional funding for R.E. Lee S&WC District.

Objective #7

Promote retention of agricultural and forest land use in the County.

Strategies:

Maintain support for the Extension Service.

Encourage and promote existing rural entrepreneurial businesses.

Maintain agricultural education as part of the high school curriculum.

Encourage and establish programs for the mentoring of next generation farmers.

Goal #3

Minimize the negative environmental impacts of new and existing residential, commercial, and industrial development.

Objective #1

Promote environmentally sensitive stormwater management through the use of BMP's, low impact development, and other techniques.

Strategies:

Consider requiring the use of low impact development techniques in the County's Zoning and Subdivision Ordinances.

Continue to support low impact development standards for the County's Watershed Protection Districts and other environmentally sensitive areas. Also establish zoning and subdivision ordinance incentives for the use of these techniques in other portions of the County.

Adopt available models to design a low impact manual for Amherst County use.

Objective #2

Ensure that all new development not served by public water and sewer has adequate potable water and wastewater facilities.

Strategies:

Maintain County's Zoning and Subdivision Ordinance requiring all new private septic systems have a suitable, reserve drain-field space. Ensure that both are shown on the subdivision plat.

Continue to support efforts to require that private wells in new development be permitted, constructed, and approved by the Department of Health prior to the issuance of a certificate of occupancy.

Consider requiring all subdivisions to meet the same soil evaluation standards for on-site wastewater systems and requirements of the watershed protection ordinance when located within those overlay districts.

Objective #3

Protect the County's water and air resources from degradation.

Strategies:

Locate new industries on the basis of the impact of their waste discharge and storm runoff on local waterways.

Consider a County riparian buffer program for waterways.

Cooperate with the Robert E. Lee Soil and Water Conservation District in a voluntary riparian buffer easement program.

Rely upon and support the Federal Environmental Protection Agency's ambient air quality standards.

Prohibit development in river and stream corridors, especially floodplains (100 year) and wetlands.

Encourage agricultural compliance with Chesapeake Bay protection guidelines by extending or expanding financial incentives.

Goal #5

To protect our scenic view sheds.

Objective #1

Reduce light pollution.

Strategies:

Work with local electric companies to begin installing neighbor-friendly, shielded fixtures and retrofit existing fixtures with shields.

Consider the adoption of zoning ordinance standards that limit the impact of site lighting for new or expanded construction.

Objective #2

Preserve and enhance scenic corridors.

Strategies:

Identify gateways to the County and scenic corridors, and apply special zoning and littering controls including increased fines for littering.

Provide and enforce regulations limiting placement of abandoned vehicles, household items, etc. in view of public rights-of-way.

Objective #3

Encourage the protection of steep slopes and ridgelines.

Strategies:

The County may wish to research and consider establishing a mountain/ridgeline protection ordinance and enforce guidelines for building lots and access roads to new developments.

Goal #6

To support development and redevelopment of sites with higher density potential.

Objective #1

Facilitate Planned Unit Developments (PUD) and mixed use communities.

Strategies:

Work with Service Authority and Health Department to identify best practices to be considered within PUDs.

Review and consider bids on County property such as Winton Country Club.

Support development of retirement communities within Amherst County.

Objective #2

Work with various properties and agencies to support the redevelopment of existing or upcoming vacant structures.

Strategies:

Work with General Assembly to identify and demolish derelict buildings.

Amherst County Comprehensive Plan

Continue to understand timeline for Central Virginia Training Center (CVTC) closing.

Work with the Virginia Department of General Services and Economic Development Authority (EDA) to attract appropriate proposals for redevelopment of the CVTC property.

Assess and market properties for their highest and best use.

CHAPTER VII: URBAN DEVELOPMENT AREAS: BACK TO THE FUTURE

One legacy of the planning and zoning practice across much of the United States post-World War II has been to promote a segregation of land uses into discrete and uniform residential, commercial, and industrial categories. The initial intent, to protect public health and welfare by removing noxious influences from residential areas, was valid. However, the result has been to segregate uses in suburban areas to such an extent as to create a total reliance on automobile travel for activities which formerly were located within convenient walking distance in older, more mixed-use urban settings. Such settings remain in cities and towns across Virginia, their familiar development patterns should be encouraged in suburban areas as well, by promoting mixed use forms. As Amherst County moves into the 21st Century, four forms of mixed-use are encouraged and recommended as follows:

- The first type includes single buildings, or clusters of connected buildings, which incorporate two or more complimentary uses, as in the placement of offices or apartments above ground-floor retail businesses, a pattern common in many Virginia downtowns.
- The second type comprises areas where one well established use predominates, but where well placed complimentary uses are appropriate. Examples include residential areas within which neighborhood churches, schools, and corner stores can all be accommodated.
- The third type consists of centers with mixes of uses and activities that act as multi-purpose destinations. These centers are characterized by shared parking and strong pedestrian linkages, where a variety of activities such as shopping, dining and entertainment can be accommodated by a single trip. The introduction of housing into such mixed use centers has become a common feature in many parts of Virginia.
- The fourth type comprises large scale planned developments designed to integrate a variety of complimentary uses. Examples include traditional neighborhood developments ("TNDs") which simulate urban settings with a compact, walkable mix of varied housing types, as well as neighborhood shops, services, and other amenities. Likewise, office parks and employment centers incorporating complementary activities such as restaurants, recreation, health clubs, day care and other services to meet daily needs of workers and visitors are included in the category of planned mixed-use developments.

All of these forms represent substantial opportunities to promote a more diversified, sustainable pattern of land uses and activities in Amherst County. They are suitable both in urban areas in need of reinvestment and in suburban or fringe areas, where they provide a sustainable alternative and antidote to sprawl. Mixed use development, when properly planned and located, can help reduce auto trips, promote a more walkable environment and help expand the supply of higher density, affordable housing near employment and activity centers.

Designated Growth Areas

As noted in Chapter V of this Plan, when a community decides to reduce the amount of development that can occur in areas that are desired to remain rural, it is prudent to balance that with areas intended to accept development. Chapter V recommends Designated Growth Areas consisting of existing and planned public utilities, services and facilities within Amherst County. The Plan anticipates directing future growth toward these areas in an effort to create population and service hubs for the County, providing attractive places to live and work. By the same token, directing growth toward Designated Growth Areas will retain a majority of the County as primarily rural, offering alternative lifestyles and maintaining agriculture and forestry as a way of life.

Within the Designated Growth Areas, it is anticipated that all public spaces in residential areas become increasingly pedestrian friendly through a variety of measures promoted by Amherst County and in collaboration with other governmental agencies and the private sector. These may include the construction, improvement and maintenance of public squares, parks and pedestrian connections, and the attention to street design details such as landscaping, lighting, and provision of attractive street furniture. Residential, office, civic, and commercial areas in the Designated Growth Areas should have convenient access by foot and bicycle. Additional effort should be expended to ensure that mixed-use development is featured as the preferred land use pattern in the Designated Growth Areas.

Incentives are the primary mechanism for directing growth toward the Designated Growth Areas. Incentives can include place-making amenities such as street lighting, landscaping, street furniture, sidewalks, and trails that are provided at public expense within these areas alone. Such amenities would be in addition to the provision of community facilities and services such as water and sewer, schools and libraries. In addition to the provision of place-making amenities, Amherst County will continue to provide timely review of development applications within the Designated Growth Areas, including both the Residential Mixed Use District (RMU-1) and the Urban Development Area (UDA).

Urban Development Area Generally

In 2007 the Virginia General Assembly embraced the philosophy of balancing urban and rural areas by adding Section 15.2-2223.1 to the Code of Virginia requiring high growth counties (localities with a population at least 20,000 and a growth rate of 5 percent or more between the most recent decennial censuses), including Amherst County at the time, to designate Urban Development Areas in their comprehensive plans by July 1, 2011. As defined by the Code of Virginia, Urban Development Area means an area that is (i) appropriate for higher density development due to its proximity to transportation facilities, the availability of a public or community water and sewer system, or a developed area and (ii) to the extent feasible, to be used for redevelopment or infill development.

When 2010 census data became available, Amherst County determined that it was no longer required to comply with the statute due to a drop in its growth rate; however, the appointed and elected officials of the County recognize that positive benefits can be realized by encouraging a more compact growth pattern and by permitting innovative planning and zoning techniques within certain areas. Therefore the County has elected to designate an Urban Development Area within the already defined Designated Growth Area that provides for the following:

- 1. Development of up to four single-family residences, or six townhouses, or 12 apartments or condominium units per developable acre, and a floor area ratio of up to 0.4 per developable acre for commercial development, or any proportional combination thereof.
- 2. An area sufficient in size to meet projected residential and commercial growth for at least 10 but not more than 20 years; development may be phased over the 20-year period.
- 3. Development that promotes the principles of traditional neighborhood design principles, including but not limited to (i) pedestrian-friendly road design, (ii) interconnection of new local streets with existing local streets and roads, (iii) connectivity of road and pedestrian networks, (iv) preservation of natural areas, (v) mixed-use neighborhoods, including mixed housing types, with affordable housing to meet projected family income distributions of future residential growth, (vi) reduction of front and side yard building setbacks, and (vii) reduction of subdivision street widths and turning radii at subdivision street intersections is encouraged within the UDA, in accordance with the zoning ordinance.
- 4. Direction of federal, state and local transportation, housing, water and sewer facility, economic development, and other public infrastructure funding for new and expanded facilities to the UDA, to the extent possible.
- 5. Reexamination and, if necessary, revision of the size and boundaries of the UDA every five years, in conjunction with the review of this Comprehensive Plan and in accordance with the most recent available population growth estimates and projections.
- 6. Continued cooperation and consultation between Amherst County and Region 2000 partner localities to promote orderly and efficient development within the region.

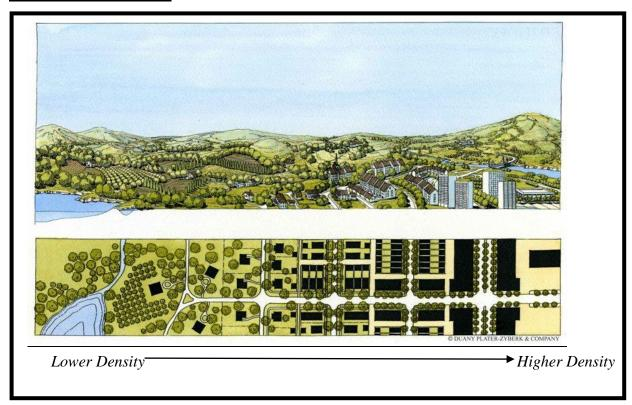
The area designated as a UDA consists of vacant land fronting on Route 29 Business, as shown on the County's future land use map. The area is located within the County's Designated Growth Area, in proximity to major transportation corridors and has access to public water, sewer and line electric utilities. Financial and other incentives for development within the UDA are outlined in the Plan and provided as part of Amherst County's timely review of development applications within Designated Growth Areas.

UDA Policies

Amherst County has elected to designate an Urban Development Area (UDA) to serve as a focal point for growth over the next 10-20 years. Development within the UDA is encouraged to be compact and designed to accommodate pedestrian and vehicular traffic. It is anticipated that traditional neighborhood design and conservation design principles will be featured along with a full complement of services and amenities. Provision for transit facilities or stops is also anticipated as density increases. The corresponding UDA land use category is expected to accommodate the following densities: up to four single-family residences, or six townhouses, or 12 apartments or condominium units per developable acre, and a floor area ratio of up to 0.4 per developable acre for commercial development, or any proportional combination thereof. Within the UDA, design standards incorporating the principles of new urbanism and traditional neighborhood development are encouraged through the use of the corresponding TND zoning district. Other applicable UDA policies are as follows:

- 1. Development within the UDA should function as a mixed use activity center with medium scale office, retail, service and civic uses, with higher density housing in the core. Development within the UDA should generally consist of a minimum of two-story and a maximum of three-story buildings with minimal views of parking areas from the street.
- 2. Overall densities in the UDA should be village-like in terms of scale and intensity, with a mixture of high density mixed use development ranging from single family attached and multi-family residential units and 0.4 commercial floor area ratio (FAR) at the core, or most intense portion of the development, and single family detached to small lot single family detached residential units and 0.25 commercial FAR at the edges. The sought-after effect being one of a "transect" illustrated below, or a transition away from the taller, denser core area toward a lower density development pattern at the fringe that is compatible with surrounding development.

Figure 11: The Transect



- 3. Development within the Urban Development Area is intended to be efficient, compact, mixed-use and pedestrian-oriented with a range of residential densities, providing active, passive, and natural open space that is fully integrated into the County's rural areas through a network of connected trails and walkways.
- 4. The Urban Development Area will provide for a mix of land uses including dwellings, commercial and office uses, personal and household service establishments, institutional uses, public facilities, parks, playgrounds and other similar uses meeting the needs of the adjoining neighborhoods.
- 5. The land use mix (measured as a percentage of the land area) in the Urban Development Area should generally reflect the ratios described in the table and illustration below:

	Table 36: Land Use Type	Minimum	Maximum
a.	Residential	25%	40%
b.	Commercial Retail & Services	20%	45%
c.	Office	10%	25%
d.	Civic Uses	10%	No Maximum
e.	Public Parks & Open Spaces	10%	No Maximum

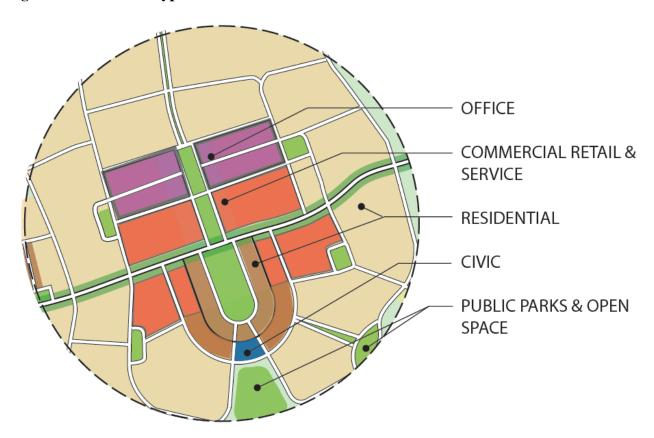


Figure 12: Land Use Type Illustration

Example of Mixed Uses in a UDA

The development of Urban Development Areas should be phased to achieve acceptable levels of transportation service through the available mix of transportation modes. An overall concept plan should be developed so the interrelationship of its parts (residential, commercial, office, civic, public open space, and transportation network) can be evaluated.

URBAN DEVELOPMENT AREA GOALS, OBJECTIVES, AND STRATEGIES

Goal #1

Concentrate housing, commerce and public facilities in a mixed-use pattern within designated urban development areas.

Objective #1

Encourage higher density and alternative housing types with Urban Development Areas.

Strategies:

Consider designating other areas within the County's designated growth area as UDAs.

Develop a new zoning district for the UDA featuring traditional neighborhood design principles that will allow:

- a. Mixed-use neighborhoods including mixed housing types and values accommodating all residents and workers in the County;
- b. Integration of residential, retail, office and commercial development with public spaces and open spaces;
- c. A built environment that encourages and accommodates people living, shopping, visiting, and enjoying time in the UDA;
- d. Development densities that improve rates of walking, bicycling and transit use;
- e. Proximity to public infrastructure including utilities, services, parks and similar facilities;
- f. Bicycle and pedestrian-friendly street and road design;
- g. Interconnection of new streets with existing local streets and roads in a logical network:
- h. Design features that accommodate and prepare for an aging population within the County;
- i. Preservation of environmentally-sensitive areas;
- j. Opportunities to redevelop existing underutilized and previously developed land:
- k. Satisfaction of requirements for stormwater management through the use of low impact techniques such as bioretention areas, rain gardens, gravel wetlands, and pervious pavements;
- 1. Vehicular parking accommodated without dominating the streetscape or landscape;
- m. Reduced front and side yard building setbacks; and,
- n. Narrowed street widths and shorter turning radii at street intersections, in accordance with VDOT Secondary Street Acceptance Requirements (SSAR) standards.

Objective #2

Encourage a mixture of uses within the UDA in a pedestrian-oriented and pedestrian-friendly manner.

Strategies:

Develop a small area plan for the UDA that focuses on design, arrangement, and infrastructure while maximizing flexibility of uses.

Develop a mixed use zoning classification which incorporates flexible land use guidelines, allowing residential densities of 4 dwelling units per acre or greater and commercial floor area ratios up to 0.4 per acre, with specific performance standards in the areas of:

- a. Access management
- b. Shared parking
- c. Landscaping
- d. Architecture and Urban Design
- e. Pedestrian and bicycle access
- f. Low impact stormwater management

Ensure the UDA promotes pedestrian activity by:

- a. Making automobile related uses compatible with pedestrian activity
- b. Creating on-street parking
- c. Placing structures such that parking areas are located to the rear of structures
- d. Providing accommodations so that the area between buildings and the street be used for outdoor dining for cafes and restaurants and other, similar pedestrian and public oriented uses

Within all or along access ways of significance, allow any combination of residential, office, and retail structures and use within the same structure, provided the structure meets design and building code requirements.

Objective #3

Arrange land use designations so that the UDA witnesses distinct and discernable boundaries and creates a sense of place.

Strategies:

Use the existing transportation network and landforms as the basis for developing the UDA boundary.

Promote infill development, including higher density development, within the UDA.

Encourage the reuse of existing structures where appropriate.

Objective #4

Manage transportation impacts from development in the UDA by controlling the number and location of entrances onto primary roadways and incorporating multi-modal transportation elements in the planning of new development in the UDA.

Strategies:

Work with VDOT and potential developers in the UDA to develop an access management plan and policies for the business portion of US 29 through the UDA to ensure the proper spacing of entrances, traffic signals and median openings.

Encourage shared access and entries to reduce the number of entries onto primary roadways and improve safety in the area.

Encourage the development of a connected network of local streets to distribute trips and separate local from through traffic in the area.

Promote interconnectivity and vehicular and pedestrian circulation between adjoining properties.

Support access to other transportation networks outside of the UDA.

Locate entrances a safe distance from traffic signals and encourage the multiple use of traffic signals by adjoining properties and businesses.

Properly evaluate rezoning and site plan proposals to analyze and mitigate the impacts of transportation in the area.

Review subdivision plats to ensure that potential businesses can have sufficient separation and meet sight distance requirements when fronting on highways.

Encourage the provision of facilities that allow multi-modal options for travelers, such as bike lanes, sidewalks and trails and transit stops.

Require, when feasible, traffic impact analyses from developers proposing new development in the UDA.

Periodically review these strategies in light of new development and changing traffic conditions to ensure they are effective.